Chapter NR 11

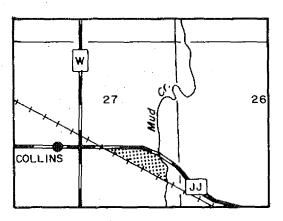
CLOSED AREAS

ND 11.01	Wet-de-later dame (= 101)	ND 11.05	Mirmatana bind alamad aman
	Waterfowl closed area (p. 161) Waterfowl closed area: distur-	NR 11.05	Migratory bird closed area; trapping permitted (p. 185)
1414 11.011	bance prohibited (p. 162)	NR 11.06	Lake closed area; trapping per-
NR 11 02	Waterfowl closed areas except	1416 11.00	mitted (p. 186)
1114 11100	gun deer and special goose	NR 11.07	Waterlowl retrieving zone (p.
	hunting (p. 162)		187)
NR 11.03	Waterlowl closed area (p. 167)	NR 11.08	Sharp-tailed grouse closed area
NR 11.031	Waterfowl closed area; trapping		(p. 188)
	permitted (p. 168)	NR 11.09	Beaver/otter closed area (p.
NR 11.04	Waterfowl closed areas; gun		189)
3773 44 614	deer hunting permitted (p. 181)	NR 11.10	Fisher/marten closed area (p.
NR 11.041	Waterlowl closed area; trapping	3770 44 44	191)
	and gun deer hunting permitted	NR 11.11	Deer closed area; trapping per-
ND 11 040	(p. 184)	NR 11.12	mitted (p. 194) State trail closed areas (p. 194)
1910 11.042	Waterfowl closed area; trapping and deer hunting permitted (p.	NR 11.12	Public lands closed areas (p. 194)
	185)	NR 11.14	Pheasant closed area (p. 196)
	100)	1410 11.14	I iteasons closed area (p. 150)

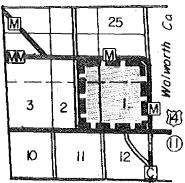
Note: Chapter NR 11 as it existed on October 31, 1982 was repealed and a new chapter NR 11 was created effective November 1, 1982.

NR 11.01 Waterfowl closed area. A closed season is established in the following areas as posted with department signs. No person may hunt or trap any species of wild animal thereon during the open seasons on waterfowl established in s. NR 10.01. Legally killed or crippled game may be retrieved by dog or hand.

(1) Manitowoc county. (a) Collins marsh. Township 19 north, range 21 east, town of Rockland.



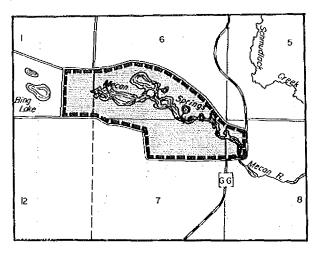
(2) ROCK COUNTY. (a) Rock county goose area. Township 2 north, range 14 east, town of Bradford and township 3 north, range 14 east, town of Johnstown.



History: Cr. Register, October, 1982, No. 322, eff. 11-1-82; am. (2) (a), Register, September, 1983, No. 333, eff. 10-1-83; r. (3), Register, September, 1984, No. 346, eff. 10-1-84; renum. (1) to be NR 11.02 (1), Register, August, 1986, No. 368, eff. 9-1-86; cr. (1), Register, July, 1989, No. 403, eff. 8-1-89.

NR 11.011 Waterfowl closed area: disturbance prohibited. A closed season is established in the following areas posted with department signs. No person may hunt or trap any species of wild animal or disturb waterfowl thereon from October 1 through December 31. Legally killed or crippled game may be retrieved by dog or hand.

(1) WAUSHARA COUNTY. (a) Mecan Springs. Township 18 north, range 9 east, towns of Richford and Coloma.



History; Cr. Register, September, 1984, No. 345, eff. 10-1-84.

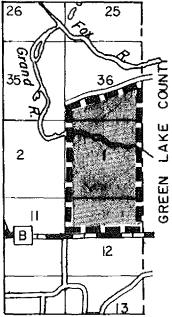
DEPARTMENT OF NATURAL RESOURCES

NR 11

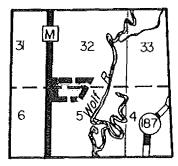
NR 11.02 Waterfowl closed area except gun deer and special goose hunting. A closed season is established in the following areas as posted with department signs. No person may hunt or trap any species of wild animal thereon, except Canada geese on areas and during periods established in s. NR 10.23, and deer during periods established in s. NR 10.01 (3) (e), during the open seasons on waterfowl established in s. NR 10.01 (1). Legally killed or crippled game may be retrieved from such areas by dog or hand.

i i i
i i i

(7) Marquette county. (a) $Grand\ River$. Township 15 north, range 10 east, town of Montello.



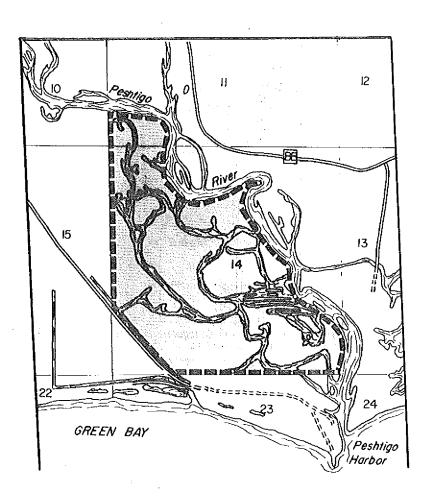
(8) OUTAGAMIE COUNTY. (a) Outagamie wildlife area. Township 23 north, range 16 east, town of Bovina.




History: Cr. Register, October, 1982, No. 322, eff. 11-1-82; am. (intro.), Register, September, 1984, No. 345, eff. 10-1-84; renum. (1) to (7) to be (2) to (3) and r. and recr. (5), (1) renum. from NR 11.01 (1), Register, August, 1986, No. 368, eff. 9-1-86.

NR 11.03 Waterfowl closed area. A closed season is established in the following areas posted with department signs. No person may hunt or trap any species of wild animal thereon during the open season on waterfowl established in s. NR 10.01 (1) (b) and (g). Legally killed or crippled game may be retrieved from such areas by dog or hand.

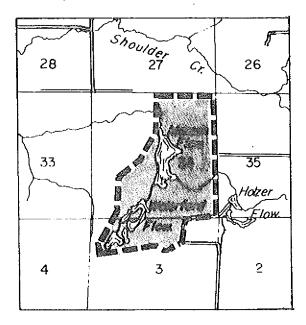
(1) Marinette county. (a) $Peshtigo\ Harbor$. Township 29 north, range 23 east, town of Peshtigo.



(2) St. Croix county. (a) $\mathit{Twin\ lakes}$. Township 29 north, range 18 west, town of Warren.



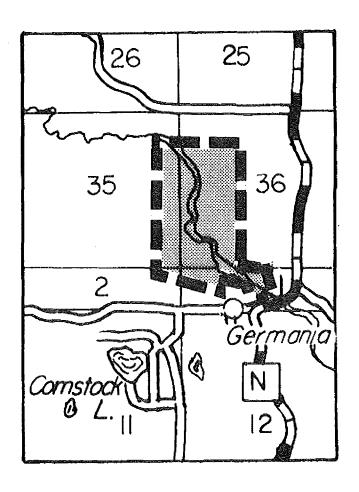
(3) TAYLOR COUNTY. (a) Pershing. Township 33 north, range 4 west, town of McKinley.



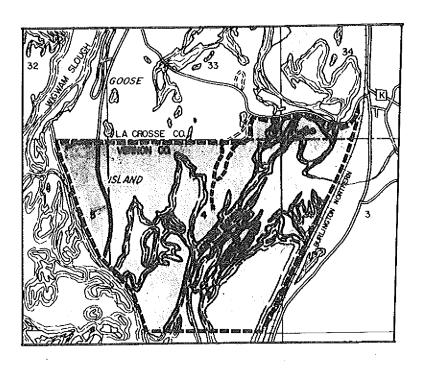
History: Cr. Register, October, 1982, No. 322, eff. 11-1-82; am. (intro.), renum. (1) and (2) to be (2) and (3), (1) renum. from NR 10.031 (8), Register, July, 1989, No. 403, eff. 8-1-89.

NR 11.031 Waterfowl closed area; trapping permitted. A closed season is established in the following areas posted with department signs. No person may hunt any species of wild animal thereon during the open season on waterfowl established in s. NR 10.01 (1) (b) and (g). Legally killed or crippled game may be retrieved from such areas by dog or hand.

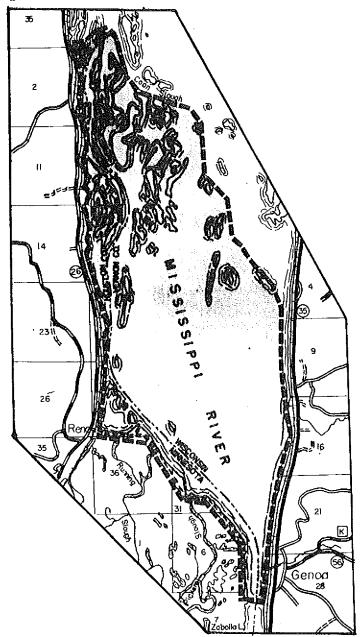
• 1 (9) Marquette county. (a) $\it Germania$. Township 17 north, range 10 east, town of Crystal Lake.



(10) VERNON COUNTY. (a) Goose island (Pool 8). Township 14 north, range 7 west, town of Bergen.

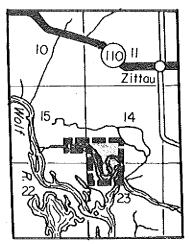


(b) Wisconsin island (Pool 8). Township 13 north, range 7 west, towns of Bergen and Genoa; and township 14 north, range 7 west, town of Bergen.



Register, July, 1989, No. 403

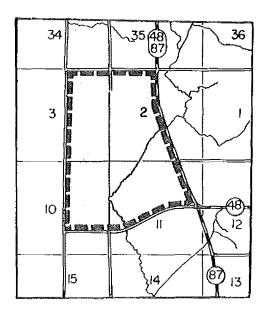
(11) WINNEBAGO COUNTY. (a) Wolf River. Township 20 north, range 14 east, town of Wolf River.



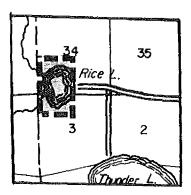
History: Cr. Register, October, 1982, No. 322, eff. 11-1-82; renum. (6) to be 11.041(1), Register, September, 1985, No. 357, eff. 10-1-85; am. (intro.), renum. (8) to be NR 11.03 (1), Register, July, 1989, No. 403, eff. 8-1-89.

NR 11.04 Waterfowl closed area; gun deer hunting permitted. A closed season is established in the following areas posted with department signs. No person may hunt or trap any species of wild animal thereon, except deer during periods established in s. NR 10.01 (3) (e), during the open season on waterfowl established in s. NR 10.01 (1) (b) and (g). Legally killed or crippled game may be retrieved from such areas by dog or hand.

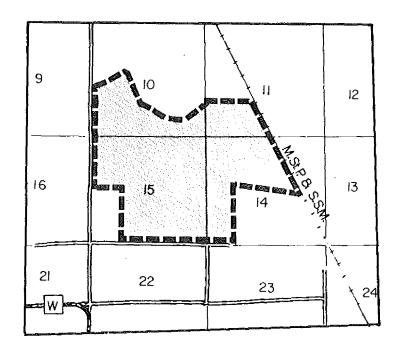
(1) Burnett county. (a) Fish Lake wildlife area. Township 37 north, range 19 west, town of Anderson.



(3) Oneida county. (a) $\it Rice\ Lake.$ Township 38 north, range 10 east, and township 39 north, range 10 east, town of Three Lakes.



(4) Shawano county, (a) $\it Navarino$. Township 25 north, range 16 east, town of Navarino.

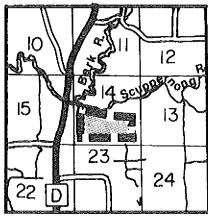


Register, July, 1989, No. 403

History: Cr. Register, October, 1982, No. 322, eff. 11-1-82; r. and recr. Register, March 1984, No. 339, eff. 4-1-84; r. (2), Register, September, 1984, No. 345, eff. 10-1-84; r. and recr. (5), Register, September, 1985, No. 357, eff. 10-1-85; renum. (5) to be NR 15.022 (11), Register, July, 1988, No. 391, eff. 8-1-88; am. (intro.), Register, July, 1989, No. 403, eff. 8-1-89.

NR 11.041 Waterfowl closed area; trapping and gun deer hunting permitted. A closed season is established in the following areas posted with department signs. No person may hunt any species of wild animal thereon, except deer during periods established in s. NR 10.01 (3) (e), during the open season on waterfowl established in s. NR 10.01 (1) (b) and (g). Legally killed or crippled game may be retrieved from such areas by dog or hand.

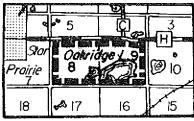
(1) JEFFERSON COUNTY, (a) Prince's Point. Township 5 north, range 15 east, town of Cold Spring.




History: Cr. Register, October, 1982, No. 322, eff. 11-1-82; renum. (1) to be (2), (1) renum. from 11.031 (6), Register, September, 1985, No. 357, eff. 10-1-85; renum. (2) to be NR 11.042 (1), Register, October, 1986, No. 370, eff. 11-1-86; am. (intro.), Register, July, 1989, No. 403, eff. 8-1-89.

NR 11.042 Waterfowl closed area; trapping and deer hunting permitted. A closed season is established in the following areas posted with department signs. Trapping of furbearing mammals is permitted during established seasons. No person may hunt any species of wild animal, except deer during periods established in s. NR 10.01 (3) (e) and (em), during the open season on waterfowl established in s. NR 10.01 (1) (b) and (g). Legally killed or crippled game may be retrieved by dog or hand.

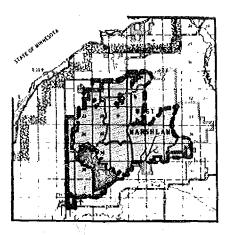
(1) St. Croix county. (a) Oakridge Lake. Township 31 north, range 17 west, town of Stanton.



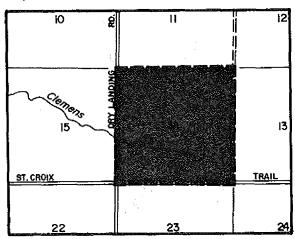
History: Cr. (intro.), (1) renum, from NR 11.041 (2), Register, October, 1986, No. 370, eff. 11-1-86; am. (intro.), Register, July, 1989, No. 403, eff. 8-1-89.



(2) Burnett county. (a) $Crex\ Meadows$. Township 39 north, range 18-19 west, town of West Marshland.



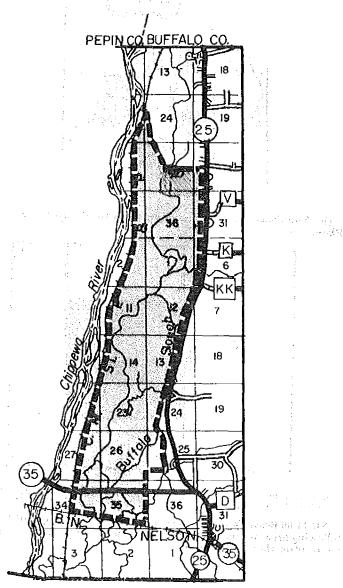
(b) Namekagon barrons. Township 42 north, Range 14 west, town of Blaine (east).



History: Cr. Register, October, 1982, No. 322, eff. 11-1-82; cr. (1) (b), Register, July, 1987, No. 379, eff. 8-1-87; renum. (1) to be (2), cr. (1), Register, July, 1988, No. 391, eff. 8-1-88.

NR 11.09 Beaver/otter closed area. A closed season is established in the following areas posted with department signs. No person may trap beaver or otter thereon at any time.

(1) BUFFALO COUNTY. (a) Tiffany wildlife area. Township 23 north, range 13 west, town of Nelson; township 23 north, range 14 west, town of Nelson; township 24 north, range 13 west, town of Maxville; and township 24 north, range 14 west, town of Maxville.



Register, July, 1989, No. 403