Chapter NR 15

GAME REFUGES

NR 15.01 Year round game refuge (p. 197) NR 15.02 No entry game refuge (Oct. 1 -Nov. 30) (p. 212)

NR 15.021 No entry game refuge (Nov. 15 - Dec. 31 (p. 215)

NR 15.022 No entry game refuge except gun deer (p. 216)

NR 15.023 No entry game refuge (Oct. 1 - Nov. 15) (p. 225)

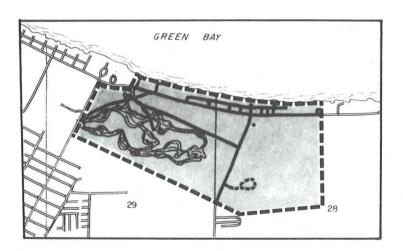
NR 15.03 No entry wildlife refuge, rookeries and special areas (p. 230)

NR 15.04 Seasonal game refuge (p. 235) NR 15.10 Horicon Marsh wildlife refuge (p. 236)

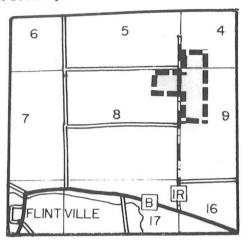
NR 15.11 Horicon Marsh fur farm (p. 237) NR 15.12 University arboretum (p. 238) NR 15.13 University bay (p. 238)

NR 15.01 Year round game refuge. A game refuge is created in the following areas as posted with department signs and no person may hunt or trap upon such areas or have in possession or under control any gun or rifle unless the same are unloaded and enclosed within a carrying case, or any bow unless it is unstrung or enclosed within a carrying case.

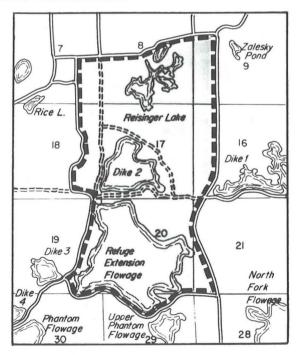
(1) Brown county. (a) Bay Beach. Township 24 north, range 21 east, city of Green Bay.



(b) Suamico. Township 25 north, range 20 east, town of Suamico.



(2) Burnett county. (a) $Crex\ Meadows$. Township 39 north, range 18 west, town of West Marshland.



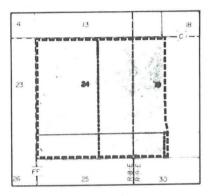
VR 15

History: 1-2-56; (see note); r. and recr. Register, October 1982, No. 322, eff. 11-1-82; cr. (2), Register, September, 1985, No. 357, eff. 10-1-85; renum. (1) and (2) to be (3) and (4), cr. (1), Register, August, 1986, No. 368, eff. 9-1-86; cr. (2), Register, July, 1989, No. 403, eff. 8-1-89.

Note: For a complete history of NR 15.02 prior October, 1982 see the history to NR 15.02 as it appeared as released in the August, 1981 Register.

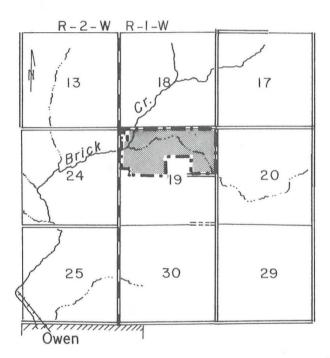
NR 15.021 No entry game refuge (Nov. 15 - Dec. 31). A game refuge is established in the following areas when posted with department signs and no person may hunt waterfowl at any time or enter such areas from November 15 through December 31.

(1) WAUSHARA COUNTY. (a) Greenwood. Township 19 north, range 8 east, town of Hancock.

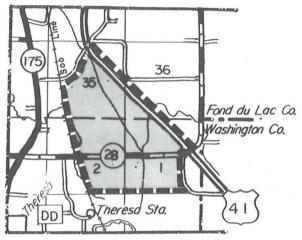


NR 15.022 No entry game refuge except gun deer. A game refuge is established in the following areas when posted with department signs and no person may hunt waterfowl at any time, or enter such areas for any reason from October 1 through November 30 except to hunt deer during the open season for hunting deer established in s. NR 10.01 (3) (e), trapping by permit in the area described in sub. (5), and except for the retrieval of legally killed or crippled game in posted retrieval zones.

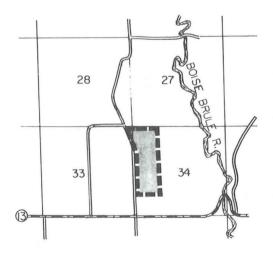
(1) Clark county. (a) Sportsman's lake. Township 29 north, range 1 west, town of Hoard.



(2) Dodge county. (a) *Theresa Marsh*. Township 12 north, range 17 east, town of Theresa, and township 13 north, range 17 east, town of Lomira.



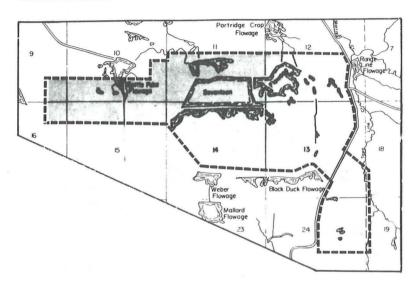
(3) Douglas county. (a) $\it Brule\ river.$ Township 49 north, range 10 west, town of Cloverland.



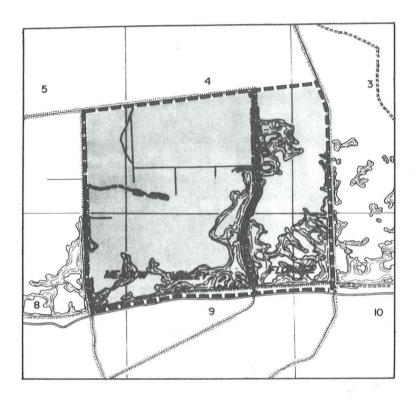
WISCONSIN ADMINISTRATIVE CODE

218 NP 15

(4) Jackson county. (a) $\it Dike~17$. Township 21 north, range 2 west, town of Millston.



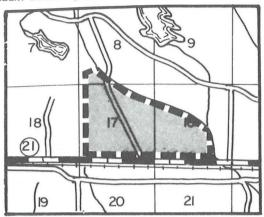
(5) Juneau county. (a) $\it Meadow\ Valley.$ Township 20 north, range 2 east, town of Kingston.



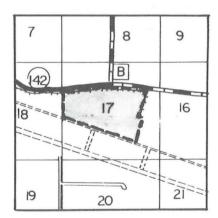
WISCONSIN ADMINISTRATIVE CODE

220 NR 15

(b) Necedah. Township 18 north, range 3 east, town of Necedah.



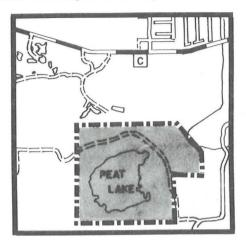
(6) Kenosha county. (a) Bong. Township 2 north, range 20 east, town of Brighton.



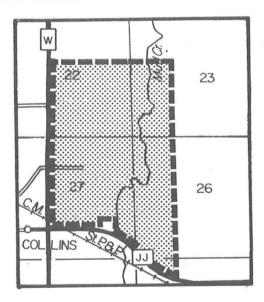
DEPARTMENT OF NATURAL RESOURCES

NR 15

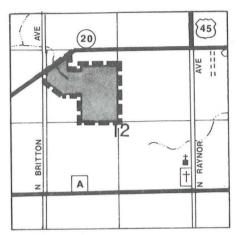
(b) Peat Lake. Township 1 north, range 20 east, town of Salem.



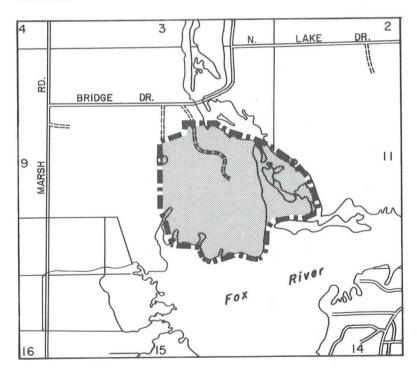
(7) Manitowoc county. (a) $Collins\ Marsh.$ Township 19 north, range 21 east, town of Rockland.



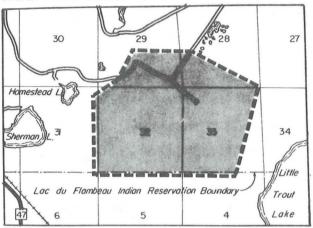
(8) RACINE COUNTY. (a) Dover. Township 3 north, range 20 east, town of Dover.



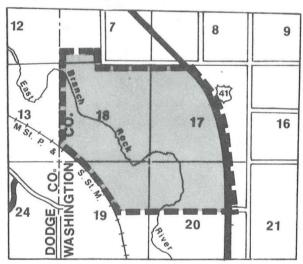
(b) $Tichigan\ wildlife\ area.$ Township 4 north, range 19 east, town of Waterford.



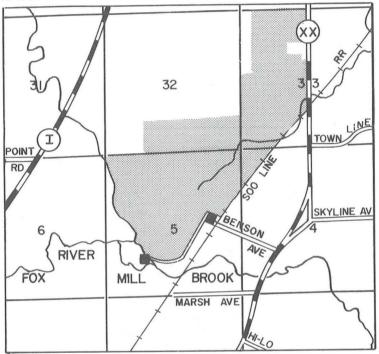
(9) VILAS COUNTY. (a) Powell Marsh. Township 42 north, range 5 east, town of Manitowish Waters.



(10) WASHINGTON COUNTY. (a) Theresa Marsh. Township 12 north, range 18 east, town of Wayne.



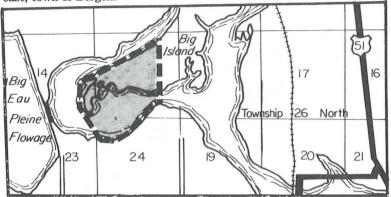
(11) WAUKESHA COUNTY. (a) Vernon wildlife area. Township 5 north, range 19 east, town of Vernon and township 6 north, range 19 east, town of Waukesha.



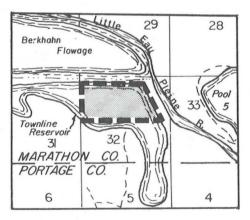
History: Cr. (intro. par.), (1) renum. from NR 15.02 (49), Register, September, 1979, No. 285, eff. 10-1-79; r. and recr. Register, October, 1982, No. 322, eff. 11-1-82; am. (intro.), Register, August, 1984, No. 344, eff. 9-1-84; r. (8) and (11), Register, September, 1984, No. 345, eff. 10-1-84; cr. (7) (b), Register, September, 1985, No. 357, eff. 10-1-85; renum. (1) to (7) to be (2) to (8), cr. (1), Register, August, 1986, No. 368, eff. 9-1-86; (11) renum. from NR 11.04 (5), Register, July, 1988, No. 391, eff. 8-1-88; r. and recr. (7) (a), Register, July, 1989, No. 403, eff. 8-1-89.

NR 15.023 No entry game refuge (Oct. 1 - Nov. 15). A game refuge is established in the following areas when posted with department signs. No person may hunt waterfowl at any time, or enter such areas for any reason from October 1 through November 15 except for the retrieval of legally killed or crippled game in posted retrieval zones.

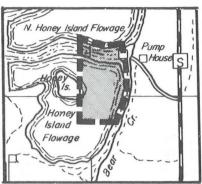
(1) MARATHON COUNTY. (a) Beans Eddy. Township 26 north, range 6 east, town of Bergen.



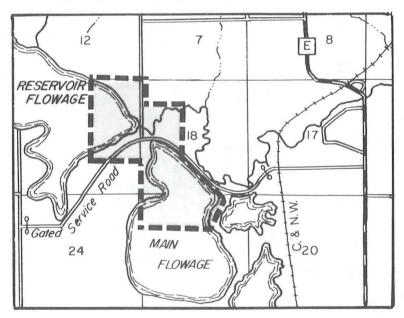
(b) Townline reservoir. Township 26 north, range 6 east, town of Bergen.



(c) $Honey\ Island\ Flowage$. Township 26 north, range 5 east, town of Green Valley.



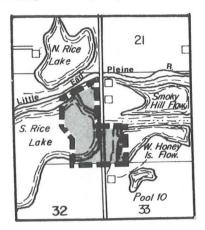
(d) McMillan Marsh. Township 26 north, range 2 east, town of Spencer and township 26 north, range 3 east, town of McMillan.



DEPARTMENT OF NATURAL RESOURCES

227

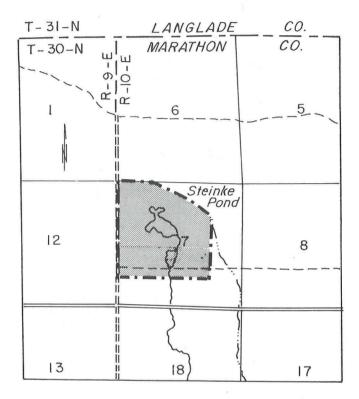
(e) Mead. Township 26 north, range 5 east, town of Green Valley.



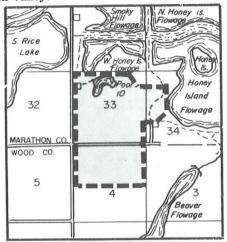
WISCONSIN ADMINISTRATIVE CODE

NR 15

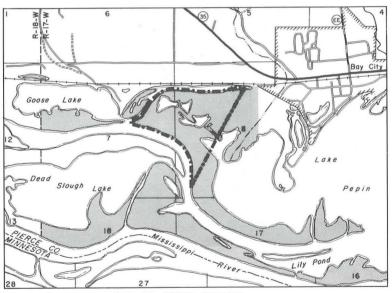
(f) Steinke pond. Township 30 north, range 10 east, town of Harrison.



(2) MARATHON AND WOOD COUNTIES. (a) *Mead*. Township 25 north, range 5 east, town of Milladore and township 26 north, range 5 east, town of Green Valley.

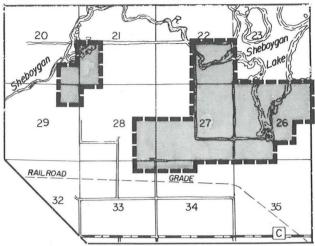


(3) PIERCE COUNTY. (a) $Mike\ Young$. Township 24 north, range 17 west, town of Isabelle.



PROPOSED REFUGE BOUNDARY
STATE - OWNED

(4) Sheboygan County. (a) Sheboygan Marsh. Township 16 north, range 20 east, towns of Greenbush and Russell.



History: Cr. Register, September, 1984, No. 345, eff. 10-1-84; renum. (3) to be (4), cr. (3), Register, October, 1985, No. 358, eff. 3-1-86; cr. (1) (f), Register, August, 1986, No. 368, eff. 9-1-86.

NR 15.03 No entry wildlife refuge, rookeries and special areas. A wildlife refuge is established in the following areas when posted with department signs and no person may enter upon such area for any reason from April 1 through September 15.

(1) Brown county. (a) Lower Green Bay.



Register, January, 1989, No. 397