Chapter NR 11

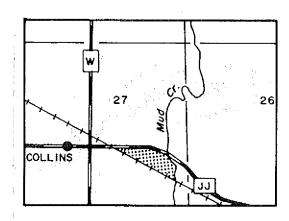
CLOSED AREAS

	Waterfowl closed area (p. 161)	NR 11.05	Migratory bird closed area;
NR 11.01	1 Waterfowl closed area: distur- bance prohibited (p. 162)	NR 11.06	trapping permitted (p. 185) Lake closed area; trapping per-
NR 11.02			mitted (p. 186)
	gun deer and special goose hunting (p. 162)	NR 11.07	Waterfowl retrieving zone (p. 187)
	Waterfowl closed area (p. 167)	NR 11.08	Sharp-tailed grouse closed area
NR 11.03	1 Waterfowl closed area; trapping		(p. 188)
	permitted (p. 168)	NR 11.09	
NR 11.04	Waterfowl closed areas; gun		189)
3773 44.04	deer hunting permitted (p. 181)	NR 11.10	
NK 11.04	1 Waterfowl closed area; trapping		191)
	and gun deer hunting permitted (p. 184)	NR 11.11	Deer closed area; trapping per- mitted (p. 194)
NR 11.04	2 Waterfowl closed area; trapping	NR 11.12	State trail closed areas (p. 194)
	and deer hunting permitted (p.	NR 11.13	Public lands closed areas (p.
	185)		195)

Note: Chapter NR 11 as it existed on October 31, 1982 was repealed and a new chapter NR 11 was created effective November 1, 1982.

NR 11.01 Waterfowl closed area. A closed season is established in the following areas as posted with department signs. No person may hunt or trap any species of wild animal thereon during the open seasons on waterfowl established in s. NR 10.01. Legally killed or crippled game may be retrieved by dog or hand.

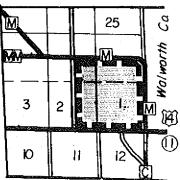
(1) Manitowoc county. (a) Collins marsh. Township 19 north, range 21 east, town of Rockland.



WISCONSIN ADMINISTRATIVE CODE

NR 11

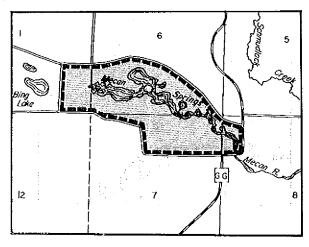
(2) ROCK COUNTY. (a) Rock county goose area. Township 2 north, range 14 east, town of Bradford and township 3 north, range 14 east, town of Johnstown.



History: Cr. Register, October, 1982, No. 322, eff. 11-1-82; am. (2) (a), Register, September, 1983, No. 333, eff. 10-1-83; r. (3), Register, September, 1984, No. 345, eff. 10-1-84; renum. (1) to be NR 11.02 (1), Register, August, 1986, No. 368, eff. 9-1-86; cr. (1), Register, July, 1989, No. 403, eff. 8-1-89.

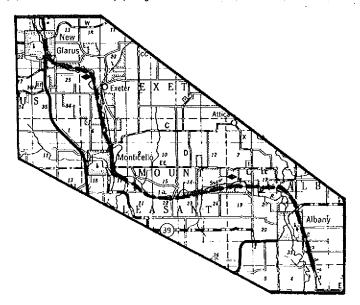
NR 11.011 Waterfowl closed area: disturbance prohibited. A closed season is established in the following areas posted with department signs. No person may hunt or trap any species of wild animal or disturb waterfowl thereon from October 1 through December 31. Legally killed or crippled game may be retrieved by dog or hand.

(1) WAUSHARA COUNTY. (a) Mecan Springs. Township 18 north, range 9 east, towns of Richford and Coloma.



History: Cr. Register, September, 1984, No. 345, eff. 10-1-84.

(1) GREEN COUNTY. (a) Sugar River state trail.



History: Cr. Register, October, 1982, No. 322, eff. 11-1-82; am. Register, March, 1984, No. 339, eff. 4-1-84.

NR 11.13 Public lands closed area. The department may establish closed season areas by posting signs within the exterior limits of public hunting grounds, state wildlife areas and other state-owned or leased lands administered for wildlife management purposes. No person may hunt or trap any species of wild animals except as authorized by posted department signs posted on the lands.

History: Cr. Register, October, 1982, No. 322, eff. 11-1-82; r. and recr. Register, May, 1993, No. 449, eff. 6-1-93.

NR 11.14 Pheasant closed area. History; Cr. Register, October, 1988, No. 394, eff. 11-1-88; r. Register, February, 1993, No. 446, eff. 3-1-93.



The transfer of the transfer of the first of