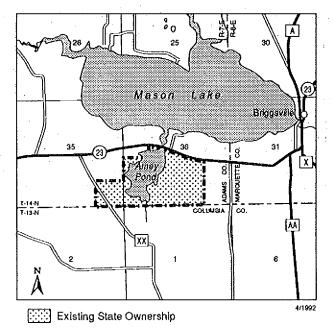
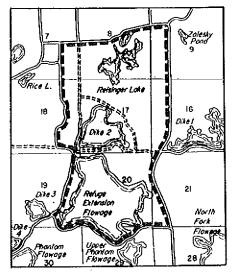
History: 1-2-56; emerg. r. (53) (d) (e), (f) and (h) and (56), eff. 9-24-75; r. (48) (b) (c), (69) (b) (c) (d) and (f), cr. (49) (a), (b) and (c), Register, October, 1975, No. 238, eff. 11-1-75; r. (53) (d), (e), (f), and (h) and (56), Register, June, 1976, No. 246, eff. 7-1-76; cr. (7) (b), Register, April, 1978, No. 268, eff. 5-1-78; r. (28) (a) to (d), (48) (a) and (51) (e), Register, September, 1978, No. 273, eff. 10-1-78; r. and recr. (69), Register, December, 1978, No. 276, eff. 1-1-79; r. (59) (f), Register, March, 1979, No. 279, eff. 4-1-79; renum. (7) (b) to be NR 15.02 (80), Register, September, 1976, September, 1976, No. 212, eff. 5-1-80; r. and recr. Register, October, 1982, No. 322, eff. 11-1-82; r. (5) (b) and (c), (9), (15) and (18), cr. (7) (d), Register, September, 1984, No. 345, eff. 10-1-84; r. (14), Register, July, 1987, No. 379, eff. 8-1-87; r. (10), Register, September, 1990, No. 417, eff. 10-190; r. (20) (a), Register, March, 1991, No. 423, eff. 4-1-91; renum. (17) to be (18), cr. (17), Register, Morch, 1991, No. 430, eff. 3-1-92.

Note: For a complete history of NR 15.01 prior to October, 1975 see the history note to NR 15.01 as it appeared as released in the August, 1973 Register.

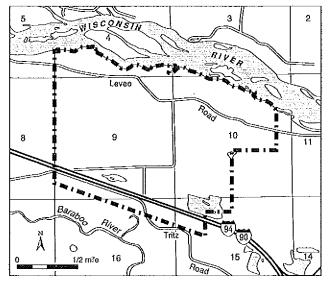
NR 15.02 No entry wildlife refuge (Sept. 1 - Dec. 31). A wildlife refuge is established in the following areas when posted with department signs and no person may hunt waterfowl at any time within such areas. No person may enter such areas except for the retrieval of legally killed or crippled game in posted retrieval zones from September 1 through December 31 unless such areas are posted as open with department signs. (1) ADAMS COUNTY. (a) Amey pond. Township 14 north, range 7 east, town of New Haven.



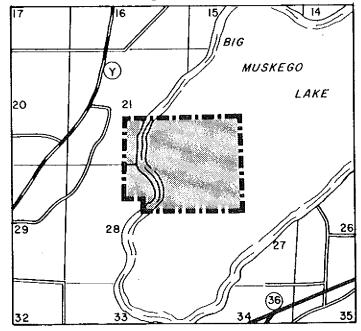
(2) BURNETT COUNTY. (a) Crex Meadows. Township 39 north, range 18 west, town of West Marshland.



(3) COLUMBIA COUNTY. (a) *Pine Island*. Township 12 north, range 8 east, town of Caledonia.



(4) WAUKESHA COUNTY. (a) Big Muskego Lake. Township 5 north, range 20 east, town of Muskego.

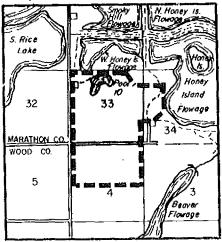


()

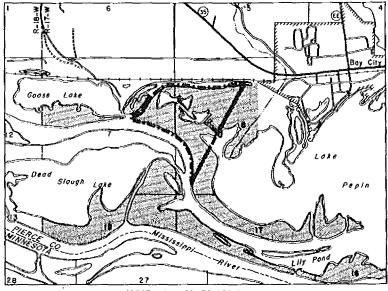
Register, August, 1994, No. 464

. . • • · · • •

(7) MARATHON AND WOOD COUNTIES. (a) Mead. Township 25 north, range 5 east, town of Milladore and township 26 north, range 5 east, town of Green Valley.



(8) PIERCE COUNTY. (a) Mike Young. Township 24 north, range 17 west, town of Isabelle.

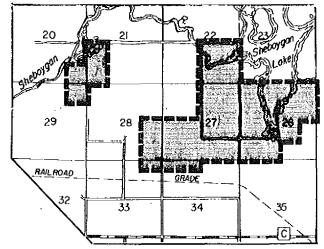


PROPOSED REFUGE BOUNDARY

( )

## 216-4 WISCONSIN ADMINISTRATIVE CODE

(9) SHEBOYGAN COUNTY. (a) Sheboygan Marsh. Township 16 north, range 20 east, towns of Greenbush and Russell.

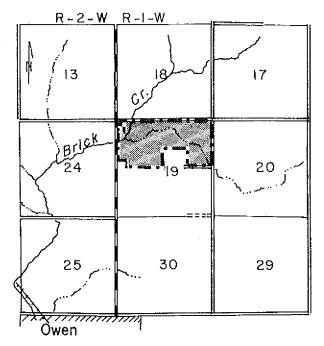


History: 1-2-56; (see note); r. and recr. Register, October 1982, No. 322, eff. 11-1-82; cr. (2), Register, September, 1985, No. 357, eff. 10-1-85; renum. (1) and (2) to be (3) and (4), cr. (1), Register, August, 1986, No. 368, eff. 9-1-86; cr. (2), Register, July, 1989, No. 403, eff. 8-1-89; am. (intro.), (5) renum, from NR 15.021 (1), Register, August, 1990, No. 416, eff. 9-I-90; (6) to (9) renum, from NR 15.022 (1) to (4), Register, October, 1990, No. 416, eff. 9-I-90; emerg. am. (1), eff. 9-1-92; am. (1), Register, February, 1993, No. 446, eff. 3-1-93; am. (intro.), r. and recr. (3), Register, August, 1994, No. 464, eff. 9-1-94.

Note: For a complete history of NR 15.02 prior October, 1982 see the history to NR 15.02 as it appeared as released in the August, 1981 Register.

NR 15.022 No entry wildlife refuge except gun deer (Sept. 1 - Dec. 31). A wildlife refuge is established in the following areas when posted with department signs and no person may hunt waterfowl at any time within such areas. No person may enter such areas for any reason from September 1 through December 31 unless such areas are posted as open with department signs except to hunt deer during the open season for hunting deer established in ss. NR 10.01 (3) (e) and 10.117, trapping by permit in the area described in sub. (5), and except for the retrieval of legally killed or crippled game in posted retrieval zones.

(1) CLARK COUNTY. (a) Sportsman's lake. Township 29 north, range 1 west, town of Hoard.



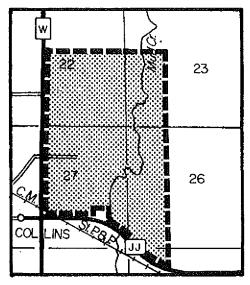
. .

.

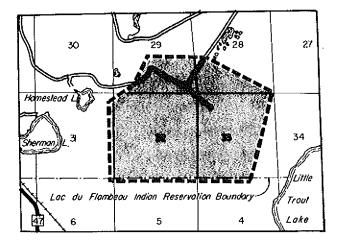
(7) MANITOWOC COUNTY. (a) Collins Marsh. Township 19 north, range 21 east, town of Rockland.

Ĺ

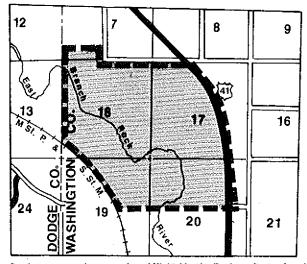
( )



(9) VILAS COUNTY. (a) Powell Marsh. Township 42 north, range 5 east, town of Manitowish Waters.



(10) WASHINGTON COUNTY. (a) Theresa Marsh. Township 12 north, range 18 east, town of Wayne.



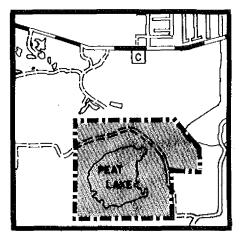
History: Cr. (intro. par.), (1) renum. from NR 15.02 (49), Register, September, 1979, No. 285, eff. 10-1-79; r. and recr. Register, October, 1982, No. 322, eff. 11-1-82; am. (intro.), Register, August, 1984, No. 344, eff. 9-1-84; r. (8) and (11), Register, September, 1984, No. 345, eff. 10-1-84; cr. (7) (b), Register, September, 1985, No. 357, eff. 10-1-85; renum. (1) to (7) to be (2) to (8), cr. (1), Register, August, 1986, No. 368, eff. 9-1-86; (11) renum. from NR 11.04 (5), Register, July, 1988, No. 391, eff. 8-1-88; r. and recr. (7) (a), Register, July, 1989, No. 403, eff. 8-1-89; renum. (6) (b), (8) and (11) to be NR 15.024 (1) to (3), Register, October, 1989, No. 406, eff. 11-1-89; am. (intro.), Register, August, 1990, No. 416, eff. 9-1-90; am. (intro.), Register, August, 1994, No. 416, eff. 9-1-90; am. (intro.), Register, August, 1994, No. 416, eff. 9-1-90; am. (intro.), Register, August, 1994, No. 416, eff. 9-1-90; am. (intro.), Register, August, 1994, No. 416, eff. 9-1-80; are (intro.), Register, August, 1990, No. 416, eff. 9-1-90; am. (intro.), Register, August, 1994, No. 416, eff. 9-1-80; are (intro.), Register, August, 1994, No. 416, eff. 9-1-90; are (intro.), Register, August, 1994, No. 416, eff. 9-1-90; are (intro.), Register, August, 1994, No. 416, eff. 9-1-90; are (intro.), Register, August, 1994, No. 416, eff. 9-1-90; are (intro.), Register, August, 1994, No. 416, eff. 9-1-90; are (intro.), Register, August, 1994, No. 416, eff. 9-1-90; are (intro.), Register, August, 1994, No. 416, eff. 9-1-90; are (intro.), Register, August, 1994, No. 416, eff. 9-1-90; are (intro.), Register, August, 1994, No. 416, eff. 9-1-90; are (intro.), Register, August, 1994, No. 416, eff. 9-1-90; are (intro.), Register, August, 1994, No. 416, eff. 9-1-90; are (intro.), Register, August, 1994, No. 416, eff. 9-1-90; are (intro.), Register, August, 1994, No. 416, eff. 9-1-90; are (intro.), Register, August, 1994, No. 416, eff. 9-1-90; are (intro.), Register, August, 1994, No. 416, eff. 9-1-90; are (intro.), Register, Augus

222

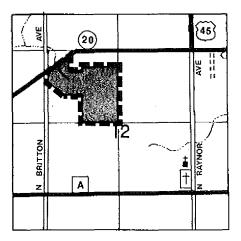
NR 15


NR 15.024 No entry wildlife refuge (Sept. 1 - Dec. 31); gun deer hunting permitted. A wildlife refuge is established in the following areas when posted with department signs and no person may hunt waterfowl at any time within such areas. No person may enter such areas for any reason from September 1 through December 31, except to hunt deer during the open season for hunting deer established in ss. NR 10.01 (3) (e) and 10.117.

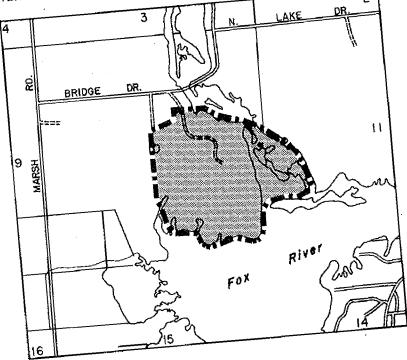
(1) PEAT LAKE. Township 1 north, range 20 east, town of Salem.



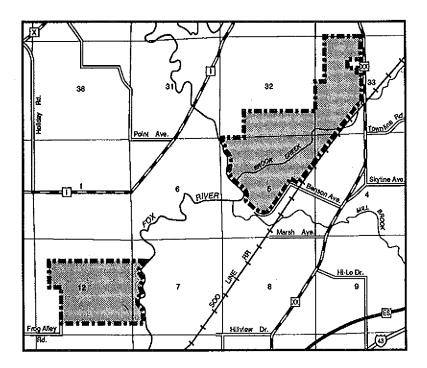
(2) RACINE COUNTY. (a) Dover. Township 3 north, range 20 east, town of Dover.







(3) WAUKESHA COUNTY. (a) Vernon wildlife area. Township 5 north, range 19 east, town of Vernon and township 6 north, range 19 east, town of Waukesha.



History: (1) to (3) renum. from NR 15.022 (6) (b), (8) and (11), cr. (intro.), Register, October, 1989, No. 406, eff. 11-1-89; am. (intro.), Register, October, 1990, No. 418, eff. 11-1-90; am. (3) map, Register, April, 1992, No. 436, eff. 5-1-92; am. (intro.), Register, August, 1994, No. 464, eff. 9-1-94.

()

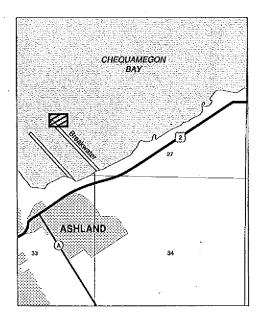
225

Register, August, 1994, No. 464

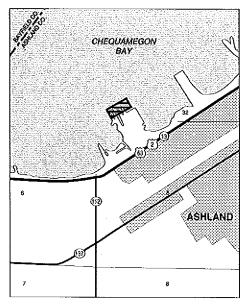
226 WISCONSIN ADMINISTRATIVE CODE

NR 15.03 No entry wildlife refuge, rookeries and special areas. A wildlife refuge is established in the following areas when posted with department signs and no person may enter upon such area for any reason from April 1 through September 15.

(1) (a) Ashland Tern Island. Township 48 north, range 4 west, city of Ashland.



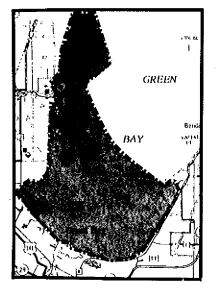
(b) NSP Tern Island. Township 48 north, range 4 west, city of Ashland.



(2) BROWN COUNTY. (a) Lower Green Bay.

( i

( )

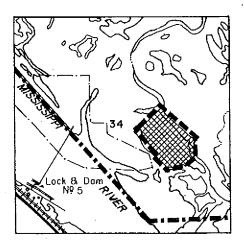


NR 15

Register, August, 1994, No. 464

228 WISCONSIN ADMINISTRATIVE CODE

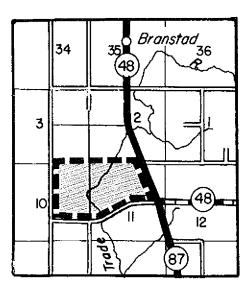
(3) BUFFALO COUNTY. (a) Whitman Dam. Township 20 north, range 12 west, town of Milton.



(4) BURNETT COUNTY. (a) Fish Lake. Township 37 north, range 19 west, town of Anderson.

( .

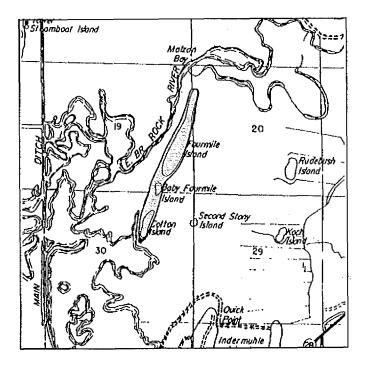
( )



229

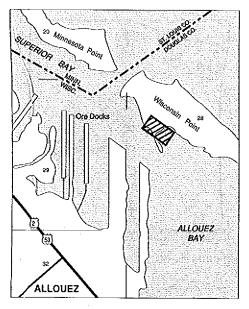
## 230 WISCONSIN ADMINISTRATIVE CODE

(5) DODGE COUNTY. (a) Horicon Marsh. Township 12 north, range 16 east, town of Williamstown.

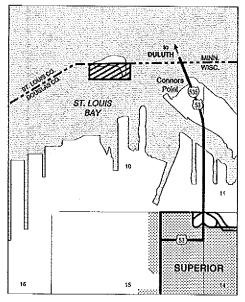


231 NR 15

(6) (a) Wisconsin point wildlife area. Township 49 north, range 13 west, city of Superior.



(b) Interstate Island wildlife area. Township 49 north, range 14 west, city of Superior.

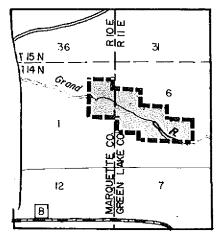


( )

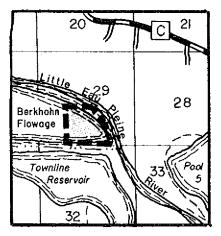
Register, August, 1994, No. 464

NR 15

(7) GREEN LAKE AND MARQUETTE COUNTIES. (a) Grand River. Township 14 north, range 10 east, town of Buffalo and township 14 north, range 11 east, town of Marquette.



(8) MARATHON COUNTY. (a) Mead. Township 26 north, range 6 east, town of Bergen.



History: Cr. Register, January, 1977, No. 253, eff. 2-1-77; r. and recr. Register, April, 1980, No. 292, eff. 5-1-80; r. and recr. Register, October, 1982, No. 322, eff. 11-1-82; renum. (1) to (6) to be (2) to (5), (7) and (8), cr. (1) and (6), Register, September, 1991, No. 429, eff. 10-1-91; r. and recr. (5), Register, August, 1994, No. 464, eff. 9-1-94.

Next page is numbered 235

232