57

DEPARTMENT OF NATURAL RESOURCES

NR 10.001

Chapter NR 10

GAME AND HUNTING

Note: Corrections made under s. 13.93 (2m) (b) 7., Stats., Register, June, 1999, No. 522.

NR 10.001 Definitions. (1) "Accompanied by", for the purposes of s. 29.304, Stats., means within sight and voice contact, without the aid of any mechanical or electronic amplifying device other than a hearing aid.

(1d) For the purpose of s. 29.184 (3) (a), (bg) and (br), Stats., "activity" includes but is not limited to the use of electronic communications, telemetry devices, checking bear baits, supplying or handling dogs to track or trail bear, possession of dog handling equipment, possession of baiting equipment, dragging roads, checking for bear tracks, transporting hounds, equipment and other persons engaged in locating bear.

(1h) "Adult bear", means a bear measuring 42 inches or greater measured in a straight line from the tip of the nose to the base of the tail.

(1p) "Aggregate daily bag limit" has the meaning given in 50 CFR 20.11 (c) (3).

Note: 50 CFR 20.11 (c) (3) defines "aggregate daily bag limit" as the maximum number of migratory game birds permitted to be taken by one person in any one day during the open season when such person hunts in more than one specified geographic area and/or for more than one species for which a combined daily bag limit is prescribed. The aggregate daily bag limit is equal to, but shall not exceed, the largest and bag limit prescribed for any one species or for any one specified geographic area in which taking occurs.

(1r) "Animal part or animal byproduct", for the purposes of s. 29.336 (3) (d) and (4) (d), Stats., means honey, bones, fish, meat, solid animal fat, animal carcass or parts of animal carcasses, but does not include liquid scents.

(1t) "Antlerless deer" means any deer without antlers or with both antlers less than 3 inches in length.

(2) "Antlerless elk" means any elk that is not a bull elk.

(2e) "Archery hunt" means a hunting period for hunting deer with bow and arrow or crossbow as authorized by s. 29.171 (2) and (2m), Stats., in the zones described in s. NR 10.28 (3).

(2m) "Assisting", for the purpose of bear hunting, means helping a bear harvest permittee hunt a bear by handling dogs, tracking, trailing or locating the bear, or otherwise aiding while with the permittee or baiting.

(2s) "Bait", for the purposes of this chapter, means any material placed or used to attract wild animals, including liquid scent and feed that is used for hunting purposes under s. 29.336 (4), Stats., but does not include plain drinking water or decoys. (3) "Bear eco-tourism" means the business of observing bear for compensation, but does not involve hunting.

(3h) "Bearded turkey" means a turkey with a bristle-like appendage protruding from the upper part of the breast.

(3m) "Black bear hunting zone" means a zone established in s. NR 10.30.

(3s) "Blind", for the purpose of goose hunting in zones established in s. NR 10.31, means any framed enclosure or pit not more than 15 feet in its greatest dimension and camouflaged to provide concealment to hunters.

(3t) "Bonus deer hunting permit" for purposes of s. 29.181, Stats., means any additional carcass tags purchased and any antlerless permits issued under s. NR 10.104 (8) (a) and (b).

(4) "Bow" means any bow, drawn and held by and through the effort of the person releasing it, but does not include crossbow.

(5) "Buck deer" means any deer with an antler not less than 3 inches in length.

(5c) "Bull elk" means any elk with an antler of not less than 6 inches in length.

(5g) "Cable restraint" means a noose used for restraining furbearing animals in a non-water set.

(5m) "Canada goose management zones and subzones" means those established in s. NR 10.31.

(5p) "Capable of drowning" means a set designed to allow the trapped animal to travel to water of sufficient depth to cause drowning. Slide wires or poles, locking devices, slip chains, weighted traps and traps staked in deep water are commonly used in drowning sets.

(5r) "Class A permit" means a permit as defined in s. 29.193 (2) (c) 1., Stats.

(5s) "Class B permit" means a permit as defined in s. 29.193 (2) (c) 2., Stats.

Note: Section 29.193 (2), Stats., defines a "Class B permit" as a permit issued to an applicant who has a temporary disability which restricts mobility or ambulation due to illness, injury or operative procedures and who either has a leg, hip or back, or any part thereof, casted by a licensed physician due to a fracture or has leg, hip or back surgery.

(5t) "Class C permit" means a permit issued to the visually handicapped as defined in s. 29.193 (2) (a) 5., Stats.

(6) "Crossbow" means any device using a bow which, once drawn, is held solely by means other than the effort of the person firing it.

(6h) "CWD" means chronic wasting disease.

(6p) "CWD eradication zone" means a zone established in s. NR 10.28 (3).

(7) "Daily bag limit" means the maximum number of a game species which may be reduced to a person's possession in one day.

(7e) "Decoy" means the replica of an animal used to attract wild animals for the purpose of hunting, but does not include any food materials that can be consumed by any wild animal. For the purposes of this chapter, a decoy is not considered bait.

(7m) "Deer management unit" means a zone established in s. NR 10.28.

(8) "Department" means the department of natural resources.

(8e) "Disabled person" for the purposes of s. 29.184 (5) (b), Stats., means a person who holds a current Class A, B or C permit.

(8m) "Drowning set" means any trap set capable of capturing an animal and drowning the captured animal.

(9) For the purposes of s. 29.314 (3) (b) 3. and (5) (b) 1., Stats., "educational purposes" means observing or studying bear in conjunction with a college or university or in conjunction with bear eco-tourism.

Note: Subsection (9) does not remove the requirement of ss. 29.089 and 167.31, Stats., to enclose bows or crossbows in carrying cases. The rule does not apply to bows or crossbows only because the natural resources board recognizes that certain designed bow cases may allow portions of the bow, for instance the handle, to be exposed and yet still render the bow inoperable.

(9c) "Enclosed trigger trap" means any trap with a pull–activated trigger, inside an enclosure, and recessed $1^{1}/_{4}$ inches or more, from an opening that is no greater than $1^{3}/_{4}$ inches in diameter.

(9g) For the purposes of ss. 29.091, 29.089 (2), 29.621 (4) and 167.31, Stats., "enclosed within a carrying case" for firearms means completely contained in a gun case expressly made for that purpose which is fully enclosed by being zipped, snapped, buckled, tied, or otherwise fastened, with no portion of the firearm exposed.

(9n) "Established range" means an existing facility that has target shooting with firearms as its major purpose.

(9r) "Explosive tips" means any arrow that expels compressed gases upon contact with an object or otherwise utilizes an explosive reaction. Compressed gasses can be caused by, but not limited to, the chemical reaction of explosive material or through compressed gas contained within or on the arrow shaft or tip.

(9w) For the purpose of administering the Canada goose hunting permit system, "Exterior goose management zone" or the "Exterior zone" means all that part of the state outside of the Collins and Horicon goose management zones described in s. NR 10.31, and includes the Mississippi River, Brown County, Burnett County, New Auburn and Rock Prairie subzones which shall be treated as separate management subzones for other purposes.

(10) "Feed" means any material that may attract or be consumed by wild animals that is placed for any non-hunting purpose including recreational and supplemental feeding under ss. 29.335 and 29.336, Stats., but does not include plain drinking water or decoys.

(10c) "Feeding site" means any location or area in which bait or feed is placed or deposited or that contains bait or feed material used to attract wild animals for recreational and supplemental feeding or for hunting purposes.

(10g) "Firearm season" means an open season for hunting with any of the following firearms loaded with a single slug or ball: rifle, muzzle–loader, shotgun or handgun for deer or bear hunting described in s. NR 10.09 (1) (c) 1. c.

(10n) "Fully automatic firearm" means any firearm which continues to fire or is manufactured to continue to fire as long as the trigger is depressed.

Register April 2008 No. 628

Note: This definition does not include a semi–automatic firearm which fires a single shot with each pull of the trigger, then ejects the spent cartridge case and reloads without effort on the part of the shooter.

(10s) "Green skin" means a skin that has not been removed from the carcass of a dead animal and a skin which has been removed but has not been fleshed, stretched and dried or tanned.

(11) "Herd reduction zone" means a zone established in s. NR 10.28 (3) excluding the CWD disease eradication zone described in s. NR 10.28 (3).

(12) "Hunt over" means hunting within 100 yards of any feeding site in an area where a person knows or reasonably should know that one or more feeding sites exists.

(13) "Liquid" means a substance, neither solid or gaseous, that flows freely and takes the shape of its container at a temperature of 70° F.

(14) "Liquid scent" means any nonsolid material except honey.

(15) "Migratory game birds" means any bird which is migratory and on which an open season has been prescribed in this chapter and belonging to one of the following families:

(a) Anatidae. (wild ducks, geese and brant),

(b) Columbidae. (doves),

(c) Rallidae. (rails, coots and gallinules),

(d) *Scolopacidae*. (woodcock and Wilson's snipe (jack-snipe)).

(16) "Molest" means any activity which results in physical damage or destruction of an object.

(17) For the purpose of hunting deer and bear, "muzzle–loader" means any smoothbore muzzle–loading firearm of not less than .45 caliber and any rifled muzzle–loading firearm of not less than .40 caliber, discharged from the shoulder and muzzle–loading handguns not less than .44 caliber with a minimum barrel length of 7 inches measured from muzzle to breech face that fire a single projectile weighing not less than 138 grains.

(18) For the purpose of hunting wild animals other than deer and bear, "muzzle–loader" means any caliber of any muzzle–loading firearm. Muzzle–loading handguns shall have a minimum barrel length of 4 inches measured from the muzzle to the breech face.

(18m) "Non-drowning set" means any trap set that is capable of capturing an animal and not capable of drowning the captured animal.

(19) "Nontoxic shot" means steel shot and copper, nickel, zinc chloride and zinc chromate plated steel shot with the plating not exceeding .0002 inches or 1% or less of shot by weight, or other shot approved by the U.S. fish and wildlife service for waterfowl hunting in 50 CFR 20.21.

(19e) "Notice and information to the public that is adequate" under s. 29.063 (2), Stats., means a department press release to the local news media and the official state newspaper and may also include the following: public meetings, telephone contacts, internet postings, brochure distribution, first class mailings and meetings with landowners in the eradication zone.

(20) "Open water" means any water beyond a natural growth of vegetation rooted to the bottom and extending above the water surface of such height as to offer whole or partial concealment for the hunter and the blind if one is used. Dead stumps and dead trees in water do not constitute a natural growth of vegetation.

(21) "Permanent abode" means a person's principal or ordinary home or dwelling place as distinguished from a temporary abode.

(21m) "Pheasant management zone" for the purposes of s. 29.191 (2), Stats., means all counties in Wisconsin.

(22) "Possession limit" means the maximum number of a game species which may be reduced to a person's possession in 2 days or more.

(23) "Preservation facility" means any permanent abode, cold storage facility, locker plant, taxidermy establishment, hunting

club or place of business which receives or possesses any game belonging to another person for the purposes of picking, cleaning, freezing, processing, storage or shipment.

(23c) "Rifle" for the purposes of this chapter means a firearm or airgun designed to be fired from the shoulder by the energy of an explosive propellant or by compressed air, used to fire a single projectile for each pull of the trigger through a rifled or smooth barrel. For the purpose of hunting deer, muzzle–loading firearms and shotguns which fire a single projectile are not considered rifles.

(23e) "Scent" means any material, except animal parts or animal byproducts, used to attract wild animals solely by its odor.

(23s) "Shotgun" means a smoothbore barrelled firearm designed to shoot pellets. Rifled shotgun barrels of at least 18" in length are considered to be shotguns for the purpose of hunting deer or bear if they fire a single projectile and are of the following gauges: 10, 12, 16, 20, 28.

(23v) "Shotgun hunt" means a hunting period for hunting deer with those firearms and ammunition defined in sub. (24).

(24) "Shotgun season" means an open season for hunting with any of the following firearms, as provided in s. NR 10.09, loaded with a single slug or ball:

(a) For hunting deer, muzzle-loader, shotgun and handgun; or

(b) For hunting other game, muzzle-loader or shotgun.

(25) "Sight exposed bait" means any bait which can be seen from above the bait.

(25c) "Small game" means all varieties of wild mammals and birds for which there is an open season, but does not include deer, moose, elk, bear, wild turkey or endangered, threatened or protected species of game. For the purpose of s. 167.31 (4) (e), Stats., small game does include wild turkeys.

Note: 167.31 (4) (e) states subsection (2) (d) does not apply to a person who is legally hunting small game with a muzzle–loading firearm or with a shotgun loaded with shotshell or chilled shot number BB or smaller, if the surface of the highway or roadway is anything other than concrete or blacktop.

(25e) "Snare" means a noose used for catching furbearing animals in a water set.

(25k) "Steel jawed trap" means a trap, constructed of metal, designed to catch an animal by the foot, but does not include enclosed trigger traps or body gripping traps.

(25m) "Tag authorized for use on the type of deer killed", for purposes of s. 29.347 (2), Stats., means a tag issued to the hunter killing the deer or an individual satisfying the provisions of s. 29.324, Stats., which, based on the approvals of the person tagging the deer, is valid for the type of deer killed.

(26) "Temporary abode" means a transient place of abode or dwelling such as a hunting club, or any clubhouse, cabin, tent, or trailer used as a hunting club, or any hotel, motel or rooming house used during a hunting trip.

(26m) "Under ice set" means any trap set made under the ice.

(27) "Unforked antler" means a polished antler consisting of a single spike without branches or tines.

(29) "Water set" means any trap or snare which is set or staked in such a manner as to permit the trap, snare or trapped animal to reach water that is not frozen. (**30**) "Waterfowl" means any migratory game bird of the family *Anatidae* including wild ducks, geese and brant.

(31) "Wild turkey hunting zone" means a zone established in s. NR 10.29.

History: Cr. Register, October, 1975, No. 238, eff. 11-1-75; cr. (2), Register, May, 1977, No. 257, eff. 6-1-77; cr. (3) to (5), Register, February, 1978, No. 266, eff. 3-1-78; cr. (6) and (7), Register May, 1978, No. 269, eff. 6-1-78; renum. 10.07s (1) (c) to be (8) and (9), Register, August, 1978, No. 272, eff. 9–1–78; cr. (10) to (16), Register, August, 1979, No. 284, eff. 9–1–79; cr. (17), Register, September, 1979, No. 285, eff. 10–1–79; emerg. cr. (18), eff. 9–12–81; cr. (18), (19) and (20), Register, March, 1982, No. 315, eff. 4-1-82; am. (11), Register, April, 1982, No. 316, eff. 5-1-82; cr. (22), Register, September, 1982, No. 321, eff. 10-1-82; cr. (21), Register, October, 1982, No. 322, eff. 11–1–82; cr. (23), Register, November, 1982, No. 323, eff. 12–1–82; cr. (24), Register, May, 1983, No. 329, eff. 6–1–83; cr. (25), Register, September, 1983, No. 333, eff. 10-1-83; cr. (26) and (27), Register, October, 1984, No. 346, eff. 11-1-84; am. (23), Register, March, 1985, No. 351, eff. 4-1-85; renum. (1), (3) to (18), (20) to (27) to be (8), (20), (30), (15), (14), (12), (4), (6), (16), (10), (24), (17), (18), (7), (22), (29), (28), (11), (9), (27), (3), (25), (13), (5) and (1) and r. and recr. (7) and (22), cr. (21), (23) and (26), Register, September, 1985, No. 357, eff. 10-1-85; cr. (1m) and r. (12), Register, June, 1986, No. 366, eff. 7-1-86; r. (28), Register, January, 1987, No. 373, eff. 2–1–87; emerg. am. (19), eff. 9–25–87; r. and recr. (24), Register, October, 1987, No. 382, eff. 1–1–88; am. (19), Register, December, 1987, No. 382, eff. 1–1–88; am. (19), Register, December, 1987, No. 382, eff. 1–1–88; am. (19), Register, December, 1987, No. 382, eff. 1–1–88; am. (19), Register, December, 1987, No. 382, eff. 1–1–88; am. (19), Register, December, 1987, No. 382, eff. 1–1–88; am. (19), Register, December, 1987, No. 382, eff. 1–1–88; am. (19), Register, December, 1987, No. 382, eff. 1–1–88; am. (19), Register, December, 1987, No. 382, eff. 1–1–88; am. (19), Register, December, 1987, No. 382, eff. 1–1–88; am. (19), Register, December, 1987, No. 382, eff. 1–1–88; am. (19), Register, December, 1987, No. 382, eff. 1–1–88; am. (19), Register, December, 1987, No. 382, eff. 1–1–88; am. (19), Register, December, 1987, No. 382, eff. 1–1–88; am. (19), Register, December, 1987, No. 382, eff. 1–1–88; am. (19), Register, December, 1987, No. 382, eff. 1–1–88; am. (19), Register, December, 1987, No. 382, eff. 1–1–88; am. (19), Register, December, 1987, No. 382, eff. 1–1–88; am. (19), Register, December, 1987, No. 382, eff. 1–1–88; am. (19), Register, December, 1987, No. 382, eff. 1987, No. 3 1987, No. 384, eff. 1–1–88; cr. (3m), (3s), (5m), (7m), (9m) and (31), r. (11), Register, July, 1988, No. 391, eff. 8–1–88; emerg. am. (5m) and (9m), eff. 9–15–89; emerg. cr. (25e), eff. 10–16–89; am. (5m) and (9m), Register, March, 1990, No. 411, eff. 4–1–90; cr. (25e), Register, May, 1990, No. 413, eff. 6–1–90; cr. (10m), Register, July, 1990, No. 415, eff. 8-1-90; cr. (9e), Register, September, 1990, No. 417, eff. (23m), Register, October, 1991, No. 430, eff. 11–1–91; am. (1), cr. (3t), Register, (25) Register, October, 1991, 160, 450, etc. 11–1–191, and (1), etc. (3), Register, May, 1993, No. 449, eff. 6–1–93; erc. (5p), Register, July, 1993, No. 451, eff. 8–1–93; emerg. am. (19), eff. 9–1–93; am. (19), Register, January, 1994, No. 457, eff. 2–1–94; am. (9m), Register, August, 1994, No. 464, eff. 9–1–94; emerg. am. 9–1–95; emerg. am. (19), eff. 9–12–97; am. (1), Register, October, 1997, No. 502, eff. 3–1–98; am. (10), P. (19), eff. 9–12–97; am. (1), Register, October, 1997, No. 502, eff. 3–1–98; am. (19), Register, December, 1997, No. 504, eff. 1–1–98; corrections in (3t) made under s. 13.93 (2m) (b) 7., Stats., Register, March, 1998, No. 507; renum. (3) and (9) to be (3h) and (9c), cr. (1k), (3) and (9), Register, July, 1998, No. 511, eff. 8–1–98; correc-tion in (5r) made under s. 13.93 (2m) (b) 7., Stats., Register, September, 1999, No. 525; corrections in (9c) made under s. 13,93 (2m) (b) 7., Stats., Register, March, 2001, No. 543; CR 01–008: cr. (1L) and (9b), Register October 2001 No. 550, eff. 4–1–02: emerg. renum. (1m), cr. (1n), (6n), (6p), (6t), (6w), (19e), (23g) and (24m), eff. 7–3–02; CR 02–018: cr. (9k) Register September 2002 No. 561, eff. 10–1–02; correction in (9e) made under s. 13.93 (2m) (b) 7., Stats., Register September 2002 No. 561; CR 03–016: renum. (1m), (6m) and (23m) to be (1t), (6d) and (23s), cr. (1n), (6h), (6p), (6t), (11), (19e), (23m) and (23v) Register August 2003 No. 572, eff. 9–1–03; CR 03–018; cr. (1c), (5c), (5g), (an. (17), (25e), (29) Register November 2003 No. 575, eff. 1–1–04; CR 04–020; r. and recr. (6p), r. (6t) and (23m), am. (11) Register August 2004 No. 584, eff. 9-1-04; CR 04-046; renum. (1) to (2) to be (11), (2), (1), (1d), (1h), (2e), (2m) and (2s), cr. (1p), (5s), (8m), (10s), (18m), (2cc), (25k) and (26m), am. (3t) Register September 2004 No. 585, eff. 10-1-04; CR 04-078; cr. (1r), (7e), (10), (10c), (12) and (23e), am. (2s), renum. (9b) to (10m) to be (9c), (9g), (9n), (7e), (9r), (9w), (10g) and (10n) Register April 2005 No. 592, eff. 5-1-05; CR 05-031: renum. (15) (b) and (c) to be (15) (c) and (d), cr. (15) (b) and (23c), am. (20) Register October 2005 No. 598, eff. 11–1–05; CR 05–086; am. (3t) Register June 2006 No. 606, eff. 7–1–06; CR 06–012: cr. (21m), am. (25k) Register December 2006 No. 612, eff. 2-1-07; CR 07-035: cr. (8e) Register April 2008 No. 628, eff. 5-1-08.

NR 10.01 Open and closed seasons. A closed season is established year–round for each species of wild animal named in this section, except during the specified open season. Seasons open to legal hunting and trapping apply to the entire locality described, except as otherwise provided in chs. NR 11 and 15. Whenever open and closed season areas are defined by highways, the boundary shall be the highway center line. No person may hunt, take, catch or kill any animal specified in this section except during the specified open season.

(1) MIGRATORY GAME BIRDS. See Table (1).

hooded mergansers

Table ((1)
---------	----	---

Kind of animal		Locality	Open season (all dates inclusive)	Daily bag limit	Possession limit
(b)	All species of wild duck	Entire state	As established by zone	As established by season and zone	Double the daily bag limit through the entire season, except opening day when it is the same as the daily bag limit.
		Northern zone as established in s. NR 10.32	Sept. 22 at 9:00 a.m. — Nov. 20	6 ducks to include not more than 4 mallards of which only one may be a hen mallard, one black duck, one pintail, 2 canvasbacks, 2 redheads, 2 wood ducks, and 2 scaup. In addition 5 mergansers to include not more than 2	

WISCONSIN ADMINISTRATIVE CODE

60

Table	(1)
Table	(1)

Kind	of animal	Locality	Open season (all dates inclusive)	Daily bag limit	Possession limit
		Southern zone as established in s. NR 10.32	Sept. 29 at 9:00 a.m. — Oct. 7 and Oct. 13 — Dec. 2	6 ducks to include not more than 4 mallards of which only one may be a hen mallard, one black duck, one pintail, 2 canvasbacks, 2 redheads, 2 wood ducks, and 2 scaup. In addition 5 mergansers to include not more than 2 hooded mergansers.	
(c)	Coots and moorhens	Entire state	Concurrent with the open season for ducks as established in par. (b)	15	30
Note:	Moorhen is synonym	ous with gallinule.			
(e)	Sora and Virginia rails	Entire state	Concurrent with the open season for ducks as established in par. (b)	25	25
(f)	1. Snipe	Entire state	Concurrent with the opening season for ducks as established in par. (b)	8	16
	2. Woodcock	Entire state	Beginning on the Saturday nearest Sept. 22 and continuing for 45 consecutive days	3	6
(g)	Geese				
	1. Canada geese and its subspecies	a. Entire state	Sept. 1 — Sept. 15	5	10
		b. All that part of the exterior zone lying within the northern zone established in s. NR 10.32 except for the subzone described in subd. 1. c. and d.	Sept. 16 – Sept. 21 and Sept. 22 at 9:00 a.m. – Dec. 9	2	4
		c. All that part of the Brown county subzone lying within the northern zone established in s. NR 10.32.	Sept. 16 – Sept. 21 and Sept. 22 at 9:00 a.m. – Dec. 9	2	4
		d. Burnett county subzone	None	None	None
		e. All that part of the exterior zone lying within the southern zone established in s. NR 10.32 except for the zones and subzones described in subd. 1. f. to j.	Sept. 16 – Sept. 28 and Sept. 29 at 9:00 a.m. – Oct. 7 and Oct. 13 – Dec. 14	2	4
		f. All that part of the Brown county subzone lying within the southern zone established in s. NR 10.32.	Sept. 16 – Sept. 28 and Sept. 29 at 9:00 a.m. – Oct. 7 and Oct. 13 – Dec. 14	2	4
		g. Horicon zone	Four permit periods:		6 (equivalent to th
			Sept. 16 – Sept. 28 and Sept. 29 at 9:00 a.m. – Oct. 26	2	prescribed number c carcass tags)
			Sept. 16 – Sept. 28 and Sept. 29 at 9:00 a.m. – Oct. 26	2	
			Oct. 27 – Dec. 16	2	
			Oct. 27 – Dec. 16	2	
		h. Collins zone	Three permit periods:		6 (equivalent to th
			Sept. 16 – Sept. 28 and Sept. 29 at 9:00 a.m. – Sept. 30	2	prescribed number o carcass tags)
			Oct. 1 — Oct. 21	2	
			Oct. 22 — Nov. 16	2	
		i. Rock Prairie subzone	Sept. 16 — Sept. 28 and Sept. 29 at 9:00 a.m. — Oct. 7 and Oct. 13 – Dec. 14	2	4
		j. Mississippi river subzone	Sept. 29 at 9:00 a.m. — Oct. 7 and Oct. 13 — Dec. 27	2	4
Note:	Season dates listed in	this subdivision may be closed early	y when the harvest may exceed the lev	el authorized, according to the proce	dure in s. NR 10.125 (6)
	2. Snow or blue and Ross' geese		As established by zone	20	40
	-	a. All that part of the exterior zone	Sent 16 - Sent 21 and		

a. All that part of the exterior zone Sept. 16 — Sept. 21 and lying within the northern zone Sept. 22 at 9:00 a.m. — Dec. 9 established in s. NR 10.32 except for the subzone described in subd. 2. b. and c.

DEPARTMENT OF NATURAL RESOURCES

NR 10.01

Table	(1)
-------	-----

61

Kind of animal	Locality	Open season (all dates inclusive)	Daily bag limit	Possession limit
	b. All that part of the Brown county subzone lying within the northern zone established in s. NR 10.32.	Sept. 16 – Sept. 21 and Sept. 22 at 9:00 a.m. – Dec. 9		
	c. Burnett county subzone	Sept. 16 – Sept. 21 and Sept. 22 at 9:00 a.m. – Dec. 9		
	d. All that part of the exterior zone lying within the southern zone established in s. NR 10.32 except for the zones and subzones described in subd. 2. e. to i.	Sept. 16 – Sept. 28 and Sept. 29 at 9:00 a.m. – Oct. 7 and Oct. 13 – Dec. 14		
	e. All that part of the Brown county subzone lying within the southern zone established in s. NR 10.32.	Sept. 16 – Sept. 28 and Sept. 29 at 9:00 a.m. – Oct. 7 and Oct. 13 – Dec. 14		
	f. Horicon zone	Sept. 16 – Sept. 28 and Sept. 29 at 9:00 a.m. – Dec. 16		
	g. Collins zone	Sept. 16 – Sept. 28 and Sept. 29 at 9:00 a.m. – Nov. 16		
	h. Rock Prairie subzone	Sept. 16 – Sept. 28 and Sept. 29 at 9:00 a.m. – Oct. 7 and Oct. 13 – Dec. 14		
	i. Mississippi river subzone	Sept. 29 at 9:00 a.m. – Oct. 7 and Oct. 13 – Dec. 27		
3. All other geese	Entire state	As established by zone	1 white-fronted goose	2 white-fronted geese
	 a. All that part of the exterior zone lying within the northern zone established in s. NR 10.32 except for the subzone described in subd. b. and c. 	Sept. 16 – Sept. 21 and Sept. 22 at 9:00 a.m. – Dec. 9		
	b. All that part of the Brown county subzone lying within the northern zone established in s. NR 10.32.	Sept. 16 – Sept. 21 and Sept. 22 at 9:00 a.m. – Dec. 9		
	c. Burnett county subzone	Sept. 16 – Sept. 21 and Sept. 22 at 9:00 a.m. – Dec. 9		
	d. All that part of the exterior zone lying within the southern zone established in s. NR 10.32 except for the zones and subzones described in subd. 3. e. to i.	Sept. 16 – Sept. 28 and Sept. 29 at 9:00 a.m. – Oct. 7 and Oct. 13 – Dec. 14		
	e. All that part of the Brown county subzone lying within the southern zone established in s. NR 10.32.	Sept. 16 – Sept. 28 and Sept. 29 at 9:00 a.m. – Oct. 7 and Oct. 13 – Dec. 14		
	f. Horicon zone	Sept. 22 – Sept. 28 and Sept. 29 at 9:00 a.m. – Dec. 16		
	g. Collins zone	Sept. 16 – Sept. 28 and Sept. 29 at 9:00 a.m. – Nov. 16		
	h. Rock Prairie subzone	Sept. 16 – Sept. 28 and Sept. 29 at 9:00 a.m. – Oct. 7 and Oct. 13 – Dec. 14		
	i. Mississippi river subzone	Sept. 29 at 9:00 a.m. – Oct. 7 and Oct. 13 – Dec. 27		
4. Brant	Entire state a. All that part of the exterior zone lying within the northern zone established in s. NR 10.32 except for the subzone described in subd. 3. b. and c.	As established by zone Sept. 16 – Sept. 21 and Sept. 22 at 9:00 a.m. – Dec. 9	1	2
	b. All that part of the Brown county subzone lying within the northern zone established in s. NR 10.32.	Sept. 16 – Sept. 21 and Sept. 22 at 9:00 a.m. – Dec. 9		
	c. Burnett county subzone	Sept. 16 – Sept. 29 and Sept. 30 at 9:00 a.m. – Dec. 9		
	d. All that part of the exterior zone lying within the southern zone established in s. NR 10.32 except for the zones and subzones described in subd. 3. e. to i.	Sept. 16 – Sept. 28 and Sept. 29 at 9:00 a.m. – Oct. 7 and Oct. 13 – Dec. 14		
	e. All that part of the Brown county subzone lying within the southern zone established in s. NR 10.32.	Sept. 16 – Sept. 28 and Sept. 29 at 9:00 a.m. – Oct. 7 and Oct. 13 – Dec. 14		
	f. Horicon zone	Sept. 16 – Sept. 28 and Sept. 29 at 9:00 a.m. – Dec. 16		
	g. Collins zone	Sept. 16 – Sept. 28 and Sept. 29 at 9:00 a.m. – Nov. 16		

WISCONSIN ADMINISTRATIVE CODE

Table (1)

Kine	d of animal	Locality	Open season (all dates inclusive)	Daily bag limit	Possession limit
		h. Rock Prairie subzone	Sept. 16 – Sept. 28 and Sept. 29 at 9:00 a.m. – Oct. 7 and Oct. 13 – Dec. 14		
		i. Mississippi river subzone	Sept. 29 at 9:00 a.m. – Oct. 7 and Oct. 13 – Dec. 27		
(h)	Mourning dove	Entire state	Sept. 1-Oct. 30	15	30
(u)		<i>season.</i> Any person possessing a val to the following migratory game bird	id falconry permit and hunting license seasons:		
1.	All species of wild ducks, mergansers and coots	Northern zone as established in s. NR 10.32	Sept. 15 — Sept. 16, Sept. 22 at 9:00 a.m. — Nov. 20 and Jan. 11 — Feb. 24	3 in aggregate with those species listed under subd. 2.	6 in aggregate with those species listed under subd. 2.
		Southern zone as established in s. NR 10.32	Sept. 15 — Sept. 16, Sept. 29 at 9:00 a.m. — Oct. 7, Oct. 13 — Dec. 2 and Jan. 11 — Feb. 24	3 in aggregate with those species listed under subd. 2.	6 in aggregate with those species listed under subd. 2.
2.	Gallinules, Sora rail, Virginia rail, common snipe and woodcock	Entire state	Sept. 1 — Dec. 16	3 in aggregate with those species listed under subd. 1.	6 in aggregate with those species listed under subd. 1.
3.	Geese	Within the zones and subzones established in s. NR 10.31	Concurrent with the open season for geese established in par. (g) for each zone or subzone	As established in par. (g) for each zone or subzone.	As established in par. (g) for each zone or subzone.

(v) Special youth waterfowl hunt event. Persons 12 years of age or older but under 16 years of age who possess a certificate of accomplishment under s. 29.591, Stats., or its equivalent from another state or province, may hunt all species of wild duck, mergansers, geese, coots, and moorhens for 2 consecutive days starting on September 15. Approvals under ch. 29, Stats., are not required pursuant to s. 29.197 (1), Stats., except for registration in the harvest information program under s. NR 10.12 (11) and a Canada goose hunting permit for the zone where goose hunting, as listed in par. (g) 1., if hunting Canada geese. Daily bag limits are those described under pars. (b), (c) and (g), except that the daily bag limit for the zone or subzone being hunted as listed in par. (g) 1.a. to j., on that date shall apply to Canada geese, and all other waterfowl hunting regulations apply. Hunters shall be accompanied by an adult 18 years of age or older. One adult may not accompany more than 2 hunters.

(2) GAME BIRDS. See Table (2).

Table (2)

Kind	l of animal and locality	Open season (all dates inclusive)	Limit
(a)	Ruffed grouse		
	1. Zone A as established under s. NR 10.33.	Beginning on the Saturday nearest September 15 and continuing through January 31.	Daily bag 5; possession 10
	2. Zone B as established under s. NR 10.33.	Beginning on the Saturday nearest October 17 and continuing through December 8	Daily bag 2; possession 4
	4. Governor Dodge, Mill Bluff and Mirror Lake state parks.	Nov. 1 – Dec. 15.	Daily bag 2; possession 4
(b)	Sharp-tailed grouse		
	 All deer management units as described in s. NR 10.28 for which a sharp-tailed grouse harvest quota has been established under s. NR 10.26. 	Beginning on the Saturday nearest October 17 and continuing for 23 consecutive days.	One sharp-tailed grouse per carcass tag issued. The possession limit corresponds to the number of carcass tags issued
Note	: Reporting cards are available at most DNR license outle	ts within the areas open to sharp-tailed grouse hunting.	
	4. Reporting requirements. Each person possessing a sha days after the close of the season.	rp-tailed grouse hunt reporting card shall complete and submit the reporting c	ard to the department within 5
(c)	Pheasants		
1.	Cocks only		
a.	In all counties of the state except the properties specified in subds. 1. b. and 2. and s. NR 10.24.	Early season—Beginning on the Saturday nearest October 17 at 12:00 noon and continuing for 2 consecutive days	Daily bag 1; possession 2
		Late season—Beginning on the day immediately after the season described above and continuing through December 31	Daily bag 2; possession 4
b.	Governor Dodge, Mill Bluff and Mirror Lake state parks	Nov. 1 – Dec. 15.	Daily bag 2; possession 4
2.	Cocks and hens—Within the following named properties as posted with department signs:	Same as in subd. 1. a.	Same as in subd. 1. a.
	 a. Avoca (Iowa county) b. Scuppernong (Waukesha county) c. C.D. "Buzz" Besadny fish and wildlife area (Kewaunee county) d. Pine River (Richland county) e. Vernon (Waukesha county) f. Boscobel unit of the Lower Wisconsin Riverway (Grant county) g. Kickapoo valley reserve (Vernon county) h. Kettle Moraine state forest (Waukesha county) i. Tom Lawin wildlife area (Chippewa county) 		
3.	Permit and tag requirement. No person may hunt cock or	hen pheasants within the posted areas established in subd. 2. without possessi g license. Permits and tags are valid only for the year of issue.	ing a current pheasant hunting

63

In all counties of the state

In all counties of the state

(bm)

(bt)

Raccoon (non-resident hunting and trapping)

Raccoon (state park resident and non-resident hunting)

Governor Dodge, Mill Bluff and Mirror Lake state parks.

DEPARTMENT OF NATURAL RESOURCES

NR 10.01

Kind	of animal and locality	Open sea	son (all dates inclusive)		Limit		
4.	Permit application procedure. Application forms supplied one application per year or an application containing fals			pplicant. No j	person may submit more than		
5.	Permit and tag issuance procedure. Permits and tags are not transferable or replaceable and may not be reused, altered or defaced. The department shall iss numbered pheasant hunting permit and 10 tags to each applicant.						
	Permit validation. The numbered pheasant hunting permit decal shall be attached to the applicant's current year Wisconsin hunting license to be valid for use as described in this paragraph. Failure to follow the validation procedure invalidates the permit and tags.						
	Tagging requirement. When a cock or hen pheasant is killed on any lands described in subd. 2. and before it is carried by hand or transported in any manner, the hur shall completely attach and seal the carcass tag, utilizing its own adhesive, around the leg of the pheasant.						
3.	Pheasant stamp. No person may hunt pheasants in the pheasant management zones defined in s. NR 10.001 (21m), without a valid state pheasant stamp approval required under s. 29.191, Stats., unless the person is carrying a valid conservation patron license, senior citizen recreation card, free military small game license or first year hunter education certificate.						
Note:	Special rules for the Bong state recreation area are establ	lished in s	. NR 10.24.				
d)	Gray (Hungarian) partridge						
l.	In all counties of the state except in the areas listed in subd. 2.		g on the Saturday nearest October 17 at 12:00 g through December 31.	noon and	Daily bag 3; possession 6		
2.	Clark, Marathon and Taylor counties.	None			None		
(e)	Bobwhite quail						
1.			g on Saturday nearest October 17 at 12:00 noon and nsecutive days	continuing	Daily bag 5; possession 10		
2.	Governor Dodge, Mirror Lake and Mill Bluff state parks.	Beginnin	g on November 1 to the close of the season listed in	subd. 1.	Daily bag 5; possession 10		
(f)	Wild turkey.						
1.	All wild turkey hunting zones as described in s. NR 10.29, excluding state parks for which a quota has been established under s. NR 10.25 (5).	Wednesd	asons beginning on Wednesday nearest April 13 and ay through Sunday for 6 consecutive 5–day time per cCoy military reservation where the season contin ve days.	iods, except	Only male or bearde turkeys may be killed. The possession lim corresponds to the numbo of carcass tags issued.		
2.	10.29 and Mill Bluff state park portions of zones 9 and	continuin	on beginning on the Saturday nearest Septemb g through the Thursday immediately prec ving holiday.		Either sex of turkey may be killed. The possession lim corresponds to the numb of carcass tags issued.		
3.	Zones 4A, 5A, 10A, 13A, 15A, 15C, 34A, 37A, 37B and the Mill Bluff state park portions of zones 9 and 13 as described in s. NR 10.29.		eason beginning on the Wednesday nearest Ap g Wednesday through Sunday for 3 consecutive a		Only male or bearde turkeys may be killed. The possession lim corresponds to the numbe of carcass tags issued.		
4.	Youth turkey hunt. a. Persons under the age of 16 years of or province, a valid carcass tag issued for the current licen Saturday immediately preceding the beginning of the spri was issued. Only one male or bearded turkey may be killed shall be accompanied by an adult 18 years of age or olde	nse year, ai ing turkey d and shall	nd all necessary ch. 29, Stats., approvals may hunt tur hunting season established in subd. 1. in the turkey r be tagged immediately with a valid carcass tag for that	keys for 2 co nanagement z at zone pursua	onsecutive days starting on the zone for which the carcass ta ant to s. NR 10.25 (2). Hunter		
b.	A youth who does not successfully harvest a turkey during in the zone for which the carcass tag was issued. A carcass (b) 2. to harvest an additional turkey during the time peri	tag that wa	as used to tag a turkey during the 2-day youth hunt ma				
(g)	Crow						
1.	Statewide except in the parks listed in subd. 2.				Daily bag 15; possession 3		
2.	Governor Dodge, Mill Bluff and Miller Lake state parks.	Beginnin preceding	g on Nov. 1 and continuing through the Thursday is the gun deer season for Zone A in sub. (3) (e).	mmediately	Daily bag 15; possession 3		
(3) Table	UPLAND GAME ANIMALS. See Table (3).						
	of animal and locality		Open season (all dates inclusive)	Limit			
	•		~ F Sensori (an ances inclusive)				
(a) 1.	<i>Gray and fox squirrels</i> In all counties of the state except in the parks listed in su	ubd. 2.	Beginning on the Saturday nearest September 15 and continuing through January 31.	Daily bag (possession	total of both species) 5;		
2.	Governor Dodge, Mill Bluff and Mirror Lake state park		Nov. 1 – Dec. 15.	•	total of both species) 5;		
(b)	Raccoon (resident hunting and trapping)						
<i>(0)</i>	In all counties of the state		Beginning on the Saturday nearest October 17 and	None			

None

Beginning on the Saturday nearest October 17 and None continuing through January 31.

Beginning on the Saturday nearest November 1 None and continuing through January 31.

Nov. 1 - Dec. 15.

WISCONSIN ADMINISTRATIVE CODE

Table (3) (Continued)

Table (3) (Continued)						
Kind	of animal and locality	Open season (all dates inclusive)	Limit			
(c)	Cottontail, jackrabbit and snowshoe hare					
1.	Snowshoe hare					
ı.	Governor Dodge, Mill Bluff and Mirror Lake state parks.	Nov. 1 – Dec. 15.	None			
).	In all other parts of the state.	All year	None			
	Cottontail					
ι.	All that part of Wisconsin lying north of U. S. highway 10 from Prescott to Waupaca and state highway 54 from Waupaca to Algoma	Beginning on the Saturday nearest September 15 and continuing through the last day in February.	Daily bag 3; possession 6			
	Governor Dodge, Mill Bluff and Mirror Lake state parks.	Nov. 1 – Dec. 15.	Daily bag 3; possession 6			
•	In addition, there shall be an open season for hunting cottontails, except with the use of firearms, in Milwaukee county	All year	None			
	In all other parts of the state	Beginning on the Saturday nearest October 17 at 12:00 noon and continuing through the last day in February.	Daily bag 3; possession 6			
	Jackrabbit					
	In all counties of the state	None	0			
1)	Bobcat (wildcat; hunting and trapping)					
	All that part of Wisconsin north of state highway 64	Beginning on the Saturday nearest October 17 and continuing through December 31	One per season by permit			
	Remainder of the state	None	None			
e)	Gun deer season.		The season limit is one deer unless th hunter possesses additional antlerles deer permits issued under s. NR 10.104			
. a.	All that part of the state not otherwise listed in subd. 1. b., subds. 2. to 6., or in CWD zones described in s. NR 10.28 (3).	Firearm season beginning on the Saturday immediately preceding the Thanksgiving holiday and continuing for 9 consecutive days.	One buck deer and additional antlerles deer as authorized by antlerless dee permits issued under s. NR 10.104.			
).	In the counties or parts of counties and deer management units of Brown, Calumet, Dane, Dodge, Door (Detroit, Plum, Rock and Washington Islands only), Dunn (unit 59B portion), Fond du Lac, Green, Jefferson, Kenosha, Lafayette, Manitowoc, Outagamie, Ozaukee, Pierce (unit 59B, 60A, 60B and 61 portions), Racine, Rock, St. Croix (unit 59B and 60B portions), Sheboygan, Shawano (south of highway 29), Trempealeau national wildlife refuge, Walworth, Washington, Waukesha, Waupaca and Winnebago.	Shotgun season beginning on the Saturday immediately preceding the Thanksgiving holiday and continuing for 9 consecutive days.	One buck deer and additional antlerles deer as authorized by antlerless dee permits issued under s. NR 10.104.			
	All that part of the state not otherwise listed in subds. 2. to 5., or in CWD zones described in s. NR 10.28 (3).	4-day deer gun season beginning the second Thursday following the Thanksgiving holiday. Allowable types of guns are those authorized on the first day of the deer gun season identified in subdivision paragraph a. or b.	One antlerless deer per antlerless deer permit issued under s. NR 10.104.			
	Except for areas identified in subds. 2. and 3., this season may be implemented in deer management units that meet the criteria established in par. (ed) 2., starting in 2008 if the harvest resulting from the permit issuance procedures established in par. (ed) 1. a. in a deer management region does not meet the performance measures established in par. (ef) 1. Additionally, this season may be implemented in 2007 in a deer management unit that meets the criteria established in par. (ed) 2., if the 2006 harvest resulting from the permit issuance procedures established in par. (ed) 1. a. does not meet the performance measures established in par. (ef) 2.	Firearm season beginning on the Thursday nearest October 15 and continuing for 4 consecutive days. The firearm type in a deer management unit is the same as authorized during the seasons listed in subdivision paragraphs a. and b.	One antlerless deer per antlerless deer permit issued under s. NR 10.104.			
	State parks and forests. No person may hunt deer with a firearm or Portions of the properties listed may be posted closed to deer hu Wyalusing, Wildcat Mountain, Council Grounds, Rib Mountain, Moraine state forest without first obtaining a permit which autho	inting. Additionally, no person may hunt deer with Harrington Beach, Kohler-Andrae, Brunet Island s	a firearm in Perrot, High Cliff, Peninsula			
	Perrot (unit 61A), High Cliff (unit 64A) and Peninsula (unit 80C) state parks.	Muzzleloading frearm season beginning on the Saturday immediately preceding the Thanksgiving holiday and continuing for 9 consecutive days.	One buck deer and additional antlerles deer as authorized by antlerless dee permits issued under s. NR 10.104.			
	The following state parks and trails: the portion of Big Bay state park located on Madeline Island west of a north–south line beginning at the park entrance on Haines road, Governor Thompson, Elroy–Sparta, Hartman Creek, Interstate, the Plum Island portion of Grand Traverse Islands, Mill Bluff, Newport, Rock Island, Straight Lake, Wyalusing (73A) and Tuscobia–Park Falls.	Firearm season beginning on the Saturday immediately preceding the Thanksgiving holiday and continuing for 9 consecutive days. The firearm type is the same as authorized for the surrounding deer management unit.	One buck deer and additional antlerle deer as authorized by antlerless de permits issued under s. NR 10.104.			
	Kinnickinnic and Willow River state parks.	Shotgun season beginning on the Saturday immediately preceding the Thanksgiving holiday and continuing for 9 consecutive days.	One buck deer and additional antlerles deer as authorized by antlerless dea permits issued under s. NR 10.104.			
l.	Wildcat Mountain (unit 72A), Rib Mountain (unit 57D), Harrington Beach (unit 69C) and Kohler–Andrae (77E) state parks.	Muzzleloading firearm season beginning on the Saturday immediately preceding the Thanksgiving holiday and continuing for 19 consecutive days.	One buck deer and additional antlerlee deer as authorized by antlerless dee permits issued under s. NR 10.104.			

65

DEPARTMENT OF NATURAL RESOURCES

NR 10.01

Table (3) (Continued)

Kind	of animal and locality	Open season (all dates inclusive)	Limit		
e.	Council Grounds state park (unit 52A)	Shotgun season beginning on the Saturday immediately preceding the Thanksgiving holiday and continuing for 9 consecutive days followed by a muzzleloading firearm season beginning on the following Monday and continuing for 10 consecutive days.	One buck deer and additional antlerless deer as authorized by antlerless deer permits issued under s. NR 10.104.		
f.	Brunet Island (unit 23A) and Lake Wissota (unit 59E) state parks.	Shotgun season beginning on the Saturday immediately preceding the Thanksgiving holiday and continuing for 9 consecutive days.	One antlerless deer or one deer of either sex as authorized by deer permits issued under s. NR 10.104.		
g.	Loew Lake Unit – Kettle Moraine state forest (unit 77D).	Muzzleloading firearm season beginning on the Saturday immediately preceding the Thanksgiving holiday and continuing for 9 consecutive days.	One buck deer and additional antlerless deer as authorized by antlerless deer permits issued under s. NR 10.104.		
3.	Federal properties				
a.	Badger army ammunition plant in Sauk county, Fort McCoy military reservation in Monroe county and Volk Field military facility in Juneau county.	Firearm season type as established by military permit and approved by the department by August 1 annually.	Sex and type of deer is as specified on permit issued by military facility.		
	The department does not issue deer hunting permits for the Badger as se facilities for a deer hunting permit and are limited to the type of		litary facilities. Hunters must apply directly		
b.	Deer management unit 79 – Apostle Islands	Muzzleloading firearm season October 1–31.	One buck per carcass tag as described under s. NR 10.104 (15) (c). Additional deer may be taken pursuant to s. NR 10.104 (15) (d).		
4.	Menominee county (unit 48)	Firearm season type as established by the Menominee tribe for tribal members only.	As established by the Menominee tribe.		
5.	Metro units.				
a.	Deer management units 59M, 60M, 64M and 77M.	Shotgun season beginning on the Saturday immediately preceding the Thanksgiving holiday and continuing for 19 consecutive days.	One buck deer and additional antlerless deer as authorized by antlerless deer permits issued under s. NR 10.104.		
		4-day shotgun season beginning the second Thursday following the Thanksgiving holiday.	One antlerless deer per antlerless deer permit issued under s. NR 10.104.		
b.	Deer management unit 1M.	Firearm season beginning on the Saturday immediately preceding the Thanksgiving holiday and continuing for 19 consecutive days.	One buck deer and additional antlerless deer as authorized by antlerless deer permits issued under s. NR 10.104		
		4-day firearm season beginning the second Thursday following the Thanksgiving holiday.	One antlerless deer per antlerless deer permit issued under s. NR 10.104.		
(ed)	Deer herd control measures.				
1. a.	The department may, upon making the findings in subd. 2. modify the deer permit issuance procedures as described in this paragraph for any deer management unit to reduce the deer population nearer to the overwinter population goals established in s. NR 10.104. Under this paragraph special permits for antlerless deer under s. 29.177, Stats., may be issued free of charge at the rate of one permit per license authorizing deer hunting or 2 permits per conservation patron license. The permits we used to hunt and tag deer during any of that year's deer seasons for the units specified under subd. 2. Additional special permits for antlerless deer shall be issued at no charge, except for a handling fee authorized under s. 29.556, Stats., and s. NR 19.02.				
b.	If after 2 consecutive years, as described in subd. 1. a. or par. (ez) 1. reduce the deer population to within 20% of the overwinter population to a particular decaded of the overwinter population.	tion goal established in s. NR 10.104 for the same deer	management unit or units in the subsequent		

- reduce the deer population to within 20% of the overwinter population goal established in s. NR 10.104 for the same deer management unit or units in the subsequent year, hunters shall harvest or tag an antlerless deer in that unit or units with either a bow or a gun during any deer season or with an agricultural shooting permit, before they may tag a buck with either weapon in that unit or units. One antlerless deer is required to authorize harvest of one buck in that unit or units, or in state parks with gun deer seasons that are within or adjoining these units, for each archery and gun deer license. Deer harvested as described in this paragraph shall be transported in accordance with s. NR 10.105 (2).
- c. If after a season as described in subd. 1. b., the department determines a season as described in subd. 1. a., is unlikely to reduce the deer population to within 20% of the overwinter population goal, established in s. NR 10.104, for the same deer management unit or units in the subsequent year, hunters may only hunt deer in accordance with subd. 1. b.
- 2. Findings. The department shall, prior to making any modification for a deer management unit under subd. 1., find that it is unlikely the deer population for the deer management unit will be reduced to within 20% of the overwinter population goal established in s. NR 10.104 under the established deer hunting seasons, including the December hunt. In making this determination, the department shall compare the deer harvest required to reduce the deer population to goal to the deer harvest likely to occur under the existing season structure.
- 3. Notice. Modification by the department under subd. 1. shall become effective upon issuance of an order and publication in the official state newspaper. In addition, a notice of the order shall be provided to newspapers, legislators and hunting license outlets in the area affected.
- 4. CWD zones. This paragraph does not apply to areas described in par. (et) 1. a. and 2. a. and b.
- 5. Sunset. This paragraph replaces par. (ez) in 2006 and 2007.
- (ef) Biennial performance measures.
- a. Following the 2006 deer seasons, the average antlereless:antlered harvest ratio from the 2 previous years in deer management units that meet the criteria established in par. (ed) 2. shall equal or exceed the antlerless:antlered ratio identified in subd. 1. b. for the region in which the unit is located as established in s. NR 10.28 (4). The deer management units conducting herd control measures identified in par. (ed) 1. b. are not included in the determination of this performance measure.
- b. Antlerless: antlered harvest ratios.

Deer Management Region	Antlerless:antlered ratio
Western Farmland	2
Southern Farmland	2
Eastern Farmland	2
Central Forest	2
Northern Forest	2

2. Annual performance measures. The total antlerless:antlered harvest ratio in deer management units that meet the criteria established in par. (ed) 2., and are implementing the permit issuance procedures identified in par. (ed) 1. a., shall equal or exceed 1.4 antlerless deer per antlered buck. The deer management units conducting herd control measures identified in par. (ed) 1. b. are not included in the determination of this performance measure.

WISCONSIN ADMINISTRATIVE CODE

Table (3) (Continued)

Kind	of animal and locality	Open season (all dates inclusive)	Limit
(em) 1.	Deer bow season Statewide except as established under subds. 2. to 5. and pars. (ed), (et) and (ez).	<i>Early archery season.</i> Beginning on the Saturday nearest September 15 and continuing through the Thursday immediately prior to the opening of the deer gun season described in par. (e).	One buck and one antlerless deer as authorized by the appropriate archery deer carcass tag and additional antlerless deer as authorized by antlerless permits issued under s. NR 10.104.
		Late archery season. Reopening on the day immediately after the deer gun season described in par. (e) 1. a. and b. and continuing through the second Wednesday following the Thanksgiving holiday.	One buck and one antlerless deer as authorized by the appropriate archery deer carcass tag and additional antlerless deer as authorized by antlerless permits issued under s. NR 10.104.
		Beginning on the second Thursday following the Thanksgiving holiday and continuing for 4 consecutive days.	One antlerless deer per antlerless deer permit issued under s. NR 10.104.
_		Beginning on the day immediately following the 4–day antlerless hunt above and continuing through the Sunday nearest January 6.	One buck and one antlerless deer as authorized by the appropriate archery deer carcass tag and additional antlerless deer as authorized by antlerless permits issued under s. NR 10.104.
2. a.	Federal properties. Badger army annunition plant in Sauk county, Fort McCoy military reservation in Monroe county and Volk Field military facility in Juneau county.	Bow season as established by military permit and approved by the department by August 1 annually.	Sex and type of deer is as specified on permit issued by military facility.
	The department does not issue deer hunting permits for the Badger as e facilities for a deer hunting permit and are limited to the type of		litary facilities. Hunters must apply directly
b.	Deer management unit 79 – Apostle Islands.	Archery season beginning on the Saturday nearest September 15 and continuing through September 30; and November 1 through the Sunday nearest January 6.	One deer per carcass tag as described under s. NR 10.104 (15) (a) and (b). Additional deer may be taken pursuant to s. NR 10.104 (15) (d).
3.	Metro Units Deer management units 1M, 59M, 60M, 64M and 77M.	Beginning on the Saturday nearest September 15 and continuing through the Thursday immediately prior to the opening of the deer gun season as described in par. (e).	One buck and one antlerless deer as authorized by the appropriate carcass tag and additional antlerless deer as authorized by antlerless permits issued under s. NR 10.104.
		Reopening on the Saturday immediately preceding the Thanksgiving holiday and continuing through the second Wednesday following the Thanksgiving holiday.	One buck and one antlerless deer as authorized by the appropriate carcass tag and additional antlerless deer as authorized by antlerless permits issued under s. NR 10.104.
		Beginning on the second Thursday following the Thanksgiving holiday and continuing for 4 consecutive days.	One antlerless deer per antlerless deer permit issued under s. NR 10.104.
		Beginning on the day immediately following the 4-day antlerless hunt above and continuing through January 31.	One buck and one antlerless deer as authorized by the appropriate carcass tag and additional antlerless deer as authorized by antlerless permits issued under s. NR 10.104.
4.	State parks and forests. No person may hunt deer with a bow or cr section. Portions of the properties listed may be posted closed to d Wyalusing, Wildcat Mountain, Council Grounds, Rib Mountain, J which authorizes access to the park.	eer hunting. Additionally, no person may hunt deer w	ith a bow or crossbow in Perrot, Peninsula,
a.	Loew Lake Unit – Kettle Moraine state forest (unit 77D), Buckhorn state park and the Plum Island portion of Grand Traverse Islands state park.	During the early and late archery seasons described in subd. 1.	One buck and one antlerless deer as authorized by the appropriate carcass tag and additional antlerless deer as authorized by antlerless permits issued under s. NR 10.104.
b.	The portion of Big Bay state park located on Madeline Island west of a north–south line beginning at the park entrance on Haines road, Mill Bluff state park and Rock Island state park.	Beginning on Oct. 15 and continuing for the remainder of the early archery season and the entire late archery season described in subd. 1.	One buck and one antlerless deer as authorized by the appropriate carcass tag and additional antlerless deer as authorized by antlerless permits issued under s. NR 10.104.
с.	The following state parks and trails: Elroy–Sparta, Council Grounds (52A), Hartman Creek, Interstate, Kinnickinnic, Wildcat Mountain (unit 72A), Rib Mountain (unit 57D), Harrington Beach (unit 69C), Kohler–Andrae (unit 77E), Willow River, Newport and Tuscobia–Park Falls.	During the late archery seasons described in subd. 1.	One buck and one antlerless deer as authorized by the appropriate carcass tag and additional antlerless deer as authorized by antlerless permits issued under s. NR 10.104.
d.	Brunet Island (unit 23A) state park.	During the late archery seasons described in subd. 1.	One antlerless deer as authorized by the appropriate carcass tag or one deer of either sex as authorized by deer permits issued under s. NR 10.104.
5.	October antlerless deer hunt All units statewide where the antlerless gun deer hunt described in par. (e) 1.e is in effect.	Archery season beginning on the Thursday nearest October 15 and continuing for 4 consecutive days.	One antlerless deer per antlerless deer permit issued under s. NR 10.104.

67

DEPARTMENT OF NATURAL RESOURCES

NR 10.01

Table (3) (Continued)

Kind	of animal and locality	Open season (all dates inclusive)	Limit
(es)	Muzzleloader deer season		
1.	Entire state, except for the areas described in subd. 2., par. (et), deer management units 1M, 59M, 60M, 64M, and 77M, and state parks.	Beginning on the Monday immediately following the Thanksgiving holiday and continuing for 10 consecutive days.	One buck deer and additional antlerless deer as authorized by antlerless deer permits issued under s. NR 10.104.
2.	Loew Lake Unit – Kettle Moraine state forest (unit 77D).	Beginning on the Monday immediately following the Thanksgiving holiday and continuing for 10 consecutive days. Muzzleloader deer hunting is limited to persons holding a permit which authorizes access to hunt deer in unit 77D issued by the department.	One buck deer and additional antlerless deer as authorized by antlerless deer permits issued under s. NR 10.104.
3.	Mill Bluff, Newport, Rock Island, and Straight Lake state parks.	Beginning on the Monday immediately following the Thanksgiving holiday and continuing for 10 consecutive days.	One buck deer and additional antlerless deer as authorized by antlerless deer permits issued under s. NR 10.104.
et)	Special disease control hunts.		
1.	Herd reduction zone. a. In the portions of deer management units included in the herd reduction zone established in s. NR 10.28 (3), except as established in subdivision paragraph b.	Archery hunt. An archery deer hunt beginning on the Saturday nearest September 15 and continuing through the last day of the late archery season in par. (em) 1.	One deer of either sex per unused deer carcass tag or permit described under s. NR 10.104 (11).
		<i>Early firearm hunt.</i> A firearm deer hunt beginning on the Thursday nearest October 20 and continuing for 4 consecutive days. Allowable types of guns are those authorized on the first day of the regular gun deer season under s. NR 10.01 (3) (e).	One deer of either sex per unused deer carcass tag or permit described under s. NR 10.104 (11).
		Late firearm hunt .A firearm deer hunt beginning on the Saturday immediately preceding the Thanksgiving holiday and continuing through the 3 rd Sunday following the Thanksgiving holiday. Allowable types of guns are those authorized on the first day of the regular gun deer season under s. NR 10.01 (3) (e).	One deer of either sex per unused deer carcass tag or permit described under s. NR 10.104 (11).
b.	Belmont Mound, Mirror Lake, Yellowstone, Rocky Arbor, Natural Bridge, Cadiz Springs, New Glarus Woods and Devil's Lake state parks.	Early firearm hunt. A firearm deer hunt beginning on the Thursday nearest October 20 and continuing for 4 consecutive days. Allowable types of firearms are those authorized on the first day of the regular gun deer season under s. NR 10.01 (3) (e). Legal hunting hours are the same as those established in s. NR 10.06 (5) except that hunting hours shall close at 12:00 p.m. daily.	One deer of either sex per unused deer carcass tag or permit described under s. NR 10.104 (11).
		Late firearm hunt. A firearm deer hunt beginning on the Saturday immediately preceding the Thanksgiving holiday and continuing through the 3 rd Sunday following the Thanksgiving holiday. Allowable types of guns are those authorized on the first day of the regular gun deer season in the surrounding county under s. NR 10.01 (3) (e).	One deer of either sex per unused deer carcass tag or permit described under s. NR 10.104 (11).
		Archery hunt. An archery deer hunt beginning on the Saturday immediately preceding the Thanksgiving holiday and continuing through the last day of the late archery season in par. (em) 1.	One deer of either sex per unused deer carcass tag or permit described under s. NR 10.104 (11).
2.	Disease eradication zone. a. In the CWD eradication zone as established in s. NR 10.28 (3), except as established in subdivision paragraph b.	Archery hunt. An archery hunt beginning on the Saturday nearest September 15 and continuing through the last day of the late archery season in par. (em) 1.	One deer of either sex per unused deer carcass tag or permit described under s. NR 10.104 (11).
		<i>Early firearm hunt.</i> A firearm deer hunt beginning on the Saturday preceding the early firearm hunt in subd. 1. a. and continuing for 9 consecutive days.	One deer of either sex per unused deer carcass tag or permit described under s. NR 10.104 (11).
		Late firearm hunt. A firearm deer hunt beginning on the Saturday immediately preceding the Thanksgiving holiday and continuing through the 3rd Sunday following the Thanksgiving holiday.	One deer of either sex per unused deer carcass tag or permit described under s. NR 10.104 (11).
) .	Blue Mound, Governor Dodge and Tower Hill state parks.	Early firearm hunt. A firearm deer hunt beginning on the Saturday preceding the early firearm hunt in subd. 1. a. and continuing for 9 consecutive days. Legal hunting hours are the same as those established in s. NR 10.06 (5) except that hunting hours will close at 12:00 p.m. daily.	One deer of either sex per unused deer carcass tag or permit described under s. NR 10.104 (11).
		<i>Late firearm hunt.</i> A firearm deer hunt beginning on the Saturday immediately preceding the Thanksgiving holiday and continuing through the 3 rd Sunday following the Thanksgiving holiday.	One deer of either sex per unused deer carcass tag or permit described under s. NR 10.104 (11).
		Archery hunt. An archery hunt beginning on the Saturday preceding the early firearm hunt in subd. 1. a. and continuing through the last day of the late archery season in par. (em) 1. Legal hunting hours are the same as those established in s. NR 10.06 (5) except that hunting hours will close at 12:00 p.m. daily during the first 9 days of this season.	One deer of either sex per unused deer carcass tag or permit described under s. NR 10.104 (11).

WISCONSIN ADMINISTRATIVE CODE

Table (3) (Continued)

	e (3) (Continued) of animal and locality	Open season (all dates inclusive)	Limit
	or animal and locality	Open season (an dates inclusive)	Linit
3.	reduction zone is at or above 15 deer per square r established in subdivision paragraphs. a. to d., the the archery or firearm hunts, with either a bow or a in that deer management unit or units. One antlerle	It estimates that the deer population in a deer management unit mile of deer range, and the department determines that a deer ma department may require that hunters shall first tag an antlerless o gun during any deer season or with an agricultural shooting perm ss deer is required to authorize harvest of one buck in that deer ma its, for each archery and gun deer license. Deer harvested as de	anagement unit or units meets any of the criteria deer in that deer management unit or units during it, before they may tag a buck with either weapor anagement unit or units, or in state parks with gur
a.	The harvest ratio of registered antlerless deer to a	antlered bucks is less than 2:1 for the prior year.	
b.	The estimated harvest rate of antlerless deer is le	ss than 30% for the prior year.	
c.	The CWD prevalence in tested adult deer in a dise reduction zone remains unchanged or increases of	ease eradication zone, or portion of a disease eradication zone or compared to previous years.	herd
d.	The estimated deer population reduction is less the	han 20% for the prior year.	
4.	The department may, upon making any of the find a. or 2. a.	ings in subd. 3. a. to d., add 7 days to the early firearm hunt in sub	bd. 1.
(ev)	Special youth gun deer hunt event.		
	another state or province, may hunt deer with a fire park units, deer management unit 48 and federal la or (et). The bag limit is one buck deer per valid gu 10.104 (8). Hunters shall be accompanied by an a apply. Blaze orange requirements under s. 29.301 youth hunters hunting in CWD zones identified i	e of 16 years of age who possess a certificate of accomplishme earm for 2 consecutive days beginning on the Saturday nearest Oc nds. Allowable types of firearms are those authorized on the first n deer carcass tag and additional antlerless deer per valid antlerles dult 18 years of age or older. One adult may not accompany mor (2), Stats., apply to all hunters on these days except waterfowh hu n s. NR 10.28 (3) or non-CWD earn-a-buck units when using leer in CWD zones as authorized by CWD tags under s. NR 10.	tober 8 in all deer management units, except state t day of the regular gun deer season under par. (e ss deer carcass tags issued under par. (ed) or s. NF e than 2 hunters and all other hunting regulations inters. Earn-a-buck requirements do not apply to their regular gun buck deer carcass tag. Youth
(ez)	Special deer herd control hunt.		
1.	procedures as described in this paragraph for any	n subd. 2., modify the deer hunting seasons and deer permit issue y deer management unit to reduce the deer population nearer to 10.104. Modifications to the deer season shall consist of:	
a.	and continuing for 4 consecutive days. Allowable deer season under par. (e) or (et). Antlerless deer n	use of bows and guns beginning on the Thursday nearest Octobe e types of guns are those authorized on the first day of the regular nay be tagged with the back tag issued with each deer license, a sp under s. 29.181, Stats. This subdivision paragraph does not appl i.	gun ecial
am.	Thanksgiving holiday and continuing through the hunt zone, as described in s. NR 10.28 (1), meeting types of guns are those authorized on the first day tagged with the carcass tag issued with each deer	use of bows and guns starting on the second Thursday following following Sunday. All deer management units in the December the findings listed under subd. 2. are included in this hunt. Allow of the regular gun deer season under par. (e). Antlerless deer ma ilcense, a special permit under subd. 1. b., or bonus permits is a does not apply to state parks and state park deer management u	deer vable vy be sued
b.		7, Stats., shall be issued free of charge at the rate of one permit conservation patron license. The permits may be used to hunt and e units specified under subd. 1.	
c.		ense is valid for taking and tagging a deer of either sex during the n the bow deer license is valid for only an antlerless deer during	
d.	under subd. 1. a. and am., is unlikely to reduce the established in s. NR 10.104 for the same deer mar tag an antlerless deer in that unit or units, or within archery or earn-a-buck firearm hunts, with either permit, before they may harvest a buck with eith authorize harvest of one buck in that unit or units these units, for each archery and gun deer license.	. 1. a. and am., the department determines a third season, as descr ne deer population to within 20% of the overwinter population nagement unit or units in the subsequent year, hunters shall harve the CWD eradication or herd reduction zone during the earn–a–I a bow or a gun during any deer season or with an agricultural shoc her weapon in that unit or units. One antlerless deer is require , or in state parks with gun deer seasons that are within or adjoi Deer harvested as described in this paragraph shall be transporte season shall continue to include the hunts specified in subd. 1. a.	goal st or buck oting sd to ning ed in
e.	unlikely to reduce the deer population to within 20	epartment determines a season as described in subd. 1. a. and an % of the overwinter population goal, established in s. NR 10.104 sequent year, hunters may only hunt deer in accordance with sub	l, for
2.	is unlikely the deer population for the deer manage goal established in s. NR 10.104 under the establis	ny modification for a deer management unit under subd. 1., find th ment unit will be reduced to within 20% of the overwinter popula hed deer hunting rules. In making this determination, the departr he deer population to goal to the deer harvest likely to occur under	ation ment
3.		all become effective upon issuance of an order and publication ir the order shall be provided to newspapers, legislators and hun	
4.	Areas specified under this paragraph exclude are	as described in par. (et) 1. a. and 2. a. and b.	
(f)	Fox, all species	-	
1.	North zone—All that part of Wisconsin north of st	ate highway 64 Beginning on the Saturday nearest October 17 continuing through February 15.	and None

North zone—All that part of Wisconsin north of state highway 64 Beginning on the Saturday nearest October 17 and continuing through February 15.
 South zone—All that part of Wisconsin south of state highway 64 Beginning on the Saturday nearest October 28 and continuing through February 15.
 Governor Dodge, Mill Bluff and Mirror Lake state parks. Nov. 1 – Dec. 15. None

69

DEPARTMENT OF NATURAL RESOURCES

NR 10.01

Table (3) (Continued)

Kind	of animal and locality	Open season (all dates inclusive)	Limit
(g)	Black bear (gun and bow seasons).		
1.	Those portions of bear management zones A, B and D as described in s. NR 10.30 where the use of dogs for bear hunting is authorized as described in s. NR 10.10 (1) (b).	With aid of dogs only, beginning on the first Wednesday following Labor Day and continuing for 28 consecutive days in odd-numbered years and beginning on the second Wednesday following Labor Day for 28 days in even-numbered years.	One adult bear per permit issued under s. NR 10.102.
		All methods not utilizing the aid of dogs, beginning on the first Wednesday following Labor Day and continuing for 28 consecutive days in even-numbered years and beginning on the second Wednesday following Labor Day for 28 days in odd-numbered years.	One adult bear per permit issued under s. NR 10.102.
2.	Those portions of bear management zones A, B, C and D as described in s. NR 10.30 where the use of dogs for bear hunting is prohibited as described in s. NR 10.10 (1) (b).	All methods not utilizing the aid of dogs, beginning on the first Wednesday following Labor Day and continuing for 35 consecutive days.	One adult bear per permit issued under s. NR 10.102.
(h)	Coyote		
1.	Hunting		
a.	Wolf management zone 1, as described in s. NR. 10.20.	All year except closed during the gun deer seasons as established under pars. (e), (es) and (ez).	None
b.	Governor Dodge, Mill Bluff and Mirror Lake state parks.	Nov. 1 – Dec. 15.	None
c.	Remainder of the state	All year	None
2.	Trapping		
a.	North zone—All that part of Wisconsin north of state highway 64	Concurrent with the fox season established in par. (f) 1.	None
b.	South zone—All that part of Wisconsin south of state highway 64	Concurrent with the fox season established in par. (f) 2.	None
(i)	Elk (gun and bow seasons).		
1.	Those portions of elk management zones A and B as described in s. NR 10.37.	Beginning on the second Thursday after Labor Day and continuing for 7 consecutive days, when the department determines that the total elk population estimate for zones A and B is at least 600 elk.	One bull elk or antlerless elk as authorized by antlerless elk tag in s. NR 10.111 (5) (c).
		Beginning the second Thursday in December and continuing for 9 consecutive days, when the department determines that the total elk population estimate for zones A and B is at least 200 elk.	

(4) FURBEARING ANIMALS. See Table (4).

Table	(4)		
Kind o	of animal and locality	Open season (all dates inclusive)	Limit
(a)	Muskrat trapping.		
1.	'North zone'—All that part of Wisconsin north of state highway 64	Beginning on the Saturday nearest October 17 and continuing through the last day of February.	None
2.	'South zone'—All that part of Wisconsin south of state highway 64 and east of the Burlington Northern railway, except as described in subds. 3. and 4.	Beginning on the Saturday nearest October 28 and continuing through the last day of February.	None
3.	'Winnebago zone'—All that part of Dodge county lying north of state highway 60, Fond du Lac, Outagamie, Waupaca, Waushara and Winnebago counties	Beginning on the Saturday nearest October 28 and continuing through March 15.	None
4.	'Mississippi River zone'—All that part of Buffalo, Crawford, Grant, LaCrosse, Trempealeau, and Vernon counties lying east of the Chippewa river and west of the Burlington Northern railway	Beginning on the second Monday in November or the day following the close of the open season for ducks as established under sub. (1) (b) 1., whichever occurs first, and continuing through the last day of February.	None
	cidental take of muskrats. During the closed season for muskrats, licen- rtions of the state open to beaver trapping as described in par. (c).	sed trappers may retain for salvage any muskrats tak	ten incidentally while trapping for beaver in
(c)	Beaver trapping.		
1.	Zone A as described in s. NR 10.35.	Beginning on the Saturday nearest November 4 and continuing through April 30.	None
2.	Zone B as described in s. NR 10.35.	Beginning on Saturday nearest November 4 and continuing through April 30.	None
3.	Zone C as described in s. NR 10.35.	Beginning on the Saturday nearest November 4 and continuing through March 31.	None

WISCONSIN ADMINISTRATIVE CODE

Table (4) (Continued)

 Otter trapping. North zone as described in s. NR 10.36 Central zone as described in s. NR 10.36 South zone as described in s. NR 10.36 South zone as described in s. NR 10.36 Fisher trapping. Management zone A—Deer management units 1, 2, 3, 4, 8, 9, 10, 11, 12, 15, 16, 17, 22, 78 and 79 as described in s. NR 10.28 Management zone B—Deer management units 6, 7, 13, 14, 18,19, 20, 23, 24, 25, 26, 28, 29A and 30 as described in s. NR 10.28 Management zone C—Deer management units 29B, 31, 32, 33, 34, 35, 36, 37 and 52 as described in s. NR 10.28 Management zone D—Deer management units 38, 39, 40, 41, 42, 43, 44, 45, 46, 47, 48, 49A, 49B, 50, 51A and 51B as described in s. NR 10.28 Management zone E—Deer management units 27, 53, 55, 56, 57, 57A, 57B, 57C, 58 and 59A as described in s. NR 10.28 Management zone F—Remainder of the state <i>Mink trapping.</i> 	 Beginning on the Saturday nearest November 4 and continuing through April 30. Beginning on the Saturday nearest November 4 and continuing through March 31. Beginning on the Saturday nearest November 4 and continuing through March 31. Beginning on the Saturday nearest October 17 and continuing through December 31. Beginning on the Saturday nearest October 17 and continuing through December 31. Beginning on the Saturday nearest October 17 and continuing through December 31. Beginning on the Saturday nearest October 17 and continuing through December 31. Beginning on the Saturday nearest October 17 and continuing through December 31. Beginning on the Saturday nearest October 17 and continuing through December 31. Beginning on the Saturday nearest October 17 and continuing through December 31. Beginning on the Saturday nearest October 17 and continuing through December 31. 	The possession limit corresponds to the number of pelt tags issued. The possession limit corresponds to the number of pelt tags issued. The possession limit corresponds to the number of pelt tags issued. The possession limit corresponds to the number of pelt tags issued. The possession limit corresponds to the number of pelt tags issued. The possession limit corresponds to the number of pelt tags issued. The possession limit corresponds to the number of pelt tags issued. The possession limit corresponds to the number of pelt tags issued. The possession limit corresponds to the number of pelt tags issued.
North zone as described in s. NR 10.36 Central zone as described in s. NR 10.36 South zone as described in s. NR 10.36 <i>Fisher trapping.</i> Management zone A—Deer management units 1, 2, 3, 4, 8, 9, 10, 11, 12, 15, 16, 17, 22, 78 and 79 as described in s. NR 10.28 Management zone B—Deer management units 6, 7, 13, 14, 18, 19, 20, 23, 24, 25, 26, 28, 29A and 30 as described in s. NR 10.28 Management zone C—Deer management units 29B, 31, 32, 33, 34, 35, 36, 37 and 52 as described in s. NR 10.28 Management zone D—Deer management units 38, 39, 40, 41, 42, 43, 44, 45, 46, 47, 48, 49A, 49B, 50, 51A and 51B as described in s. NR 10.28 Management zone E—Deer management units 27, 53, 55, 56, 57, 57A, 57B, 57C, 58 and 59A as described in s. NR 10.28 Management zone F—Remainder of the state	 and continuing through April 30. Beginning on the Saturday nearest November 4 and continuing through March 31. Beginning on the Saturday nearest November 4 and continuing through March 31. Beginning on the Saturday nearest October 17 and continuing through December 31. Beginning on the Saturday nearest October 17 and continuing through December 31. Beginning on the Saturday nearest October 17 and continuing through December 31. Beginning on the Saturday nearest October 17 and continuing through December 31. Beginning on the Saturday nearest October 17 and continuing through December 31. Beginning on the Saturday nearest October 17 and continuing through December 31. Beginning on the Saturday nearest October 17 and continuing through December 31. Beginning on the Saturday nearest October 17 and continuing through December 31. 	number of pelt tags issued. The possession limit corresponds to the number of pelt tags issued. The possession limit corresponds to the number of pelt tags issued. The possession limit corresponds to the number of pelt tags issued. The possession limit corresponds to the number of pelt tags issued. The possession limit corresponds to the number of pelt tags issued. The possession limit corresponds to the number of pelt tags issued.
South zone as described in s. NR 10.36 <i>Fisher trapping.</i> Management zone A—Deer management units 1, 2, 3, 4, 8, 9, 10, 11, 12, 15, 16, 17, 22, 78 and 79 as described in s. NR 10.28 Management zone B—Deer management units 6, 7, 13, 14, 18,19, 20, 23, 24, 25, 26, 28, 29A and 30 as described in s. NR 10.28 Management zone C—Deer management units 29B, 31, 32, 33, 34, 35, 36, 37 and 52 as described in s. NR 10.28 Management zone D—Deer management units 38, 39, 40, 41, 42, 43, 44, 45, 46, 47, 48, 49A, 49B, 50, 51A and 51B as described in s. NR 10.28 Management zone E—Deer management units 27, 53, 55, 56, 57, 57A, 57B, 57C, 58 and 59A as described in s. NR 10.28 Management zone F—Remainder of the state	 and continuing through March 31. Beginning on the Saturday nearest November 4 and continuing through March 31. Beginning on the Saturday nearest October 17 and continuing through December 31. Beginning on the Saturday nearest October 17 and continuing through December 31. Beginning on the Saturday nearest October 17 and continuing through December 31. Beginning on the Saturday nearest October 17 and continuing through December 31. Beginning on the Saturday nearest October 17 and continuing through December 31. Beginning on the Saturday nearest October 17 and continuing through December 31. Beginning on the Saturday nearest October 17 and continuing through December 31. Beginning on the Saturday nearest October 17 and continuing through December 31. Beginning on the Saturday nearest October 17 and continuing through December 31. 	number of pelt tags issued. The possession limit corresponds to the number of pelt tags issued. The possession limit corresponds to the number of pelt tags issued. The possession limit corresponds to the number of pelt tags issued. The possession limit corresponds to the number of pelt tags issued. The possession limit corresponds to the number of pelt tags issued. The possession limit corresponds to the number of pelt tags issued.
<i>Fisher trapping.</i> Management zone A—Deer management units 1, 2, 3, 4, 8, 9, 10, 11, 12, 15, 16, 17, 22, 78 and 79 as described in s. NR 10.28 Management zone B—Deer management units 6, 7, 13, 14, 18,19, 20, 23, 24, 25, 26, 28, 29A and 30 as described in s. NR 10.28 Management zone C—Deer management units 29B, 31, 32, 33, 34, 35, 36, 37 and 52 as described in s. NR 10.28 Management zone D—Deer management units 38, 39, 40, 41, 42, 43, 44, 45, 46, 47, 48, 49A, 49B, 50, 51A and 51B as described in s. NR 10.28 Management zone E—Deer management units 27, 53, 55, 56, 57, 57A, 57B, 57C, 58 and 59A as described in s. NR 10.28 Management zone F—Remainder of the state	 and continuing through March 31. Beginning on the Saturday nearest October 17 and continuing through December 31. Beginning on the Saturday nearest October 17 and continuing through December 31. Beginning on the Saturday nearest October 17 and continuing through December 31. Beginning on the Saturday nearest October 17 and continuing through December 31. Beginning on the Saturday nearest October 17 and continuing through December 31. Beginning on the Saturday nearest October 17 and continuing through December 31. Beginning on the Saturday nearest October 17 and continuing through December 31. 	number of pelt tags issued. The possession limit corresponds to the number of pelt tags issued. The possession limit corresponds to the number of pelt tags issued. The possession limit corresponds to the number of pelt tags issued. The possession limit corresponds to the number of pelt tags issued.
Management zone A—Deer management units 1, 2, 3, 4, 8, 9, 10, 11, 12, 15, 16, 17, 22, 78 and 79 as described in s. NR 10.28 Management zone B—Deer management units 6, 7, 13, 14, 18, 19, 20, 23, 24, 25, 26, 28, 29A and 30 as described in s. NR 10.28 Management zone C—Deer management units 29B, 31, 32, 33, 34, 35, 36, 37 and 52 as described in s. NR 10.28 Management zone D—Deer management units 38, 39, 40, 41, 42, 43, 44, 45, 46, 47, 48, 49A, 49B, 50, 51A and 51B as described in s. NR 10.28 Management zone E—Deer management units 27, 53, 55, 56, 57, 57A, 57B, 57C, 58 and 59A as described in s. NR 10.28 Management zone F—Remainder of the state	 and continuing through December 31. Beginning on the Saturday nearest October 17 and continuing through December 31. Beginning on the Saturday nearest October 17 and continuing through December 31. Beginning on the Saturday nearest October 17 and continuing through December 31. Beginning on the Saturday nearest October 17 and continuing through December 31. Beginning on the Saturday nearest October 17 and continuing through December 31. Beginning on the Saturday nearest October 17 and continuing through December 31. 	number of pelt tags issued. The possession limit corresponds to the number of pelt tags issued. The possession limit corresponds to the number of pelt tags issued. The possession limit corresponds to the number of pelt tags issued.
 11, 12, 15, 16, 17, 22, 78 and 79 as described in s. NR 10.28 Management zone B—Deer management units 6, 7, 13, 14, 18,19, 20, 23, 24, 25, 26, 28, 29A and 30 as described in s. NR 10.28 Management zone C—Deer management units 29B, 31, 32, 33, 34, 35, 36, 37 and 52 as described in s. NR 10.28 Management zone D—Deer management units 38, 39, 40, 41, 42, 43, 44, 45, 46, 47, 48, 49A, 49B, 50, 51A and 51B as described in s. NR 10.28 Management zone E—Deer management units 27, 53, 55, 56, 57, 57A, 57B, 57C, 58 and 59A as described in s. NR 10.28 Management zone F—Remainder of the state 	 and continuing through December 31. Beginning on the Saturday nearest October 17 and continuing through December 31. Beginning on the Saturday nearest October 17 and continuing through December 31. Beginning on the Saturday nearest October 17 and continuing through December 31. Beginning on the Saturday nearest October 17 and continuing through December 31. Beginning on the Saturday nearest October 17 and continuing through December 31. Beginning on the Saturday nearest October 17 and continuing through December 31. 	number of pelt tags issued. The possession limit corresponds to the number of pelt tags issued. The possession limit corresponds to the number of pelt tags issued. The possession limit corresponds to the number of pelt tags issued.
 20, 23, 24, 25, 26, 28, 29A and 30 as described in s. NR 10.28 Management zone C—Deer management units 29B, 31, 32, 33, 34, 35, 36, 37 and 52 as described in s. NR 10.28 Management zone D—Deer management units 38, 39, 40, 41, 42, 43, 44, 45, 46, 47, 48, 49A, 49B, 50, 51A and 51B as described in s. NR 10.28 Management zone E—Deer management units 27, 53, 55, 56, 57, 57A, 57B, 57C, 58 and 59A as described in s. NR 10.28 Management zone F—Remainder of the state 	 and continuing through December 31. Beginning on the Saturday nearest October 17 and continuing through December 31. Beginning on the Saturday nearest October 17 and continuing through December 31. Beginning on the Saturday nearest October 17 and continuing through December 31. Beginning on the Saturday nearest October 17 and continuing through December 31. 	number of pelt tags issued. The possession limit corresponds to the number of pelt tags issued. The possession limit corresponds to the number of pelt tags issued. The possession limit corresponds to the number of pelt tags issued.
 35, 36, 37 and 52 as described in s. NR 10.28 Management zone D—Deer management units 38, 39, 40, 41, 42, 43, 44, 45, 46, 47, 48, 49A, 49B, 50, 51A and 51B as described in s. NR 10.28 Management zone E—Deer management units 27, 53, 55, 56, 57, 57A, 57B, 57C, 58 and 59A as described in s. NR 10.28 Management zone F—Remainder of the state 	 and continuing through December 31. Beginning on the Saturday nearest October 17 and continuing through December 31. Beginning on the Saturday nearest October 17 and continuing through December 31. Beginning on the Saturday nearest October 17 	number of pelt tags issued. The possession limit corresponds to the number of pelt tags issued. The possession limit corresponds to the number of pelt tags issued.
43, 44, 45, 46, 47, 48, 49A, 49B, 50, 51A and 51B as described in s. NR 10.28 Management zone E—Deer management units 27, 53, 55, 56, 57, 57A, 57B, 57C, 58 and 59A as described in s. NR 10.28 Management zone F—Remainder of the state	and continuing through December 31. Beginning on the Saturday nearest October 17 and continuing through December 31. Beginning on the Saturday nearest October 17	number of pelt tags issued. The possession limit corresponds to the number of pelt tags issued.
57A, 57B, 57C, 58 and 59A as described in s. NR 10.28 Management zone F—Remainder of the state	and continuing through December 31. Beginning on the Saturday nearest October 17	number of pelt tags issued.
-		The passage in limit corresponds to the
Mink trapping.	6 6	number of pelt tags issued.
'North zone' - All that part of Wisconsin north of state highway 64	Beginning on the Saturday nearest October 17 and continuing through the last day in February.	None
South zone' – All that part of Wisconsin south of state highway 64 and east of the Burlington Northern railway, except as described in subds. 3. and 4.	Beginning on the Saturday nearest October 28 and continuing through the last day in February.	None
"Winnebago zone" – All that part of Dodge county lying north of state highway 60, Fond du Lac, Outagamie, Waupaca, Waushara and Winnebago counties	Beginning on the Saturday nearest October 28 and continuing through March 15.	None
'Mississippi River zone' – All that part of Buffalo, Crawford, Grant, LaCrosse, Trempealeau, and Vernon counties lying east of the Chippewa river and west of the Burlington Northern railway	Beginning on the second Monday in November or the day following the close of the open season for ducks as established under sub. (1) (b) 1., whichever occurs first, and continuing through the last day in February.	None
history of s. NR 10.01 from 12-1-73 through 7-31-85 see the histor	-73 see the history note following s. NR 10.01 pu ory note following s. NR 10.01 published in the Jul	
h. (1) (v) eff $9-1-00$; r. and recr. (1) (b), (c), (g) 1. a. to k., (g) 2., 3., (01; CR 01-006; am. (1) (g) 1. m., Register August 2001 No. 548, eff ff. 11-18-00; Register, September, 2000, No. 537; emerg. r. and recr am. (1) (g) 1. h., (2) (f) 3., (3) (e) 1. d., 2., 3. c., (es), Register Octobe b), (g) 1. a. to k. and n., 2. a. to k., 3. a. to k., (u) 1. and 2. and cr. (1 (es), and (h) 1. a. and cr. (3) (ev) and (ez), Register January 2002 No (e) 3. cm., cr. (3) (et) and (ez) 3., eff. 7–3–02; CR 00–154; am. (3) (er)2. and (f) 2.; CR 02–018; am. (3) (ev), cr. (3) (ez) 3. Register Septer (j) 2. and (f) 2.; CR 02–018; am. (3) (ev), cr. (3) (ez) 3. Register Septer (j) 2. and (f) 2.; CR 02–018; am. (3) (ev), cr. (3) (ez) 2. (intro.), (ez) 1 (a. to k., 2. a. to k., 3. a. to k., (u) 1. and 2., cr. (1) (dm), r. (1) (g) 1. (4, (3) (bt), (c) 2. b., (f) 3. and (h) 1. b., am. (2) (c) 1. a., r. and recr. (2) 2003 No. 566, eff. 3–1–03; CR 03–015; am. (3) (e) 2. (intro.), (ez) 1 (u) 1. and z., r. (1) (d) and (dm), am. (1) (v), eff. 8–29–2003; CR 0 August 2003 No. 572, eff. 9–1–03; CR 03–018; am. (3) (e) 6. (intro. eff. 1–1–04, except (4) eff. 4–1–04; CR 03–018; am. (3) (e) 6. (intro. eff. 12–1–03; CR 04–020; am. (3) (e) 3. b. and c., (et) 1. a. and cca and m., (2) (f) 2. (3). (e) 3. c. d., e., (em) 1., (es) 1., (4) (a) 1., (c) 1., September 2004 No. 585, eff. 4–1–05; except (3) (e) 3. g. eff. 11–1–04 and recr. (1) (b), (g) 1., 2. a. to k., 3. a. to k., and (u), am. (1) (v), eff. 8 40ril 2006 No. 604, eff. 5–1–05; CR 04–022; am. (2) (f) 4. Register April 596, eff. 9–1–05; CR 05–017; am. (3) (e) 3. d. Register October 20 –31–05; CR 05–057; r. and recr. (1) (b), (g) 1., 2. a. to k., 3. a. to k. 40, and (em) 4. and 5., am. (3) (em) 3. and (es) 1. and (ev), renum. (3) (e) August 2006 No. 608, eff. 5–1–06; CR 05–102; am. (2) (a) 4., (c) 1. b., 606, eff. 7–1–66; CR 05–086; r. and recr. (3) (e) 1., 2., and 3., and (a) 40 (and (em) 4. and 5., am. (3) (em) 3. and (es) 1. and (ev), renum. (3) (e) 41 (u), cr. (1) (g) 4., am. (1) (v)	u) 1. and 2., cr. (1) (g) 1. n., 2. n. and 3. n. and am. : 9–1–01; r. (1) (g) 1. d., (g) 2. d. and 3. d., cr. (1) ((1) (b), (g) 1. a. to k., 2.a. to b., 3. a. to e., cr. 1. an er 2001 No. 550, all eff. 4–1–02 except for (2) (f) .) (d), Register November 2001 No. 551, eff. 12–1), 553, eff. 2–1–02; emerg. am. (3) (e) 1. intro., 3. a m) 1. (ez) 1. c., d. and e., cr. (3) (ez) 1. am., Register mber 2002 No. 561, eff. 10–1–02 except (2) (c) 2. c n., am. (1) (v) Register December 2002 No. 564, e (e), (g), (3) (a) and (c) 1., renum. (3) (c) 2. b. and (h . a. and d. Register July 2003 No. 571, eff. 8–1–03 –016: am. (3) (e) 1. (intro.), 3. a., 6. (intro.) and a) and a., (es) 1., (4) (a) 2. and (e) 2., cr. (3) (i), r. (c g) 1., 2. a. to k., 3. a. to k., (u) 1. and 2., r. (1) (d) and d. 2. and 3., (r. (3) (e) 3. cm. Register August 2004 2. and 3., (d), (dm), (e) 1., 2., 4., and 5., renum. (i) ; CR 04–046: am. (2) (c) 8., (3) (ez) 1. a. and d. Reg =31–04; CR 04–059: r. and recr. (1) (b), (g) 1., 2. a. 2005 No. 592, eff. 2–1–05; CR 05–016: am. (3) (et 05 No. 598, eff. 2–1–06; emerg. r. and recr. (1) (b) nd (u), am. (1) (v) Register June 2006 No. 603 s) 3. to be 2. and am. Register June 2006 No. 6(3) s) 3. to be 2. and am. Register June 2006 No. 6(3) s) 3. to be 2. and am. Register June 2006 No. 6(3) s) 3. to be 2. and am. Register June 2006 No. 6(3) s) 3. to be 2. and am. Register June 2006 No. 6(3) s) 3. to be 2. and am. Register June 2006 No. 6(3) s) 3. to be 2. and am. Register June 2006 No. 6(3) s) 3. to be 2. and am. Register June 2006 No. 6(3) s) 3. to be 2. and am. Register June 2006 No. 6(3) s) 3. to be 2. and am. Register June 2006 No. 6(3) s) 3. to be 2. and am. Register June 2006 No. 6(3) s) 3. to be 2. and am. Register June 2006 No. 6(3) s) 3. to be 2. and am. Register June 2006 No. 6(3) s) 3. to be 2. and am. Register June 2006 No. 6(3) s) 3. to be 2. and am. Register June 2006 No. 6(3) s) 3. to be 2. and am. Register June 2006 No. 6(3) s) 3. to be 2. and am. Register Ju	(1) (v), Register, December, 2000, No. 540, h), r. and recr. (3) (h) 1. a., eff. 5–1–01; cm 3. which is eff. 11–1–01; CR 01–066: r. and –01; CR 00–154: r. and recr. (3) (e) 6., am. a., c. and d., 6. a., (em) 1. and 3., (es) 1. and July 2002 No. 559, eff. 8–1–02; CR 02–017: eff. 1–5–03; CR 02–075: r. and recr. (1) (b), eff. 1–1–03; CR 02–089: cr. (2) (a) 4., (c) 1.)) 1. b. to be (3) (c) 2. d. and (h) 1. c. Register 5; emerg. r. and recr. (1) (b), (g) 1. 2. a. to k., ., (em) 1. and 3., (es) 1. and (ex), cr. (3) (et) 4) (a) 5. and (e) 5. Register November 2003 4 (dm), am. (1) (v) Register August (g) 1., 2. a. to k., 3. a. to k. and (u), am. (1) 30, (e) 3. cm, cr. (3) (e) 3. cr. f., g. and (es), ister September 2004 No. 585, eff. 10–1–04; to k., 3. a. to k., and (u), am. (1) (v) Register) 1. a., c., 2., 3. and (ez) 1. d. Register August (g) 1., 2. a. to k., 3. a. to k. and (u), am. (1) 00, eff. 1–1–06; CR 05–083: cr. (3) (e) 2. h. a. and 2. b., (f) 3., and (h) 1. b. Register June (e) 5. and 6. to be 4. and 5. and arm, cr. (3) eff. 7–1–06; CR 06–013: r. and recr. (3) (et) –06; CR 06–074: r. and recr. (1) (b), (c), (g) (g) 2., (3) (e) 1. b., 2. (intro.) and a., r. (2) (a) (e) 1. d., r. and recr. (3) (em) 1., cr. (3) (es) ptember 2007 No. 621, eff. 2–1–08, except
· as · sa · IO IIO JIO JIO JIO JIO JIO JIO JIO JIO	North zone' – All that part of Wisconsin north of state highway 64 South zone' – All that part of Wisconsin south of state highway 64 und east of the Burlington Northern railway, except as described in ubds. 3. and 4. Winnebago zone' – All that part of Dodge county lying north of tate highway 60, Fond du Lac, Outagamie, Waupaca, Waushara und Winnebago counties Mississippi River zone' – All that part of Buffalo, Crawford, Grant, .acCrosse, Trempealeau, and Vernon counties lying east of the Chippewa river and west of the Burlington Northern railway For a complete history of s. NR 10.01 from 1–2–56 through 11–30 history of s. NR 10.01 from 12–1–73 through 7–31–85 see the histo 11 from 8–1–85 through 5–31–2000 see the history note following y: 1–2–56; cr. (3) (e) 3. e., Register, May, 2000, No. 533, eff. 6–1–4 (1) (v) eff 9–1–00; r. and recr. (1) (b), (c), (g) 1. a. to k., (g) 2, 3, 1, (1) (g) eff 9–1–00; r. and recr. (1) (b), (c), (g) 1. a. to k., (g) 2, 3, 1, (1) (g) 1. h., (2) (f) 3, (3) (e) 1. d., 2, 3, c., (es), Register Octob b), (g) 1. a. to k. and n., 2. a. to k., 3. a. to k., (u) 1. and 2. and cr. (1 es), and (h) 1. a. and cr. (3) (ev) and (ez), Register January 2002 NG (e) 3. cm., cr. (3) (et) and (ez) 3. eff. 7–3–02; CR 00–154: am. (3) (er) 2. and (f) 2.; CR 02–018: am. (3) (ev), cr. (3) (ez) 3. Register Septe a. to k., 2. a. to k., 3. a. to k., (u) 1. and 2., cr. (1) (dm), r. (1) (g) 1. 4., (3) (b), (c) 2. b., (f) 3. and (h) 1. b., am. (2) (c) 1. a., r. and recr. (2) 2003 No. 566, eff. 3–1–03; CR 03–015: am. (3) (e) 2. (intro.), (ez) 1 (u) 1. and z., r. (1) (d) and (dm), am. (1) (v), eff. 8–29–2003; CR 0 2004 No. 586, eff. 4–1–04; CR 03–051: r. and recr. (1) (b), (g) ff. 12–1–03; CR 04–020: am. (3) (e) 3. b. and c., (e) 1. a. and c. a nd m., (2) (f) 2. (3), (c) 3. c., (d) – 4092; am. (2) (f) 4. Register April 506, eff. 9–1–05; CR 05–017: am. (3) (e) 3. d. Register October 20 31–05; CR 05–057: r. and recr. (1) (b), (g) 1., 2. a. to k., 3. a. to k. 31–05; CR 05–057: r. and recr. (1) (b), (g) 1., 2. a.	Mink trapping. North zone' – All that part of Wisconsin north of state highway 64 Beginning on the Saturday nearest October 17 and continuing through the last day in February. South zone' – All that part of Wisconsin south of state highway 64 and east of the Burlington Northern railway, except as described in subs. 3. and 4. Beginning on the Saturday nearest October 28 and continuing through the last day in February. Winnebago zone' – All that part of Dodge county lying north of Wisconsins way 60, Fond du Lac, Outagamie, Waupaca, Waushara ind Winnebago counties Beginning on the Saturday nearest October 28 and continuing through March 15. Mississipipi River zone' – All that part of Buffalo, Crawford, Grant, aCrosse, Trempealeau, and Vernon counties lying east of the Chippewa river and west of the Burlington Northern railway Beginning on the second Monday in November or the day following the close of the open season for ducks as established under sub. (1) (b) 1, whichever occurs first, and continuing through

NR 10.02 Protected wild animals. The following wild animals are designated protected. No person may take, attempt to take, transport or possess any protected wild animal at any time unless expressly authorized by the department.

(1) (a) Except as provided in par. (b), cougar, Canada lynx, badger, moose, gray wolf, wolverine and flying squirrel.

(b) On private land, the landowner, lessee or occupant of the land may shoot and kill any gray wolf in the act of killing, wounding or biting a domestic animal. Shootings shall be reported within 24 hours to a department conservation warden. The carcass of the wolf shall be turned over to the department.

(2) Endangered or threatened species listed in ch. NR 27.

(3) Albino or white deer which are white except for the hooves, tarsal glands, head or parts of the head.

(4) Woodchuck except as provided in s. 29.337, Stats.

(5) Prairie chicken, Canada spruce grouse (spruce hen), swans, cranes, bitterns, plovers, kingfishers, cormorants, herons, sandpipers and grebes.

(6) Eagles, hawks, falcons, and owls except as provided in ch. NR 18.

(7) Hen pheasants except as expressly provided in this chapter, or in ch. 29 or 169, Stats.

(8) Any other wild bird not specified in this chapter.

(9) Timber rattlesnake, except that a timber rattlesnake may be killed in emergency situations involving an immediate threat to human life or domestic animals. It is requested that each person who kills a rattlesnake under this provision provide to the department no later than 48 hours after the kill, not to include Saturdays, Sundays and holidays, factual information related to the kill including the location, date of the kill and the name and address of the person who killed it.

Note: Possession of the timber rattlesnake or any part lawfully taken in Wisconsin prior to April 1, 1998, lawfully purchased or lawfully taken outside the state of Wisconsin is not prohibited by this section, but the person possessing it has an obligation under s. 29.971, Stats., to prove such facts.

Note: The department's conservation program for the timber rattlesnake, under s. 29.039 (1), Stats., includes a department response and assistance element for occupants or owners of land, or other persons, requesting assistance because of the pres-ence of rattlesnakes. In addition, upon complaint, the department may, under s. 29.885, Stats., investigate and authorize removal, relocation or destruction if the species constitutes a nuisance. Requests for assistance, or complaints, should be directed to the Bureau of Endangered Resources, Department of Natural Resources, P.O. Box 7921, Madison, WI 53707, telephone 1–888–74SNAKE.

(10) Bullsnakes Pituophis melanoleucus sayi, black rat snakes Elaphe obsoleta and the racer snakes Coluber constrictor.

History: 1-2-56; am. (2), Register, August, 1956, No. 8, eff. 9-1-56; am. (1), Register, August, 1957, No. 20, eff. 9-1-57; am. (1) and (2), Register, August, 1958, No. 32, eff. 9-1-58; am. (1) emerg. eff. 9-20-58; am. (1), Register, August, 1958, No. 44, eff. 9-1-59; am. (2), cr. (3), Register, September, 1965, No. 117, eff. 10-1-65; am. (2), Register, March, 1966, No. 123, eff. 4-1-66; am. (1), Register, August, 1970, No. 174, eff. 7-1-70; am. (1), Register, September, 1972, No. 201, eff. 10-1-67; (2), Register, March, 1966, No. 123, eff. 4-1-78; and rear Paqieter, August, 1967, No. 140, eff. 9-1-67; renum. to be NR 10.02; am. (2), Register, June, 1970, No. 174, eff. 7-1-70; am. (1), Register, September, 1972, No. 201, eff. 1970, No. 174, eff. 7–1–70; am. (1), Register, September, 1972, No. 201, eff. 10–1–72; r. (3), Register, December, 1977, No. 264, eff. 1–1–78; r. and recr. Register, August, 1979, No. 284, eff. 9–1–79; am. (1), Register, September, 1983, No. 333, eff. 10–1–83; am. (1), Register, July, 1985, No. 355, eff. 8–1–85; cr. (intro.) Register, September, 1985, No. 357, eff. 10–1–85; r. and recr. (3), Register, August, 1996, No. 488, eff. 9–1–96; cr. (9), Register, March, 1998, No. 507, eff. 4–1–98; am. (1), Regis-ter, September, 1998, No. 513, eff. 10–1–98; cr. (10), Register, May, 2000, No. 533, eff. 6–1–00; am. (5), Register, September, 2000, No. 537, eff. 5–1–01; CR 03–018: am. (1) Register November 2003 No. 575, eff. 1–1–04; CR 03–081: am. (1) Register July 2004 No. 583, eff. 8–1–04; CR 05–017: m. (1) to be (1) (a) and am, cr. (1) (b) Register October 2005 No. 508, eff. 11–1–05; CR 05–031: am. (3) and (7) Register Register October 2005 No. 598, eff. 11–1–05; CR 05–031: am. (3) and (7) Register October 2005 No. 598, eff. 11–1–05.

NR 10.04 Unprotected wild animals. The following wild animals are designated unprotected. No closed season, bag limit, size limit or possession limit applies to these animals.

(1) Opossum, skunk and weasel.

(2) Starlings, English sparrows, coturnix quail and chukar partridge.

(3) Any other wild animal not specified in this chapter.

Note: Persons taking unprotected animals must possess a hunting or trapping

Note: Persons taking unprotected animals must possess a hunting or trapping license and comply with all method of taking requirements of this chapter unless oth-erwise authorized by the department in writing or exempted under ch. NR 12. **History:** 1–2–56; am. (1) Register, August, 1957, No. 20, eff. 9–1–57; am. (2), Register, Juagust, 1958, No. 32, eff. 9–1–58; renum. to be NR 10.04; am. (1) and (2), Register, June, 1970, No. 174, eff. 7–1–70; am. (1), Register, August, 1972, No. 200, eff. 9–1–72; r. and recr. Register, No. 251, eff. 12–1–76; r. and recr. Register, August, 1970 No. 284 eff. 9–1–70; or (1), Register October, 1980 NG 208 eff. 11–1. 80: 1979, No. 284, eff. 9–1–79; am. (1), Register, October, 1980, No. 298, eff. 11–1–80; cr. (intro.), Register, September, 1985, No. 357, eff. 10–1–85.

NR 10.05 Highways. (1) GENERAL HUNTING. No person may hunt within 50 feet of a roadway's center except as provided in s. 167.31, Stats.

Note: The exceptions provided in s. 167.31 (4) (e), Stats., allow any person who is legally hunting small game with a muzzle–loading firearm or shotgun loaded with shotshells containing shot size BB or smaller, to hunt within 50 feet of the roadway's center, if the roadway is surfaced with anything other than concrete or blacktop. Additionally, Class A and B disabled hunting permit holders may also hunt within 50 feet of certain roadways under conditions listed in s. 167.31 (4) (cg), Stats.

(2) WATERFOWL AND COOT HUNTING. No person may hunt waterfowl or coot from any public roads or railroads including the respective rights-of-way along or within the area described as the Horicon zone in s. NR 10.31 (3).

History: 1-2-56; am. (1) and (2), Register, August, 1956, No. 8, eff. 9-1-56; am. (1) and (2), Register, August, 1957, No. 20, eff. 9–1–57; r. (1) and (2) and recr. (1), Register, August, 1958, No. 32, eff. 9–1–58; cr. (2), Register, September, 1960, No. 57, eff. 10-1-60; cr. (3), Register, August, 1963, No. 92, eff. 9-1-63; r. and recr. (2), Register, September, 1966, No. 129, eff. 10–1–66; emerg. am. (2), eff. 9–1–67; emerg. am. (2), eff. 9–30–68; emerg. am. (2), eff. 8–30–69; am. (2), Register, November, 1969, No. 167, eff. 12–1–69; renum. to be NR 10.05; cr. (4) and (5), Register, June, 1970, No. 174, eff. 7–1–70; emerg. am. (2), eff. 9–19–73; emerg. am. (2), eff. 9–24–75; am. (2), Register, May, 1976, No. 245, eff. 6–1–76; r. and recr. (1) am. (2) and r. (3), (4) and (5), Register, May, 1977, No. 257, eff. 6–1–77; am. (2), Register, February, 1978, No. 266, eff. 3–1–78; am. (1), Register, September, 1979, No. 285, eff. 10–1–79; am. (2), Register, July, 1989, No. 403, eff. 8–1–89; am. (2), Register, August, 1994, No. 464, eff. 9–1–94.

NR 10.06 Hunting hours. (1) GENERAL HUNTING. All hunting hours, when specified in this chapter, mean Central Standard Time, and the daily opening (a.m.) and closing (p.m.) hours listed shall apply to the entire state.

(2) HUNTING ZONES. (a) *General*. Two general hunting hour areas are established as follows: Northern area: all of the following counties and all counties north of them; Pierce, Dunn, Eau Claire, Clark, Marathon, Shawano, Oconto and Door. Southern area: remainder of state. In addition, the following zones are established across the northern and southern areas: Zone

A—all that part of the state lying east of 88°–00F longitude. B-all that part of the state lying between 88°-00F and 89°-00F long.

-all that part of the state lying between 89°-00F and 90°-00F long.

D-all that part of the state lying between 90°-00F and 91°-00F long.

E—all that part of the state lying between 91°-00F and 92°-00F long.

-all that part of the state lying west of 92°-00F longitude. F-

(b) General prohibition. Except as provided in subs. (6), (7) and (8), no person may hunt or shoot any game species on which an open season is prescribed on any day during the open season before the a.m. times or after the p.m. times established in sub. (5).

5) HUNTING HOURS. Hunting hours for bear, bow deer, deer with firearms, elk and small game are 30 minutes before sunrise through 20 minutes after sunset. Hunting hours for migratory game birds are 30 minutes before sunrise to sunset. All waterfowl hunting starts at 12:00 noon on the first day of the duck hunting season established in s. NR 10.01 (1) (b). The department shall establish the specific opening and closing times annually in the hunting regulations pamphlets. Opening and closing times for zone A southern and northern areas shall be based on astronomical data collected by the U.S. naval observatory, Washington D.C., 20392-5420 for Sheboygan, Wisconsin and Powers, Michigan, respectively. The hunting hours for the other zones shall be obtained by adding minutes to the Zone A a.m. and p.m. columns as follows:

Zone	Adjustment
В	Add 4 minutes
С	Add 8 minutes
D	Add 12 minutes
Е	Add 16 minutes
F	Add 20 minutes

(6) PHEASANT HUNTING. Except as provided in this subsection, pheasant hunting hours are those hunting hours established for small game in sub. (5). Pheasant hunting hours shall close at 2:00 p.m. daily within the posted boundaries of the following state wildlife areas beginning the third day of the pheasant hunting season established in s. NR 10.01 (2) (c) and continuing through November 3.

- (a) Allenton (Washington county)
- (b) Brooklyn (Dane and Green counties)
- (c) C.D. "Buzz" Besadny (Kewaunee county)
- (d) Dunnville (Dunn county)

- (e) Eldorado Marsh (Fond du Lac county)
- (f) Goose Lake (Dane county)
- (g) Grand River (Green Lake and Marquette counties)
- (h) Holland (Brown county)
- (i) Horicon (Dodge county)
- (j) Jackson Marsh (Washington county)
- (k) Killsnake (Calumet and Manitowoc counties)
- (L) Mazomanie (Dane county)
- (m) Mud Lake (Columbia county)
- (n) Mud Lake (Dodge county)
- (o) New Munster (Kenosha county)
- (p) Nichols Creek (Sheboygan county)
- (q) Pine Island (Columbia and Sauk counties)
- (r) Scuppernong (Waukesha county)
- (s) Theresa (Dodge and Washington counties)
- (t) Tichigan (Racine county)
- (u) Vernon (Waukesha county)
- (v) White River (Green Lake and Marquette counties)
- (7) WILD TURKEY HUNTING. The hunting hours for pursuing wild turkeys shall be the same as the hours established in sub. (5) except that spring season hunting hours shall close at sunset daily.

(8) EXCEPTIONS. There are no hunting hour restrictions for pursuing coyote, fox, raccoon and all wild animals for which no closed season is established except as follows:

(a) *Bow bear, deer and elk seasons.* Hunting hours established in sub. (5) shall apply to archers pursuing any species during the bow bear season established in s. NR 10.01 (3) (g), during the bow deer season established in s. NR 10.01 (3) (em), the archery hunts established in s. NR 10.01 (3) (et) and during the elk season established in s. NR 10.01 (3) (i).

(b) *Gun deer season.* Hunting hours established in sub. (5) shall apply statewide to bow and gun hunters pursuing any species, except migratory game birds listed in s. NR 10.01 (1), during the dates established in s. NR 10.01 (3) (e) 1.

Note: The deer hunting with firearms hours do not apply to persons hunting coyote, fox, raccoon or other wild animals for which no closed season has been established during the muzzle–loader season, an extended gun deer season or the extended gun season dates following the 9–day deer gun season in a metro deer management unit.

History: 1–2–56; am. (2); cr. (2m), Register, August, 1956, No. 8, eff. 9–1–56; am. (2m), Register, August, 1957, No. 20, eff. 9–1–57; am. (2), (2m) and (3), Register, August, 1958, No. 32, eff. 9–1–58; r. and recr. Register, August, 1959, No. 44, eff. 9–1–59, am. (2), cr. (2m) Register, September 1960, No. 57, eff. 10–1–60; am. (2), cr. (2m), Register, September 1960, No. 57, eff. 10–1–60; am. (2), cr. (2m), Register, September 1960, No. 57, eff. 10–1–60; am. (2), cr. (2m), Register, August, 1965, No. 116, eff. 9–1–62; r. and recr. Register, August, 1965, No. 116, eff. 9–1–65; am. (3), emerg. eff. 9–5–65; am. (2), Register, March, 1966, No. 123, eff. 4–1–66; r. and recr. Register, August, 1966, No. 128, eff. 9–1–65; r. and recr. Register, August, 1966, No. 129, eff. 10–1–66; r. and recr. (2) and (3), Register, August, 1967, No. 140, eff. 9–1–67; renum. to be NR 10.06; r. (4), Register, June, 1970, No. 174, eff. 7–1–70; am. (3), Register, August, 1971, No. 188, eff. 9–1–71; am. (3). Register, March, 1975, No. 231, eff. 4–1–75; emerg. am. (2) (d), eff. 9–24–75; am. (3), Register, March, 1975, No. 233, eff. 11–1–75; am. (2) (d) eff. 6–1–76; am. (2) (c), Register, May, 1975, No. 234, eff. 8–15–76; am. (2) (d) and (3), Register, November, 1976, No. 251, eff. 4–1–76; am. (2) (d), Register, May, 1977, No. 257, eff. 6–1–77; r. and recr. (2) (d), Register, February, 1978, No. 266, eff. 3–1–78; am. (2) (c) and (c), Register, October, 1980, No. 298, eff. 11–1–80; am. (2) (c) and cr. (h) and (5), Register, November, 1982, No. 323, eff. 12–1–82; am. (2) (c) and cr. (h), Register, October, 1980, No. 298, eff. 11–1–80; am. (2) (c) and cr. (h), Register, October, 1980, No. 323, eff. 11–1–80; am. (2) (c) and cr. (h), Register, October, 1980, No. 323, eff. 11–1–80; am. (2) (c) and cr. (h), Register, October, 1980, No. 320, eff. 11–1–80; am. (2) (c) and cr. (h), Register, October, 1980, No. 406, eff. 11–1–80; am. (2) (c), eff. 9–1–92; r. (2) (d), Register, Cotober, 1989, No. 406, eff. 11–1–80; r. and recr. (4), Register, Septem

548; CR 03–016: am. (8) (a) Register August 2003 No. 572, eff. 9–1–03; CR 03–018: am. (5) and (8) (a) Register November 2003 No. 575, eff. 1–1–04; CR 04–020: am. (8) (a) Register August 2004 No. 584, eff. 9–1–04; CR 04–046: am. (8) (b) Register September 2004 No. 585, eff. 10–1–04; CR 06–012: am. (7) Register December 2006 No. 612, eff. 2–1–07; CR 07–015: renum. (6) (m) to (t) to be (6) (n) to (p) and (r) to (v), cr. (6) (m) and (q) Register September 2007 No. 621, eff. 2–1–08.

NR 10.07 General hunting. (1) PROHIBITED METHODS. No person shall:

(a) *Aircraft.* 1. Hunt with the aid of an aircraft, including the use of an aircraft to spot, rally or drive wild animals for hunters on the ground.

2. The department may authorize the use of aircraft to hunt, spot, rally or drive wild animals for hunters on the ground, within the CWD eradication zone defined in s. NR 10.001 (6p) when all other alternatives to shooting and driving animals from aircraft have been considered and the department determines that the use of aircraft is necessary in order to control the spread of disease in animals as follows:

a. Deer may not be shot from aircraft.

b. Aircraft may be used to spot, rally or drive deer for harvest or other control purposes as authorized by the department.

c. Deer may be harvested from an aircraft only on properties where the department has received landowner approval.

d. Deer driven with an aircraft may be harvested by ground shooters.

e. All ground shooters participating in control of deer with the aid of an aircraft shall wear blaze orange clothing as described in s. 29.301 (2), Stats.

f. Notwithstanding s. NR 10.09 (1) (a) 2., any person authorized by the department to shoot deer from or with the aid of an aircraft pursuant to this paragraph, may use shotshells loaded with shot larger than no. BB to shoot deer.

(b) *Devices.* 1. Place, operate or attend, spread, or set any net, pitfall, snare, spring gun, pivot gun, swivel gun, or other similar contrivance for the purpose of catching or which might catch, take or ensnare wild animals.

2. Use or possess any snare, cable restraint, trap or device designed or used for the purpose of driving rabbits or hares out of their holes or dens and capturing them.

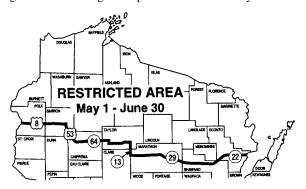
3. While hunting with a firearm or bow, possess or accompany a person possessing, any turkey decoy or device which may be used to call or attract wild turkeys during the spring hunting season for wild turkeys described in s. NR 10.01 (2) (f) unless that person possesses a valid, unused turkey hunting permit and carcass tag.

(d) *Molesting*. Molest the nest or den of any squirrel.

(e) Ferret. Use or possess any ferret while hunting.

(f) *Retrieval*. Fail to make every reasonable effort to retrieve all wild animals killed or crippled; and until such effort is made, such wild animals shall be included in the daily bag.

(i) *Dog use*. Hunt or pursue any free–roaming wild animal with the aid of dog or dogs May 1 to June 30 in that portion of the state north of the highways shown on the following map except for dog trials and training under permit as established by ch. NR 17:



(k) Marking. Capture and tag, collar or mark and release any game taken from the wild unless issued a permit by the department

pursuant to s. NR 19.11, or as authorized under a federal migratory bird banding permit, or a license issued under s. 169.25, Stats.

(2) GENERAL BAITING REGULATIONS. (a) *General prohibition*. 1. No person may place, use or hunt over bait or feed material for the purpose of hunting wild animals or training dogs, except as provided in par. (b) or sub. (2m), or as authorized by a permit or license issued under s. 29.614 (1) or 169.25 (1) (a), Stats., or s. NR 12.06 (11) or 12.10 (1).

Note: Section 29.614, Stats., states: Scientific collector permit. (1) Application for a scientific collector permit shall be submitted to the department. The department may issue a scientific collector permit if the department determines that the applicant is a natural person and is engaged in a bona fide program leading to increased, useful scientific knowledge.

Note: Section 169.25, Stats., states: Scientific research license. (1) Issuance. (a) The department shall issue a scientific research license to any person who is engaged in a study or in research that the department determines will lead to increased, useful scientific knowledge and who files a proper application and who pays the applicable fee.

2. No person may hunt or train dogs over bait or a feeding site that is in violation of s. 29.336 (4), Stats., this section, or in violation of the feeding prohibitions of s. NR 19.60, unless the feeding site is completely free of bait or feed material for at least 10 consecutive days prior to hunting, pursuing animals or dog training.

Note: Section 29.336 (4), Stats., states that a person may feed deer for hunting purposes in counties not included in the rules promulgated under sub. (2) during any season open for hunting deer if all of the following apply:

(a) Not more than 2 gallons of material are at the feeding site.

(b) No feeding site is closer than 100 yards of another feeding site.

(c) The person does not place more than 2 gallons of material in any area comprising 40 acres or less.

(d) The material used to feed deer does not contain any animal part or animal byproduct.

Note: Removal of unlawfully placed bait or feed material does not preclude the issuance of a citation for the original placement of the unlawful baiting or feeding material.

(b) General exceptions. A person may place, use or hunt over bait or feed as follows:

1. For the purpose of hunting bear and bear dog training in compliance with sub. (2m).

2. For the purpose of hunting deer in compliance with sub. (2m).

3. Scent may be used for hunting game and, except as allowed under subd. 4., the scent may not be placed or deposited in a manner in which it is accessible for consumption by deer or elk, and scents shall be removed daily at the end of hunting hours for deer established in s. NR 10.06 (5).

4. Two ounces or less of scent may be placed, used or deposited in any manner for hunting game and does not need to be removed daily at the end of hunting hours.

5. With the aid of material deposited by natural vegetation or material found solely as a result of normal agricultural or gardening practices.

6. With the aid of crops planted and left standing as wildlife food plots.

7. With the aid of feed material placed in a bird feeding structure or device if the hunting is authorized under s. 29.337, Stats.

8. For the purpose of hunting coyote, fox, raccoon and unprotected species over bait or feed placed in compliance with this section or s. NR 19.60, if the hunting involves the release and use of trailing hounds.

9. Bait placed for trapping as specified in s. NR 10.13.

10. Feed or bait material placed or used for fish, reptiles, amphibians or arthropods, provided the material is not accessible to bear, deer or elk.

Note: 29.337 Hunting and trapping by landowners and occupants. (1) The owner or occupant of any land, and any member of his or her family, may hunt or trap beaver, coyotes, foxes, raccoons, woodchucks, rabbits, and squirrels on the land without a license issued under this chapter or ch. 169 at any time, except as follows:

(a) An owner or occupant may not hunt any of these wild animals during the period of 24 hours before the time for commencement of the deer hunting season in any area where an open season for hunting deer with firearms is established.

(b) Such persons may not hunt coyotes during an open season for hunting deer with firearms in an area that is closed by the department by rule to coyote hunting. Note: Placing or using bait for purposes of trapping is regulated by ss. NR 10.13 (1) (b), 19.27, 19.275 and not this subsection. Baiting for migratory birds is regulated by s. NR 10.12 (1) (h) and not his subsection. This subsection does not prohibit hunt-ing with the use of decoys except as already prohibited under ss. NR 10.12 (1) (f) and (g) and 10.25 (4) (d).

(2m) BEAR AND DEER BAITING REGULATIONS. (a) Affected area. This section applies to deer and bear hunting statewide, except for baiting deer in the areas described in par. (b) where baiting for deer is prohibited.

(b) Excluded area. Deer baiting and feeding is prohibited in entire counties where any of the following criteria apply:

1. CWD eradication zones or herd reduction zones have been established in the county or a portion of the county, or

2. A CWD or bovine tuberculosis positive captive or freeroaming, domestic or wild animal has been confirmed after December 31, 1997 from the county, or

3. The county or portion of the county is within a 10 mile radius of a captive or free-roaming, domestic or wild animal that has been tested and confirmed to be positive for CWD or bovine tuberculosis after December 31, 1997.

(c) Inclusion of additional counties. 1. The department may add additional counties under par. (b) if they meet the criteria established in par. (b) 1., 2. or 3.

2. The prohibitions and exemptions in this subsection shall become effective upon issuance of an order by the secretary of the department and publication in the official state newspaper. In addition, a notice of the order shall be provided to newspapers, legislators and hunting license outlets in the area affected.

(d) Bear hunting and bear dog training. Bait or feed may be placed and used for the purpose of hunting bear or training bear dogs, except no person may place, use or hunt over bait or feed:

1. Beginning the day after the bear season closes and continuing through the following April 14th.

2. In excess of 10 gallons of bait or feed at any feeding site.

3. That is not totally enclosed in a hollow log, a hole in the ground or stump which is capped with logs, rocks or other naturally occurring and unprocessed substances which prevents deer from accessing the material. Liquid scent used for hunting of bear or training bear dogs does not need to be enclosed.

4. Unless, when the bait or feeding site is checked or rebaited, all bait that has been uncovered is again enclosed and made inaccessible to deer in accordance with subd. 3.

(e) Deer hunting. Bait or feed may be placed and used for hunting deer outside of the counties described in par. (b), except no person may place, use or hunt over bait or feed:

1. During the closed season for hunting deer. For the purpose of this paragraph, the open season for hunting of deer includes the 24-hour period prior to the deer seasons established in s. NR 10.01 (3) (e) and (es).

Note: The 24-hour period refers to the period from 12:00 am to 11:59 pm on the day immediately before the season.

2. In excess of 2 gallons of bait or feed at any feeding site.

3. In excess of 2 gallons of bait or feed on each contiguous area of land under the same ownership that is 40 acres or less, or for each full 40 acres that make up a contiguous area of land under the same ownership.

4. At any feeding site that is located within 100 yards of any other feeding site located on the same contiguous area of land under the same ownership.

Note: A person may place bait or feed for another person and may hunt over another person's bait or feed site if the person placing the bait is in compliance with s. NR 10.07(2) and (2m).

(f) Additional prohibitions. For bear hunting and bear dog training and for deer hunting outside of the counties described in par. (b), no person may place, use or hunt over bait or feed that:

1. Contains or is contained within metal, paper, plastic, glass, wood or other similar processed materials. This subdivision does not apply to bait or feed placed in hollow logs or stumps or to scent materials.

2. Contains any animal part or animal byproduct.

3. Is located within 50 yards of any trail, road or campsite used by the public, or within 100 yards from a roadway, as defined in s. 340.01 (54), Stats., having a posted speed limit of 45 miles per hour or more.

4. Except as authorized under s. NR 19.60 (3) (a) 1., is in a feeder designed to deposit or replenish the feed automatically, mechanically or by gravity.

Note: Section 340.01 (54), Stats., "Roadway" means that portion of a highway between the regularly established curb lines or that portion which is improved, designed or ordinarily used for vehicular travel, excluding the berm or shoulder. In a divided highway, the term "roadway" refers to each roadway separately but not to all such roadways collectively.

(g) *Valid approval required*. Unless hunting pursuant to s. NR 10.07 (2) (b) 8., no person may hunt over bait or feed material placed for:

1. Bear without possessing a valid unused class A bear license and carcass tag.

2. Deer without possessing an appropriate valid unused archery or gun deer license and carcass tag.

Note: Removal of unlawfully placed bait or feed material does not preclude the issuance of a citation for the original placement of the unlawful baiting or feeding material.

(3) CWD BLAZE ORANGE REQUIREMENTS. The blaze orange requirements described in s. 29.301 (2), Stats., apply to hunts in s. NR 10.01 (3) (et).

History: 1–2–56; an. (2), Register, August, 1957, No. 20, eff. 9–1–57; am. (5), Register, August, 1958, No. 32, eff. 9–1–58; r. and recr. (1) and (3), Register, August, 1960, No. 56, eff. 9–1–60; cr. (8), Register, September, 1961, No. 69, eff. 10–1–61; am. (1), Register, September, 1965, No. 117, eff. 10–1–65; r. (6), am. (7) (a), Register, August, 1966, No. 128, eff. 9–1–66; r. and recr. (2), Register, August, 1968, No. 122, eff. 9–1–66; r. and recr. (2), Register, August, 1970, No. 174, eff. 7–1–70; am. (2) (a), r. and recr. (3) and cr. (9) (a) and (b), Register, July, 1971, No. 187, eff. 8–1–71; am. (3) (a) and (b) and (9) (b), Register, August, 1971, No. 188, eff. 9–1–71; am. (1), (2) (b), and (9) (a), Register, August, 1972, No. 200, eff. 9–1–72; am. (9) (b), Register, August, 1973, No. 212, eff. 9–1–73; emerg. r. and recr. (9), eff. 8–2–74; r. and recr. (9), Register, December, 1974, No. 228, eff. 11–1–75; am. (3) (a), Register, January, 1975, No. 229, eff. 2–1–75; am. (7) (a), Register, October, 1975, No. 238, eff. 11–1–75; cr. (10), Register, May, 1976, No. 245, eff. 8–15–76; renum. (1) to be (1) (a), cr. (1) (b), r. (3) (a) to (c), renum. (3) (d) to be (3) and am. (9), Register, November, 1976, No. 251, eff. 12–1–76; renum. (1) (b) to be (1) (c) and am., am. (3) and r. and recr. (10), Register, May, 1977, No. 257, eff. 6–1–77; am. (1) (a), Register, No. 279, eff. 6–1–77; ra. (1) (a), Register, No. 279, eff. 6–1–77; ra. (1) (a), Register, No. 279, eff. 6–1–77; ra. (1) (a), Register, No. 279, eff. 6–1–78; renum. (1) to be 10.001 (8) and (9) am. (8), Register, August, 1978, No. 279, eff. 6–1–77; ra. (1) (a), Register, December, 1977, No. 264, eff. 1–1–87; r. and recr. (10), Register, August, 1978, No. 292, eff. 5–1–80; r. (1) (c), Register, April, 1980, No. 292, eff. 5–1–80; r. (1) (c), Register, April, 1980, No. 292, eff. 5–1–80; r. (1) (c), Register, April, 1980, No. 292, eff. 5–1–80; r. (1) (c), Register, April, 1980, No. 332, eff. 11–1–75; remerg, an. (2) (d), eff. 9–1–81; r. and recr. (1) (g), r.

NR 10.08 Possession of game. (1) OPENING DAY LIM-ITS. On the first day of the open season, no person may possess or control more than one daily bag limit of any game species for which a bag limit is established.

(2) DAILY BAG. No person may take, or attempt to take, more than one daily bag limit in any one day.

(3) POSSESSION LIMIT. No person may possess more than 2 daily bag limits unless otherwise authorized by the department.

(4) FIELD POSSESSION LIMIT. No person may possess more than one daily bag limit while at or between the place killed and the place to which the bag limit is taken.

Note: This rule does not authorize a person to take more than one daily bag limit. Further, it does not prohibit possession of double the daily bag limit when transporting game between a person's temporary abode and his or her permanent abode.

(5) KILLING REQUIREMENTS. Except as otherwise provided, no person may possess any live game. All game taken during the open season shall be killed immediately and made part of the daily bag.

Note: Pigeons are considered domestic animals by the department and therefore are not subject to this chapter or ch. 29, Stats.

History: 1–2–56; r. (2), Register, August, 1956, No. 8, eff. 9–1–56; r. and recr. (3), Register, August, 1968, No. 152, eff. 9–1–68; renum. to be NR 10.21; am. (3) (a) and (b), Register, June, 1970, No. 174, eff. 7–1–70; am. (3) (a), Register, August, 1973, No. 212, eff. 9–1–73; r. and recr. (3), Register, August, 1978, No. 272, eff. 9–1–78; renum. from NR 10.21, Register, September, 1983, No. 333, eff. 10–1–83; r. and recr. Register, September, 1985, No. 357, eff. 10–1–85; am. (2), Register, October, 1990, No. 418, eff. 11–1–90.

NR 10.09 Guns, ammunition and other devices. (1) PROHIBITED METHODS. No person shall:

(a) *Shotshells.* 1. 'Slugs or balls.' Possess or have in control, while hunting any gamebird, any shotshells loaded with single slug or ball except during the open gun season for deer, elk or bear.

2. 'Size.' Possess or have in control, while hunting, shells containing shot larger than no. BB during the period commencing on June 1 and continuing through the last day of any deer season or hunt established in s. NR 10.01 (3) (e), (es), (et) or (ez), whichever season is later, except in any of the following circumstances:

a. During the open season established in s. NR 10.01 (1) (b), (c) and (g) when nontoxic shot size BBB and T may be used for hunting migratory game birds listed in s. NR 10.01 (1) (b), (c) and (g).

b. A person holding a valid permit to harvest a bobcat and an unfilled pelt tag issued under s. NR 10.145 may possess and use shotshells containing shot larger than no. BB for the purpose of hunting bobcat during the open season established in s. NR 10.01 (3) (d).

3. 'Game bird hunting.' a. Hunt any game bird with a rifle or shotgun loaded with single ball, pellet, BB or slug or shot larger than no. BB.

b. Use or possess shot or shells containing shot larger than no. 2 steel or no. 4 for lead or other no. 4 non-steel shot while hunting wild turkeys.

(b) *Incendiary shells.* Possess or have in control, while hunting, any shell, cartridge or ammunition known as tracer shells, or incendiary shells or cartridges. Distress flares are exempt from this section.

(c) *Guns and devices*. 1. 'Type.' Hunt with any means other than the use of a gun discharged from the shoulder, bow and arrow or by falconry except:

a. Muzzleloaders may be used for hunting, except that any muzzleloader used in the muzzleloading season described in s. NR 10.01 (3) (es) shall have a solid breech plug attached with threads, be capable of being loaded only from the muzzle, use black powder or other black powder substitute, and may not include a mounted telescopic sight.

b. Hare, rabbit, squirrel, raccoon, fox, coyote, bobcat and unprotected wild animals may be hunted with handguns or pellet guns of .17 caliber or larger. Handguns shall have a minimum barrel length of 4 inches measured from the muzzle to the firing pin with the action closed.

c. Deer or bear may be hunted with handguns loaded with centerfire cartridges of .22 caliber or larger and that have a minimum barrel length of 5 $\frac{1}{2}$ inches measured from the muzzle to the firing pin with the action closed.

Note: Hunters using handguns must comply with all state and federal laws respecting handguns, including s. 941.23, Stats., respecting concealment, and s. 29.597, Stats., respecting transportation.

d. Deer or bear may be hunted with cylinder loading black powder muzzle–loading handguns which are not less than .44 caliber, do not use cartridges, and have a minimum barrel length of 7 inches measured from muzzle to breech face that fire a single projectile weighing not less than 138 grains.

e. Crossbows may be used by disabled individuals issued a permit under ss. 29.171 (4) and 29.193 (2), Stats., which authorize the use of a crossbow and by resident senior citizens to hunt small game, bear, deer, elk and wild turkey with an appropriate license, permit and tag if required.

Note: In addition, pursuant to ss. 29.164 and 29.171, Stats., crossbows may be used by resident senior citizens for hunting turkey under a license issued under s. 29.164, Stats., bear under a license issued under s. 29.184, Stats., elk under a license issued under s. 29.182, Stats., and for small game and deer under the authority of an archery license issued under s. 29.171, Stats.

2. 'Deer or bear hunting.' Hunt any deer or bear with any air rifle, rim-fire rifle, any center-fire rifle less than .22 caliber, any

.410 bore or less shotgun or with ammunition loaded with full metal jacket, nonexpanding type bullets.

3. 'Possession.' Possess any rim-fire rifle larger than .22 caliber or any center-fire rifle .22 caliber or larger in areas wherein there is an open season or hunt specified in s. NR 10.01 (3) for hunting deer with shotgun only unless the rifle is unloaded and enclosed within a carrying case.

(d) Automatic firearms. Hunt with a fully automatic firearm.

(e) *Handguns*. Persons possessing a class A or C disabled permit may use handguns chambered for .410 or larger shot shells for hunting all species except deer, elk, bear, turkey and migratory game birds.

(2) SPECIAL ONE-DAY RESTRICTION. During the 24-hour period prior to the opening date for the regular gun deer season established in s. NR 10.01 (3) (e), no person may possess a gun wherein there is an open season for deer with guns specified in s. NR 10.01 (3) (e), unless the gun is unloaded and enclosed within a carrying case. Exceptions:

(a) Target shooting at established ranges.

(b) Hunting on licensed game farms and shooting preserves.

(c) Hunting waterfowl during the open season.

(3) Bows AND ARROWS. No person may:

(b) *Special restrictions*. Use, possess or have under control while hunting, any poisoned or drugged arrow, arrow with explosive tips or any crossbow unless the crossbow is authorized under sub. (1) (c) 1. d.

(c) *Arrow standards.* Use, possess or have under control while deer or bear hunting, any arrow with a metal broad-head blade less than seven-eights of an inch in width. Such broad-head blades must be well-sharpened.

(d) *Bow size*. Hunt deer or bear with a bow having a pull of less than 30 pounds.

History: 1–2–56; am. (6), Register, August, 1956, No. 8, eff. 9–1–56; am. (3), (4), (5), (6), Register, August, 1957, No. 20, eff. 9–1–57; am (4) and (5), Register, August, 1958, No. 32, eff. 9–1–58; r. and recr. (4), (5), (6), and r. (7), Register, August, 1959, No. 44, eff. 9–1–59; am. (2), Register, August, 1960, No. 56, eff. 9–1–60; am. (2), Register, August, 1961, No. 68, eff. 9–1–61; r. (1); am. (3); r. and recr. (5), Register, August, 1966, No. 128, eff. 9–1–66; renum. to be NR 10.09; am. (6), Register, August, 1970, No. 174, eff. 7–1–70; am. (4) and (5), Register, August, 1973, No. 212, eff. 9–1–73; am. (4), Register, August, 1975, No. 236, eff. 9–1–75; r. and recr. (4), Register, May, 1978, No. 269, eff. 6–1–78; r. and recr. Register, August, 1979, No. 284, eff. 9–1–79; r. and recr. (1) (c), Register, April, 1982, No. 33, 16, eff. 5–1–82; cr. (1) (c) 2. and 3. and (3), Register, September, 1983, No. 336, eff. 10–1–85; emerg. r. and recr. (1) (a) 2. and 72. eff. 9–25–87; am. (1) (c) 1. c., Register, October, 1987, No. 382, eff. 1–1–88; r. and recr. (1) (a) 2. getter, 1988, No. 344, eff. 1–1–88; r. (1) (a) 2. and (c) 1. a., Register, September, 1983, No. 337, eff. 10–1–85; emerg. r. (3) (a), Register, Cotober, 1988, No. 349, eff. 1–1–89; am. (1) (a) 2. and (c) 1. a., Register, September, 1987, No. 349, eff. 1–1–88; am. (1) (a) 2. and (c) 1. a., Register, August, 1991, No. 428, eff. 9–1–91; am. (2) (c), Register, August, 1994, No. 464, eff. 9–1–94; emerg. cr. (2) (d), eff. 8–12–96; am. (1) (c) 1. b., Register, August, 1994, No. 488, eff. 9–1–91; am. (2) (c), Register, September, 1998, No. 513, eff. 3–1–99; emerg. cr. (2) (d), eff. 8–12–96; am. (1) (c) 1. b., Register, Nue, 1998, No. 513, eff. 10–1–98; am. (1) (a) 3. b., Register, September, 1998, No. 513, eff. 10–1–98; cm. (1) (c) 1. c., Register Jauary 2002 No. 533, eff. 2–1–97; emerg. cr. (2) (d), eff. 8–4–00; am. (1) (c) 1. c., Register Jauary 2002 No. 533, eff. 2–1–97; emerg. cr. (2) (d), eff. 8–1–03; CR 03–016; am. (1) (a) 3. a. and (1) (b) Register

NR 10.10 Deer and bear hunting. (1) PROHIBITED METHODS. No person shall hunt deer or bear by any of the following methods:

(b) *Dogs*. With the aid of dogs, except that dogs may be used for hunting bear during the season established in s. NR 10.01 (3) (g) 1. in black bear hunting zones A, B and D as described in s. NR 10.30.

(2) ILLEGAL GAME. Any deer killed during the open season for hunting deer with bow and arrow showing evidence that it was

shot with a firearm shall be an illegal game animal and no person may have such animal in possession.

Have such animal in possession: **History:** 1-2-56; am. (2), Register, August, 1963, No. 92, eff. 9–1–63; am. (2), Register, August, 1966, No. 128, eff. 9–1–66; renum to be NR 10.10, Register, June, 1970, No. 174, eff. 7–1–70; r. and recr. Register, August, 1972, No. 200, eff. 9–1–72; emerg. am. (2), and cr. (6) to (11), eff. 8–2–74; am. (2), cr. (6) to (11), Register, December, 1974, No. 228, eff. 1–1–75; am. (7) and r. (9), Register, May, 1976, No. 245, eff. 8–15–76; am. (1), (7) and (8), r. (5) and (6), Register, May, 1977, No. 257, eff. 6–1–77; r. and recr. Register, May, 1978, No. 269, eff. 6–1–78; r. (1) (a), Register, April, 1981, No. 304, eff. 5–1–81; (2) renum. from NR 10.11 (2), Register, September, 1983, No. 333, eff. 10–1–83; r. and recr. (1) (b), Register, September, 1984, No. 345, eff. 10–1–84; am. (2), Register, September, 1985, No. 357, eff. 10–1–85; am. (1) (b), Register, June, 1986, No. 366, eff. 7–1–86; r. and recr. (1) (b), Register, Negister, August, 1994, No. 464, eff. 9–1–94; CR 03–018: r. and recr. (1) (b) Register November 2003 No. 575, eff. 1–1–04; CR 05–017: am. (1) (b) Register October 2005 No. 598, eff. 2–1–06; CR 07–015: am. (1) (b) Register September 2007 No. 621, eff. 11–1–07.

NR 10.101 Bear hunting. (1) PROHIBITED METHODS. No person may:

(a) Denned bear. Hunt or shoot a bear in a den.

(b) *Restricted areas*. Hunt bear in any dump or sanitary land-fill.

(c) *Non-adult bears.* Shoot, shoot at or kill a bear that is accompanied by a bear that is not an adult bear.

(2) DOG USE RESTRICTIONS. (a) *Identification*. No person shall hunt or pursue bear with any dog unless such dog is tattooed or wears a collar with the owner's name and address attached.

(b) *Training*. The training of dogs by pursuing wild bear is prohibited except July 1 through August 31.

Note: Bear dog trials and training are regulated by ch. NR 17.

(c) *Pack size*. No more than 6 dogs in a single pack may be used to pursue bear regardless of the number of bear hunters assisting the bear harvest permittee and regardless of the dog ownership.

Note: Only a bear hunting licensee with a bear harvest permittee may pursue bear during the open season on bear.

(e) *Bait use*. Persons hunting bear with dogs may use bait in accordance with s. NR 10.07 (2m) during the season established in s. NR 10.01 (3) (g) 2.

Note: This rule does not permit a person to hunt bear over bait without using dogs as a hunting aid.

(3) BEAR CARCASS TAGS. (a) *Validation*. Any person killing a bear shall immediately validate the carcass tag by slitting the mark designating the month, day, time of kill and bear sex.

(b) *Attachment*. Immediately following validation, the carcass tag shall be attached to the bear at any location on the bear.

(c) *Removal and retention*. A bear carcass tag attached under par. (b) and department registration tag may be removed from a gutted carcass at the time of butchering or when prepared by a licensed taxidermist, but the person who killed or obtained the bear shall retain all tags until the meat is consumed.

(d) *Exceptions*. Except as provided under par. (c), no person may possess, control, store or transport a bear carcass unless it is tagged as required under s. 29.184 (5), Stats., and pars. (a) and (b).

History: Cr. Register, May, 1978, No. 269, eff. 6–1–78; cr. (1) (b) 5., Register, August, 1979, No. 284, eff. 9–1–79; r. and recr. (1) (b) and (3) (b), Register, April, 1980, No. 292, eff. 5–1–80; am. (3) (b), Register, July, 1985, No. 355, eff. 8–1–85; am. (a) (c), (3) (e) and (4), r. and recr. (3) (c), Register, June, 1986, No. 366, eff. 7–1–86; am. (2) (c) 3., Register, July, 1987, No. 379, eff. 8–1–87; cr. (4) (d), Register, August, 1988, No. 392, eff. 9–1–88; am. (3) (b), Register, July, 1989, No. 403, eff. 8–1–89; r. (2), renum. (3) and (4) to be (2) and (3), Register, October, 1990, No. 418, eff. 11–1–90; CR 01–008: am. (1) (c), r. (2) (d), Register October 2001 No. 550, eff. 4–1–02; correction in (3) (d) made under s. 13.93 (2m) (b) 7., Stats., Register April 2005 No. 592.

NR 10.102 Bear hunting quota and license issuance. (1) BEAR QUOTAS. Bear quotas are based on the status of zone black bear populations in relation to established population goals as determined by inventories.

(a) *Purpose.* The department shall issue Class A bear licenses in sufficient numbers to assure maintenance of bear populations for each zone indicated in par. (d).

(b) *Quota formula*. In each black bear management zone, the number of Class A bear licenses to be issued to harvest the desired numbers of bear shall be based on hunter success rates from previ-

ous seasons. In establishing licenses for a zone without an adequate history of licenses, the average success rates of similar zones shall be applied or the department shall estimate an anticipated success rate. The license number formula is:

$$\text{License number} = \frac{\text{Bear to be harvested}}{\text{Hunter success rate}}$$

(c) Success rate formula. Hunter success rates used to compute the number of Class A bear licenses to be issued for each zone shall be those calculated by the department from annual bear season harvest reports except where no previous history of success rates exist. The license rate formula is:

Hunter success rate =
$$\frac{\text{Number of bear harvested}}{\text{Number of licenses issued}}$$

(d) *Population goals*. The fall pre-hunt black bear population goal is as follows:

Zone	Population Goal
А	4,600
В	2,200
С	1,200
D	3,300

(e) *Temporary bear harvest subzones.* 1. The department may establish temporary bear harvest subzones within each black bear management zone to increase or decrease harvest within specific subzones to assure maintenance of bear populations at a density level equivalent to that of the bear management zone.

2. The department may require that a portion of the Class A bear licenses available within a bear management zone be specific to a temporary bear harvest subzone to assure maintenance of bear populations at a density level equivalent to that of the bear management zone.

3. Class A bear licenses for the temporary subzones shall be used only within the subzone.

4. Temporary subzone boundaries shall follow deer management unit boundaries as identified in s. NR 10.28.

5. Temporary subzones may be established to increase bear harvest when either of the following 2 conditions exist within the area considered for a subzone:

a. The bear population density within the subzone for the previous 3 year period exceeds by 20% the zone population density goal as indicated by indexes or models, or both.

b. Bear nuisance or agricultural damage complaints per square mile within the subzone exceed the zone average by 20% or more for the previous 3 year period.

6. Temporary subzones may be established to decrease harvest when either one of the following conditions exist:

a. The mortality rate of adult bears within the subzone exceeds 22% for the previous 3 year period.

b. The bear population density within the subzone for the previous 3 year period is below the zone population density goal by 20% or more as indicated by indexes or models, or both.

7. Each temporary bear harvest subzone may be established for a period not to exceed 2 years.

(f) *Permanent bear harvest subzones*. Class A bear licenses for subzones shall be used only in the subzone.

(2) APPLICATION PROCEDURE. (a) Application submittal. Application for Class A bear licenses shall be on forms provided by the department. Applications shall be postmarked no later than the deadline date indicated on the form or received by a department service center location on the deadline date to be considered for selection. The annual deadline may not be sooner than December 1 each year.

Note: The department conducts extensive publicity on the application deadlines beginning several months prior to the deadline. Application deadline dates are published in news releases, license outlet handouts, and pertinent regulation pamphlets. Department service center hours may vary by location.

(b) *Group applications*. Group applications for a maximum of 4 hunters may be submitted for Class A bear hunting licenses provided each applicant completes the application form. The group's preference standing shall be that of the member with the lowest number of preference points. If the group is selected, the group shall accept or reject Class A bear licenses for all members of their group.

(3) LICENSE ISSUANCE. The department shall select successful applicants and issue Class A bear license approval notices no later than February 15 of each year. The department may reissue a Class A bear license if the license is returned or if the applicant fails to or cannot comply with s. 29.184, Stats. Selection shall be by random drawing.

(4) FEES. A successful applicant shall submit the appropriate license fee established by s. 29.563 (2) (a) 6. or 7. or (b) 4. or 5., Stats., to the department before receiving a Class A bear license.

(4m) EFFECTIVE DATE. (a) Licenses issued prior to the season. Any Class A bear license issued prior to the opening date of the bear season established in s. NR 10.01 (3) (g) 2., shall be effective beginning on the opening date of the season specified in s. NR 10.01 (3) (g) 2.

(b) *Licenses issued during the season*. Except as provided in par. (c), a Class A bear license issued during the open season for hunting bear established in s. NR 10.01 (3) (g) 2., does not authorize hunting until the third day after the day the license is purchased.

(c) *Exception.* A Class A bear hunting license issued during the open season for hunting bear as established in s. NR 10.01 (3) (g) 2., authorizes bear hunting beginning the date of issuance if issued to a person to whom any of the following applies:

1. The person is a member of the U.S. armed forces who exhibits proof that he or she is in active service with the armed forces and that he or she is stationed in this state or is a resident on furlough or leave.

2. The person turns 12 years of age during the open season for hunting bear.

(5) BEAR PURSUIT. No person may handle a dog or dogs used for tracking or trailing bear unless he or she possesses a Class A or Class B bear license.

(6) EDUCATIONAL PERMIT ISSUANCE. Upon receipt of proper application, the department shall issue an educational permit for bear observation. The applicant shall include the location to the quarter section, times and dates of the activity, name of person and bear eco-tourism business or educational institution they are representing. The educational permit authorizes the permittee to observe or shine bear for educational purposes only pursuant to s. 29.314 (3) (b) 3. and (5) (b) 1., Stats.

(a) No person may be engaged in shining bear for educational purposes without being in possession of an educational permit.

(b) Only the named person on the permit may possess a firearm when participating in the actions authorized by the permit.

(c) The permit is restricted to use in a ground blind or elevated stand.

(d) The permit is not valid during the seasons established in s. NR 10.01 (3) (e) and (g) and the 7 consecutive days prior to those seasons.

History: Cr. Register, June, 1986, No. 366, eff. 7-1-86; am. (1) (a) to (d), Register, July, 1987, No. 379, eff. 8-1-87; am. (1), Register, June, 1988, No. 390, eff. 7-1-88; r. and recr. (1) (a), renum. (1) (b) to (e) and (2) to be (2) to (6), Register, October, 1988, No. 394, eff. 1-1-89; am. (1) (b), Register, September, 1991, No. 429, eff. 10-1-91; am. (1) (d), Register, February, 1993, No. 446, eff. 3-1-93; cr. (1) (e), Register, December, 1993, No. 456, eff. 1-1-94; am. (1) (d), cr. (1) (f), Register, August, 1996, No. 488, eff. 9-1-96; am. (1) (a) to (c), (e) 2., 3., (f), (3) and (4), renum. (2) to be (2) (a), cr. (2) (b), r. and recr. (5) and (6), Register, July, 1998, No. 511, eff. 8-1-98; CR 02-017; am. (1) (d) Register September 2002 No. 561, eff. 1-5-03; CR 02-018; am. (2) (b) and (4), Register September 2002 No. 561, eff. 10-1-02; CR 04-011; am (4) Register September 2002 No. 561, eff. 10-1-02; CR 04-011; am (4) Register September 2002 No. 561, eff. 10-1-02; CR 04-011; am (4) Register September 2002 No. 561, eff. 10-1-02; CR 04-011; am (4) Register September 2002 No. 561, eff. 10-1-02; CR 04-011; am (4) Register September 2002 No. 561, eff. 10-1-02; CR 04-011; am (4) Register September 2002 No. 561, eff. 10-1-02; CR 04-011; am (4) Register September 2002 No. 561, eff. 10-1-02; CR 04-011; am (4) Register September 2004 No 585, eff. 11-1-04; CR 05-017; am. (2) (a) Register 2006 No. 612, eff. 2-1-06; CR 06-012; am. (4), cr. (4m) Register December 2006 No. 612, eff. 2-1-07; CR 07-015; am. (1) (d) Register September 2007 No. 621, eff. 11-1-07.

NR 10.103 Deer hunting. (1) TAGS. A back and carcass tag shall be issued with each hunting license. While hunting, no

77

DEPARTMENT OF NATURAL RESOURCES

NR 10.104

person may possess a validated carcass tag including bonus and special carcass tags unless it is attached to a legally killed deer.

(2) VALIDATION. Any person who kills a deer or if s. 29.324, Stats., applies, the person providing the carcass tag, shall immediately validate the carcass tag by slitting the marks on the carcass tag as designated by the department. Failure to completely validate the carcass tag renders possession of the deer illegal and the carcass tag invalid.

Note: The carcass tag attachment procedures are also provided in s. 29.347 (2), Stats.

History: Cr. Register, Register, September, 1983, No. 333, eff. 10–1–83; r. and recr. Register, September, 1985, No. 357, eff. 10–1–85; renum. from NR 10.102, Register, June, 1986, No. 366, eff. 7–1–86; am. (1), Register, October, 1991, No. 430, eff. 11–1–91; am. (2), Register, May, 1993, No. 449, eff. 6–1–93; am. (2), Register, August, 1994, No. 464, eff. 9–1–94; emerg. am. (2), eff. 8–12–96; am. (1) and (2), Register, October, 1997, No. 502, eff. 11–1–97; CR 01–006: am. (1), Register August 2001 No. 548, eff. 9–1–01.

NR 10.104 Deer population management. (1) DEER MANAGEMENT SYSTEM. The department shall manage the state deer population by:

(a) Establishing deer management unit boundaries within the state;

(b) Establishing deer population goals for each deer management unit;

(c) Monitoring the performance of the deer population within each deer management unit; and

(d) Establishing deer hunting seasons and annual harvest quotas with the objective of maintaining deer populations at the established deer population goals for each deer management unit.

(2) DEER MANAGEMENT UNITS. (a) The deer management unit boundaries are as described in s. NR 10.28.

(b) *Management unit size and configuration*. Deer management unit boundaries shall be established to encompass areas of similar land use, soils and vegetative cover, and be of sufficient size to permit accurate monitoring of herds.

(c) *Unit boundaries.* Unit boundaries shall be readily identifiable features of the landscape such as roads and rivers. When road boundaries are used, the department shall give priority to use of numbered and lettered highways.

(3) THREE YEAR REVIEWS. The department shall review, and seek public comment, regarding the need to modify the boundaries or population goals for all deer management units every 3 years. For deer management units in the ceded territory as defined by s. NR 13.02 (1), the department shall also consult with the Wisconsin Chippewa bands in a government to government manner.

(4) DEER POPULATION GOALS. (a) *Deer range*. The department will calculate the area of deer range in each unit based on estimates of the amount of wetland, woodland at least 10 acres in size, and cropland within 330 feet of woodlands.

(b) Unit goals. The deer population goals for each deer management unit described in s. NR 10.28 shall be expressed as the number of deer per square mile of deer range in January and are as follows:

Management Unit	Deer Goal
1	
1M	10
2	
3	
4	
6	
7	
8	
9	
10	
11	20
12	
13	
14	
15	
16	

Management Unit	Deer Goal
17	15
18	20
19	
20	18
21	
22	
22A	
23	
25	
26	
27	20
28	15
29A	15
29B	
30	
31 32	
33	
34	
35	20
36	25
37	25
38	20
39	
40	
41	
42	
44	
45	
46	25
47	25
48	
49A	
49B 50	
50	
51B	
52	20
53	25
54A	
548	
54C	
56	
57	
57A	
57B	25
57C	
58	
59A	
59B	
59D	
59M	
60A	
60B	
60M	10
61	
62A	
62B	
63A	
64	
64M	
65A	30

WISCONSIN ADMINISTRATIVE CODE

65B 30 66 25 67A 25 67B 25 67B 25 68A 30 68B 30 69 25 70 25 70A 25 70B 25 70C 25 70B 25 70G 30 71 25 72 20 73B 20 73B 20 73B 20 73A 20 75A 20 75A 20 75D 20 75D 20 75A 20 75C 20 76A 25 76M 10 77A 20 77B 15 77C 15 77M 10 78 15 80A 15 80B 20 81 15	Management Unit	Deer Goal
67A 25 67B 25 68A 30 68B 30 69 25 70 25 70A 25 70B 25 70B 25 70C 25 70B 25 70C 25 70G 30 71 25 72 20 73B 20 73B 20 73E 22 74A 20 75A 20 75D 20 75D 20 76A 25 76M 10 77A 20 77B 15 77C 15 77M 10 78 15 80A 15 80B 20	65B	30
67B 25 68A 30 68B 30 69 25 70 25 70A 25 70B 25 70B 25 70C 25 70B 25 70C 25 70B 25 70C 25 70G 30 71 25 72 20 73B 20 73B 20 73B 20 73B 20 74A 20 75A 20 75D 20 75D 20 76A 25 76M 10 77A 20 77B 15 77C 15 77M 10 78 15 80A 15 80B 20	66	25
68A 30 68B 30 69 25 70 25 70A 25 70B 25 70E 25 70G 30 71 25 72 20 73B 20 73B 20 73E 22 74A 20 75A 20 75D 20 75D 20 76A 25 76M 10 77A 20 77B 15 77C 15 77M 10 78 15 80A 15	67A	25
68B 30 69 25 70 25 70A 25 70B 25 70E 25 70G 30 71 25 72 20 73B 20 73B 20 73E 22 74A 20 75A 20 75D 20 75D 20 76A 25 76M 10 77A 20 75A 20 75D 20 76A 25 76M 10 77A 20 77B 15 77C 15 77M 10 78 15 80A 15 80B 20	67B	25
69 25 70 25 70A 25 70B 25 70E 25 70G 30 71 25 72 20 73B 20 73D 20 73E 22 74A 20 75A 20 75D 20 75D 20 76A 20 76A 20 76A 20 76A 20 76A 20 77B 15 77C 15 77M 10 78 15 80A 15 80B 20	68A	30
70 25 70A 25 70B 25 70E 25 70G 30 71 25 72 20 73B 20 73B 20 73E 22 74A 20 75A 20 75D 20 75D 20 76 20 76A 25 76M 10 77A 20 76A 25 76M 10 77A 20 77B 15 77C 15 77M 10 78 15 80A 15 80B 20	68B	30
70A 25 70B 25 70E 25 70G 30 71 25 72 20 73B 20 73D 20 73E 22 74A 20 75A 20 75D 20 75D 20 76 20 76A 25 76M 10 77A 20 77B 15 77C 15 77M 10 78 15 80A 15 80B 20	69	25
70B 25 70E 25 70G 30 71 25 72 20 73B 20 73D 20 73E 22 74A 20 75A 20 75D 20 75D 20 76 20 76A 20 76A 20 76A 20 77B 15 77C 15 77M 10 78 15 80A 15 80B 20	70	25
70E 25 70G 30 71 25 72 20 73B 20 73D 20 73E 22 74A 20 75A 20 75D 20 76 20 76A 20 77B 15 77C 15 77M 10 78 15 80A 15 80B 20	70A	25
70G 30 71 25 72 20 73B 20 73D 20 73E 20 74A 20 75A 20 75D 20 75D 20 76A 25 76M 10 77A 20 77B 15 77C 15 77M 10 78 15 80A 15 80B 20	70B	25
71 25 72 20 73B 20 73D 20 73E 20 74A 20 74A 20 75A 20 75C 20 75D 20 76A 25 76M 10 77A 20 77B 15 77C 15 77M 10 78 15 80A 15 80B 20	70E	25
72 20 73B 20 73D 20 73E 22 74A 20 74B 20 75A 20 75C 20 75D 20 76A 25 76M 10 77A 20 77B 15 77M 10 78 15 80A 15 80B 20	70G	30
73B 20 73D 20 73E 22 74A 20 74B 20 75A 20 75C 20 75D 20 76A 25 76M 10 77A 20 77B 15 77C 15 77M 10 78 15 80A 15 80B 20	71	25
73D 20 73E 22 74A 20 74B 20 75A 20 75C 20 75D 20 76A 20 76A 25 76M 10 77A 20 77B 15 77C 15 77M 10 78 15 80A 15 80B 20	72	20
73E 22 74A 20 74B 20 75A 20 75C 20 75D 20 76 20 76A 25 76M 10 77A 20 77B 15 77C 15 77M 10 78 15 80A 15 80B 20	73B	20
74A 20 74B 20 75A 20 75C 20 75D 20 76 20 76A 25 76M 10 77A 20 77B 15 77C 15 77M 10 78 15 80A 15 80B 20	73D	20
74B 20 75A 20 75C 20 75D 20 76 20 76A 25 76M 10 77A 20 77B 15 77C 15 77M 10 78 15 80A 15 80B 20	73E	22
75A 20 75C 20 75D 20 76 20 76A 25 76M 10 77A 20 77B 15 77C 15 77M 10 78 15 80A 15 80B 20	74A	20
75C 20 75D 20 76 20 76A 25 76M 10 77A 20 77B 15 77C 15 77M 10 78 15 80A 15 80B 20	74B	20
75D 20 76 20 76A 25 76M 10 77A 20 77B 15 77C 15 77M 10 78 15 80A 15 80B 20	75A	20
76 20 76A 25 76M 10 77A 20 77B 15 77C 15 77M 10 78 15 80A 15 80B 20	75C	20
76A 25 76M 10 77A 20 77B 15 77C 15 77M 10 78 15 80A 15 80B 20	75D	20
76M 10 77A 20 77B 15 77C 15 77M 10 78 15 80A 15 80B 20	76	20
77A 20 77B 15 77C 15 77M 10 78 15 80A 15 80B 20	76A	25
77B 15 77C 15 77M 10 78 15 80A 15 80B 20	76M	10
77C 15 77M 10 78 15 80A 15 80B 20	77A	20
77M 10 78 15 80A 15 80B 20	77B	15
78 15 80A 15 80B 20	77C	15
80A 15 80B 20	77M	10
80B	78	15
	80A	15
81 15	80B	20
	81	15

(5) ANNUAL ANTLERLESS DEER KILL QUOTAS. (a) Annual population estimate. The department shall annually calculate an estimate of the overwinter deer population for each deer management unit using the sex-age-kill method for calculating deer densities. The sex-age-kill method uses the following quantitative data for each deer management unit: proportion of yearling bucks in the harvest, proportion of yearling does in the harvest, proportion of yearling does at birth, the number of fawns seen per doe during the summer, the proportion of total buck mortality due to hunting harvest, and the harvest by sex as registered during the hunting seasons.

(b) *Quota objective*. Using the overwinter deer population estimate established under par. (a), expected fawn production and overwinter mortality, the expected archery harvest of antlerless deer excluding those harvested under authority of hunter's choice and antlerless deer hunting permits, and the deer population goal in sub. (4), the department shall annually calculate an antlerless deer kill quota for each unit with the objective of maintaining the deer herd at the established deer population goal or temporary overwinter target population density.

(c) *Quota adjustment in ceded territory units.* For deer management units in the ceded territory as defined in s. NR 13.02 (1), expected tribal harvest shall be deducted from the antlerless deer kill quota established in par. (b).

(6) ANTLERLESS DEER PERMITS. (a) *Purpose*. The department shall issue deer hunting permits in sufficient numbers to achieve the state quota determined under sub. (5).

(b) *Permit formula*. In each deer management unit, the number of permits issued by the department shall be determined by the following formula:

$$Permit number = \frac{State Quota}{Predicted hunter success rate}$$

(c) *Success rate prediction.* The predicted hunter success rate used by the department to compute the number of permits for each deer management unit shall be based upon the percentage of permitted hunters harvesting an antlerless deer in that unit during previous seasons. In new deer management units or units with significant boundary changes, the predicted hunter success rate shall be based upon the harvest history of similar units.

(7) DEER CARCASS TAGS. (a) Archery carcass tags. Each license which authorizes the hunting of deer with a bow shall include one carcass tag that is valid for taking one buck deer in any unit statewide, except in units that are included in an earn-a-buck season under s. NR 10.01 (3) (ed) 1. b., (ez) 1. d., or (et) when an antlerless deer must be tagged prior to the harvest of a buck. Each license which authorizes the hunting of deer with a bow shall also include one carcass tag that is valid for the taking of one antlerless deer in any unit statewide.

(b) *Gun deer carcass tag.* Each license which authorizes the hunting of deer with a firearm, shall include one carcass tag that is valid for taking one buck deer in any unit statewide, except in units that are included in an earn–a–buck season under s. NR 10.01 (3) (ed) 1. b., (ez) 1. d., or (et) when an antlerless deer must be tagged prior to the harvest of a buck.

(8) PERMIT ISSUANCE. The department shall issue permits in the following manner:

(a) Antlerless permits. The department may issue antlerless deer permits on a first-come, first-served basis to individuals who possess a valid deer hunting license.

Note: The department conducts extensive publicity on the day when the antlerless permits are first available for sale beginning several months prior to the purchase date. Permit sale dates are published in news releases, license outlet handouts, and pertinent regulation pamphlets. Permits are available from department license agents, on–line at dnr.state.wi.us or by telephone at 1–877–945–4236.

(b) *Bonus permits for farm owners.* Eligible resident farm owners under s. 29.181, Stats., will receive one free bonus permit for each one they purchase in deer management units with additional permits as described in s. NR 10.104 (8) (a). Where there are joint owners or vendee names under a land contract, only one of the owners or vendees is eligible. To be an eligible farm under this section, a majority of the land must be used on a commercial basis, to produce income.

(9) PERMIT AUTHORITY. No person may hunt antlerless deer in deer management units described as such in s. NR 10.01 (3) unless he or she possesses a current valid antlerless deer hunting permit or the deer management unit in which the person is hunting, or is hunting as authorized in s. 29.324, Stats.

Note: Section 29.324, Stats., Group deer hunting. (1) In this section:

(a) "Contact" means visual or voice contact without the aid of any mechanical or electronic amplifying device other than a hearing aid.

(b) "Group deer hunting party" means 2 or more hunters hunting in a group all using firearms, each of whom holds an individual license to hunt deer.

(2) Any member of a group deer hunting party may kill a deer for another member of the group deer hunting party if both of the following conditions exist:(a) At the time and place of the kill, the person who kills the deer is in contact

(a) At the time and place of the kill, the person who kills the deer is in contact with the person for whom the deer is killed.
(b) The person for whom the deer is killed possesses a current unused deer car-

(b) The person for whom the deer is killed possesses a current unused deer carcass tag which is authorized for use on the deer killed.

 $(\bar{3})$ A person who kills a deer under sub. (2) shall ensure that a member of his or her group deer hunting party without delay attaches a current validated deer carcass tag to the deer in the manner specified under s. 29.347 (2). The person who kills the deer may not leave the deer unattended until after it is tagged.

(10) BAG LIMIT. Each issued antlerless deer hunting permit shall authorize the use of the holder's current valid Wisconsin deer hunting license, back tag and antlerless carcass tag for the taking of one antlerless deer only in the deer management unit or units designated on the permit.

(11) CHRONIC WASTING DISEASE SPECIAL PERMITS. The following carcass tags are valid for the taking and tagging of deer in the CWD herd reduction and CWD eradication zones as described in s. NR 10.28 (3):

(a) *Regular deer hunting carcass tags.* A valid gun or archery deer license carcass tag or a special antlerless permit issued under s. NR 10.01 (3) (ed), (ez), 10.104 (8), 12.06, 12.15 or 19.11 are all valid for tagging an antlerless deer or a buck deer pursuant to par. (b) 3.

(b) *Special CWD deer permits*. This special permit issued under s. 29.177, Stats., is valid for the taking of an antlerless deer in the units or portions of deer management units included in the CWD herd reduction and CWD eradication zones as described in s. NR 10.28 (3). These special permits:

1. Will be issued free of charge at a rate of up to 4 permits per day per hunter.

2. Can be used during the hunts described in s. NR 10.01 (3) (et).

3. Can be used to tag a buck deer during the:

a. Archery or firearm hunts in units that do not meet the criteria established in s. NR 10.01 (3) (et) 3., or

b. Archery or firearm hunts in units where earn-a-buck regulations established in s. NR 10.01 (3) (et) 3. are in effect if the hunter possesses an antlerless deer registration verification earned in a unit designated under s. NR 10.01 (3) (ez) 1. d. or in a CWD eradication or herd reduction zone identified in s. NR 10.28 (3), or

c. Archery or firearm hunts in units where earn-a-buck regulations established in s. NR 10.01 (3) (et) 3. are in effect if an antlerless deer has been legally harvested and tagged prior to the harvest of the buck deer, and the antlerless deer accompanies the buck deer until each is registered.

4. Are not valid if all the required information is not completed on the permit, or the customer identification number has been changed or altered in any manner.

(12) SPECIAL DISEASED DEER REPLACEMENT PERMITS. The department may provide free replacement permits issued under s. 29.177, Stats., to hunters who harvest deer that are suspected of being diseased, provided that the entire deer is surrendered to the department or is disposed of as directed by the department. Each special permit shall be:

(a) Issued by a department employee or a designated agent.

(b) Issued to the hunter harvesting and tagging the suspect deer.

(c) Issued for the type of deer authorized on the permit or license used to harvest and tag the suspect deer.

(14) DEER CARCASS TAG REPLACEMENT PERMITS. The department may provide free replacement permits issued under s. 29.177, Stats., to hunters who legally harvest deer and validate and place the incorrect tag on the deer in any season or hunt established in s. NR 10.01 (3), provided the hunter is in possession of the correct tag for the type of deer harvested. Each special permit shall be:

(a) Issued by a department employee or a designated agent.

(b) Issued to the hunter harvesting and tagging the deer with an incorrect tag.

(c) Issued for the type of deer authorized on the permit or license used to harvest and tag the incorrect deer.

(15) APOSTLE ISLANDS. The following carcass tags are valid for the taking and tagging of deer in deer management unit 79, Apostle Islands:

(a) Archery buck deer carcass tag.

(b) Archery antlerless deer carcass tag.

(c) Gun buck deer carcass tag.

(d) Special deer management unit 79 deer permit. These special permits shall be issued free of charge at a rate of up to 2 permits per day per hunter. Each tag may be used to tag any of the following:

1. An antlerless deer.

2. A buck deer if the hunter possesses an antlerless deer registration verification earned in deer management unit 79 in the previous year or in the current year.

3. A buck deer if the hunter possesses an antlerless deer that has been legally harvested in deer management unit 79 and is tagged prior to the harvest of the buck deer and the antlerless deer accompanies the buck deer until each is registered. **Note:** All of the land in this unit is owned and managed by the National Park Service's Apostle Island National Lakeshore. The National Park Service may require an access permit for the purposes of deer hunting which may limit the dates an individual may hunt and the island or islands on which hunting may occur.

access permit the barposes of access prime the barb of the purposes of access permit the barb of the purpose of the permitting the barb of the purpose of the permitting the barb of the purpose of the permitting the barb of the permitting t

NR 10.105 Transportation of deer and bear. (1) No person may transport a deer or bear from the time the deer or bear is killed to the time it is registered under s. NR 10.106 that is tagged with the carcass tag of another person unless accompanied by the person issued the carcass tag.

(2) In deer management units with deer seasons modified under s. NR 10.01 (3) (ed) 1. b. or (ez) 1. d., or (et) 3., no person may transport a buck deer from the time it is killed to the time it is registered under s. NR 10.106 unless accompanied by the antlerless deer or antlerless deer registration verification which authorized the taking of the buck deer. An antlerless deer may be used only by the hunter who tagged it to secure authorization for that hunter to tag one buck deer in the unit or units modified under s. NR 10.01 (3) (ed) 1. b. or (ez) 1. d., or (et) 3. Deer may only be transported outside of the unit of kill or adjoining unit after they have been registered.

(3) DISEASE SAMPLING. Notwithstanding s. 29.347, Stats., any part of any animal harvested under s. NR 10.01 (3) may be collected or sampled by the department for disease testing purposes prior to registration. No person may refuse to allow a sample to be taken during registration.

History: Cr. Register, August, 1960, No. 56, eff. 9-1-60; renum. to be NR 10.19, Register, June, 1970, No. 174, eff. 7-1-70; correction made under s. 13.93 (2m) (b) 7., Stats., renum. to be NR 10.103, Register, September, 1984, No. 345, eff. 10-1-84; renum. from NR 10.103 and am. Register, June, 1986, No. 366, eff. 7-1-86; renum. to be (1) and am., cr. (2), Register, October, 1988, No. 394, eff. 11-1-88; emerg. cr. (3), eff. 8-12-96; CR 01-008, r. (1), renum. (2) to be NR 10.105; Register October 2001 No. 550, eff. 2-1-02; emerg. cr. (3) and (4), eff. 7-3-02; CR 03-016: cr. (3) and (4) Register August 2003 No. 572, eff. 9-1-03; CR 04-020: am. (3) and (4) Register August 2004 No. 584, eff. 9-1-04; CR 05-016: am. (2), r. (3), renum. (4) to be (3) Register August 2005 No. 596, eff. 9-1-05; CR 05-086: am. (2) Register June 2006 No. 606, eff. 7-1-06; CR 06-013: am. (2) Register August 2006 No. 608 eff. 9-1-06.

NR 10.106 Recording deer and bear. (1) CARCASS CONDITION AND TRANSPORTATION. Deer shall be intact except they

may be field dressed, skinned and the following portions of the lower legs removed; from the hooves up to the tarsus joint on the hind legs and from the hooves up to the carpus joint on the front legs. Deer may be quartered by persons holding a Class A or B disabled hunting permit. Bear may be skinned and quartered. These animals or animal parts may not be removed from the area specified in this section unless exhibited, registered and tagged. If skinned or the lower legs are removed, the entire skin or portions of the lower leg shall accompany the carcass until the deer or bear is registered.

Note: Common terms for the tarsus or second major joint on the rear legs up from the hoof include "hock" and "ankle" and common terms for the carpus or second major joint on the front legs up from the hoof include "wrist" and "knee".

(2) EXHIBITION AND REGISTRATION. Each person who has killed a deer or if s. 29.324, Stats., applies, the person who has tagged the deer, during the open seasons for hunting deer with guns or bear during the open seasons for hunting bear with guns or bows shall exhibit and register the deer with the deer carcass tag attached as required by s. 29.347 (1), Stats., and s. NR 10.103, or the bear with the bear carcass tag attached as required by s. 29.184 (8), Stats., and s. NR 10.101 (3) at an authorized registration station as follows:

(a) *Gun license deer.* Gun license deer shall be registered in the unit in which the deer was killed or an adjoining unit no later than 5:00 p.m. of the first day following the season's close. Deer may not be transported outside the unit in which it was killed or an adjoining unit until it is registered.

(b) Special permit deer. Party permit deer, bonus permit deer or antlerless deer taken under the authority of a hunter's choice permit, a gun deer license or special deer permit shall be registered within the deer management unit in which the deer was killed or an adjoining unit no later than 5:00 p.m. of the first day following the season's close.

(c) *Lake Superior islands deer*. Any gun killed deer taken on any of the islands in the outlying waters of Lake Superior in Ashland and Bayfield counties shall be registered within the deer management unit in which the deer was killed or within the city of Bayfield no later than 5:00 p.m. of the first day following the close of such season.

(d) *Bow killed deer.* 1. 'Time deadline.' A deer killed under an archery deer license shall be registered no later than 5:00 P.M. on the third day after it was killed, or by 5:00 P.M. on the day after the close of the bow season period during which it was killed, as described in s. NR 10.01 (3) (em), whichever is earlier.

2. 'Bow killed deer.' Bow killed deer shall be registered within the deer management unit in which the deer was killed or in an adjoining deer management unit. Deer may not be transported outside the unit in which it was killed or an adjoining unit until it is registered.

(e) *Bear license (bow and gun)*. Bear shall be registered within the county in which the bear was killed or adjoining county and within the black bear management zone or at registration stations that are adjacent to highways forming the boundary of the zone in which it was killed no later than 5:00 p.m. of the day after it was killed.

(f) *CWD eradication and herd reduction zones*. Any deer harvested in the CWD eradication zone or herd reduction zone shall be registered at registration stations designated by the department no later than 5:00 p.m. on the day after it was killed, unless otherwise authorized by the department.

(g) Earn-a-buck units. No person may use or attempt to use an antlerless deer to earn the ability to harvest more than one buck or to receive more than one antlerless deer registration verification in any unit designated as an earn-a-buck unit under s. NR 10.01 (3) (ed) 1. b. or (ez) 1. d. or (et) 3.

(3) REGISTRATION TAGGING. Upon verification of license and deer hunting permit information, the station operator shall do all of the following:

(a) Complete and retain the registration stub.

(b) Lock a registration tag to the carcass or part of the deer or bear.

Note: The carcass tag attached to the animal contains a number corresponding to the registrant's hunting license and backtag.

History: Cr. Register, June, 1986, No. 366, eff. 7–1–86; am. (2) (intro.), r. and recr. (2) (d), Register, July, 1989, No. 403, eff. 8–1–89; am. (1) and (2) (d), r. and recr. (3), Register, August, 1990, No. 416, eff. 9–1–90; r. and recr. (2) (d), Register, August, 1991, No. 428, eff. 9–1–91; am. (3) (intro.), Register, September, 1991, No. 429, eff. 10–1–91; r. and recr. (2) (d) 3., Register, August, 1992, No. 440, eff. 9–1–92; correction in (3) made under s. 13.93 (2m) (b) 1., Stats., Register, February, 1996, No. 488, eff. 9–1–96; am. (2) (b), eff. 8–12–96; am. (2) (b), Register, August, 1997, No. 502, eff. 11–1–97; correction in (2) (intro.) made under s. 13.93 (2m) (b) 7., Stats., Register, August, 1999, No. 524; am. (1), Register, September, 1999, No. 525, eff. 10–1–99; CR 00–154; am. (2) (a) and (b), r. (2) (d) 2. and renum. and am. (2) (d) 3. to be (2) (d) 2. Register January 2002 No. 553, eff. 2–1–02; emerg. cr. (2) (e), eff. 7–3–02; CR 00–154; am. (2) (a), Register July 2002 No. 559, eff. 8–1–02; CR 02–017; am. (2) (d) 1. Register September 2002 No. 561, eff. 1–503; CR 03–016; cr. (2) (f) Register August 2003 No. 572, eff. 9–1–03; CR 04–020; am. (2) (f) Register August 2004 No. 584, eff. 9–1–04; CR 04–011; am (1) Register September 2004 No. 585, eff. 4–1–05; CR 04–046; am. (3) Register September 2004 No. 585, eff. 4–1–05; CR 04–046; am. (3) Register September 2004 No. 585, eff. 4–1–05; CR 04–046; am. (3) Register September 2004 No. 585, eff. 4–1–05; CR 04–046; am. (3) Register September 2004 No. 585, eff. 4–1–05; CR 04–046; am. (3) Register September 2004 No. 585, eff. 4–1–05; CR 04–046; am. (3) Register September 2004 No. 585, eff. 4–1–05; CR 04–046; am. (3) Register September 2004 No. 585, eff. 4–1–05; CR 04–046; am. (3) Register September 2004 No. 585, eff. 4–1–05; CR 04–046; am. (3) Register September 2004 No. 585, eff. 4–1–05; CR 04–046; am. (3) Register September 2004 No. 585, eff. 4–1–05; CR 04–046; am. (3) Register September 2004 No. 585, eff. 4–1–05; CR 04–046; am. (3) Register September 2

NR 10.11 Elk hunting. (1) PROHIBITED METHODS. No person may hunt elk by any of the following methods:

(b) Dogs. With the aid of dogs.

(c) *Ammunition*. With ammunition loaded with full metal jacket, nonexpanding type bullets.

(d) *Shotguns*. With a shotgun that is .410 bore shotgun or smaller and does not fire a single slug.

(e) *Rifles.* With any .22 rim–fire, 5 mm rim–fire rifle, .17 caliber center–fire rifle, or with ammunition loaded with full metal jacket, nonexpanding type bullets.

(f) *Handguns*. With a handgun that is loaded with a centerfire cartridge .22 caliber or smaller or has a minimum barrel length that is less than 51/2 inches measured from the muzzle to the firing pin with the action closed.

(g) *Muzzleloaders*. With a muzzleloader that is less than .45 caliber or a muzzle–loading handgun.

(h) *Bows*. With a bow that has a draw weight less than 30 pounds.

(i) Arrow standards. 1. Use, possess or have under control while elk hunting, any arrow with a metal broad-head blade less than seven-eights of an inch in width. Broad-head blades shall be well-sharpened.

2. Use, possess or have under control while hunting, any poisoned or drugged arrow, arrow with explosive tips or any crossbow, unless authorized to use a crossbow under s. 29.171 (2m), (4) or 29.193 (2), Stats., which authorize the use of a crossbow.

(2) TAGS. A back and carcass tag shall be issued with each hunting license. While hunting, no person may possess a validated carcass tag unless it is attached to a legally killed elk.

(3) VALIDATION. Any person who kills an elk shall immediately validate the carcass tag by slitting the marks on the carcass tag as designated by the department. Failure to completely validate the carcass tag renders possession of the elk illegal and the carcass tag invalid.

(4) CARCASS CONDITION AND TRANSPORTATION. (a) *Transportation*. No person may transport an elk from the time the elk is killed to the time it is registered under sub. (5) that is tagged with the carcass tag of another person unless accompanied by the person issued the carcass tag.

(b) *Carcass condition*. Elk may be skinned and quartered prior to registration. These animals or animal parts may not be removed from zones A and B as established in s. NR 10.37, unless exhibited, registered and tagged.

(5) EXHIBITION AND REGISTRATION. (a) *Exhibition*. Each person who has killed an elk during the open seasons for hunting elk with guns or bows shall exhibit and register the elk with the elk carcass tag attached as required by s. 29.347 (2), Stats., at an authorized registration station. If the elk is skinned and quartered, all carcass parts, other than those removed by field dressing, shall be exhibited when registering the elk.

(b) *Registration.* 1. Elk shall be registered by 5:00 p.m. on the day after it was killed at the registration station designated by the department.

2. Hunters shall provide the department with information requested by the department regarding the location of the kill and the location of those carcass parts removed by field dressing.

81

3. Notwithstanding s. 29.347, Stats., any part of any animal harvested under s. NR 10.01 (3) (i) may be collected or sampled by the department for disease testing purposes prior to registration.

(c) *Registration tagging*. Upon verification of license and elk hunting tag information, the station operator shall:

1. Complete and retain the registration form as required by the department.

2. Lock a registration tag to the carcass or part of the elk.

3. Remove the validation portion of the carcass tag.

(6) HUNTING HOURS. Legal hunting hours for elk are the same as those listed in s. NR 10.06(5).

(7) BLAZE ORANGE. Blaze orange requirements under s. 29.301 (2), Stats., apply to all hunters during an elk season established in s. NR 10.01 (3) (i) except waterfowl hunters.

History: CR 03–018: cr. Register November 2003 No. 575, eff. 1–1–04; CR 04–078: r. (1) (a) Register April 2005 No. 592, eff. 5–1–05.

NR 10.111 Elk population management. (1) ELK MANAGEMENT SYSTEMS. (a) The department shall manage the state elk population by:

1. Establishing elk management zone boundaries within the state.

Establishing elk population goals for each elk management zone.

3. Monitoring the performance of the elk population within each elk management zone.

4. Establishing elk hunting seasons and annual harvest quotas with the objective of maintaining elk populations at the established elk population goals for each elk management zone.

(b) In addition to the management objectives listed under par. (a), the department may trap and relocate elk within the state to establish new elk herds and management zones.

(2) ELK MANAGEMENT UNITS. The elk management zone boundaries are described in s. NR 10.37. Unit boundaries shall be readily identifiable features of the landscape such as roads and rivers. When road boundaries are used, the department shall give priority to use of numbered and lettered highways.

(3) ELK POPULATION GOALS. (a) The overwinter elk population goal for elk management zones A and B as described in s. NR 10.37 shall be expressed as the total number of elk per zone as follows:

Zone	Population Goal
А	600
В	800

(b) The department shall manage the elk population in Zone X, as described in s. NR 10.37, at a population level of zero elk. If the department determines that elk are causing agricultural damage, are a nuisance or are frequenting an area in Zone X, the department shall remove the elk in a manner determined by the department, in accordance with the procedures outlined ss. NR 12.10 and 12.15 and may include trapping and relocating, hazing, hunting or shooting.

(c) If the department determines that hunting is an appropriate removal method for elk subject to par. (b), the department may designate Zone A or B elk tags as being valid on specified properties in Zone X, during the elk season.

(4) ANNUAL ANTLERLESS ELK KILL QUOTAS. (a) Annual population estimate. The overwinter elk population goal shall be determined based on biological, ecological and sociological factors, including: reproductive success, winter severity, herd age and sex structure, non-hunting mortality, and agricultural damage.

(b) *Quota objectives*. Using the overwinter elk population estimate established under par. (a), the department shall annually calculate an antlerless elk kill quota for each zone with the objec-

tive of maintaining the elk herd at the established elk population goal.

(c) *Quota adjustment in ceded territory*. For the elk management units in the ceded territory as defined in s. NR 13.02 (1), expected tribal harvest shall be deducted from the elk kill quota established in par. (b).

(5) ELK LICENSES. (a) *Purpose*. The department may issue elk licenses in numbers to assure maintenance of elk populations for each zone indicated in sub. (3).

(b) *Bull elk tag formula*. The department shall determine the number of bull elk tags which shall be issued by the formula:

Number of bull elk tags available = total elk population in Zones A and B x 5%

Zolles A allu D X 370

(c) Antlerless elk tag formula. The department shall determine the number of antlerless elk tags which shall be issued at a level that will maintain the elk population goal established for each elk management zone listed in sub. (3).

(6) LICENSE ISSUANCE. (a) *License requirements*. Elk hunting licenses may only be issued to those who have earned a certificate of accomplishment under s. 29.595, Stats., and have obtained authorization for either a bull tag or antlerless elk tag. Successful applicants will be limited to one elk license per lifetime as established in s. 29.182 (4m), Stats. The department may reissue an elk license if the license is returned or if the applicant fails to or cannot comply with s. 29.182, Stats. Selection shall be by random drawing.

(b) *Success rate formula.* Hunter success rates used to compute the number of elk licenses to be issued for each zone shall be those calculated by the department from annual elk season harvest reports except where no previous history of success rates exist. In establishing licenses for a zone without an adequate history of licenses, the department shall estimate an anticipated success rate. The license rate formula is:

Hunter success rate =	Number of elk harvested
	Number of licenses issued

(c) The number of elk licenses to be issued to harvest the desired number of elk shall be based on the hunter success rates from previous seasons. The license number formula is:

License number = Elk to be harvested Hunter success rate

(7) APPLICATION PROCEDURE. Applications for elk licenses shall be on forms provided by the department. Applications shall be postmarked no later than April 10 or received by a department service center location no later than April 10.

Note: The department conducts extensive publicity on the application deadlines beginning several months prior to any deadline. Application deadline dates are published in news releases, the department Web site at www.dnr.wi.gov, license outlet handouts, and pertinent regulation pamphlets. Department service center office hours may vary by location.

History: CR 03–018: cr. Register November 2003 No. 575, eff. 1–1–04; CR 05–031: am. (7) Register October 2005 No. 598, eff. 11–1–05.

NR 10.12 Migratory game bird hunting. (1) PROHIB-ITED METHODS. No person shall hunt any migratory game bird by any of the following methods:

(a) *Sinkbox*. From or by means, aid or use of a sinkbox or any other type of low floating device, having a depression affording the hunter a means of concealment beneath the surface of the water.

(b) *Boats.* From any boat or craft other than those propelled by paddle, oar or pole. When motors or sails are attached to the boat, the motor shall be completely shut off and the sail furled, and the boat's progress stopped before a firearm may be loaded.

(c) *Structures.* From any pier, dam, dock or similar structure, except disabled persons under the authority of a class A permit issued by the department.

(d) *Rallying*. By the use or aid of any water, air or motordriven land conveyance used for the purpose of or resulting in stirring up, driving or rallying.

(e) *Bird calls.* By the use or aid of recorded or electrically amplified bird calls or sounds or imitations thereof, or while in possession of any type of device that produces recorded or electronic amplifications of bird calls or sounds.

(f) *Live decoys*. By using directly or indirectly any live tame or captive ducks or geese for decoy purposes regardless of the distance intervening between any such live decoys and the position of the hunter. All live tame or captive ducks and geese shall be removed for a period of 10 consecutive days prior to hunting, and confined within an enclosure which substantially reduces the audibility of their calls and totally conceals these live birds from the sight of migratory waterfowl.

(g) *Decoy use.* By the use or aid of decoys which are or have been:

1. Placed beyond 200 feet from the blind or cover in which the hunter is located.

2. Placed in the water more than one hour before the open hunting time.

3. Left in the water more than 20 minutes after the close of hunting time.

4. Left in the water unattended.

(h) *Baiting*. By the aid of baiting as described by the U.S. fish and wildlife service in 50 CFR 20.21(i).

(2) POSSESSION. No person shall possess any live or crippled migratory game bird reduced to possession by means of hunting. Such bird shall be immediately killed and become a part of the daily bag limit.

(3) OPEN WATER RESTRICTIONS. No person may hunt waterfowl in open water from or with the aid of any blind which may include any boat, canoe, raft, contrivance or similar device except:

(a) *Mississippi river*. Blinds in any of the waters of the Mississippi river and adjoining counties provided the blinds are securely anchored and located not more than 100 feet from any shoreline including islands. Blinds in open water in Grant county and the Lake Pepin portions of the Mississippi river are permitted regardless of the distance from shore provided the blinds are securely anchored.

(b) *Great Lakes and Big Green lake.* Blinds in open waters of Big Green lake, Lake Superior, Lake Michigan and Green Bay beyond 500 feet of any lake or bay shoreline. Blinds do not have to be anchored in these areas.

(c) Lake Winnebago and Petenwell flowage. Blinds in open waters of Lake Winnebago and Petenwell flowage (north of state highway 21 and south of state highway 73) if more than 1,000 feet from any shoreline including islands provided blinds are securely anchored.

(d) *Blind removal*. All open water blinds shall be removed at the close of hunting hours each day.

(4) SPECIAL BLIND RESTRICTIONS. The department may restrict hunters to certain blind locations within the Collins, Eldorado, Grand River, Pine Island and Theresa state wildlife areas by posted notice. If posted, maps shall be provided by the department indicating where blind sites are located. The following blind restrictions apply to goose hunting in the Horicon zone beginning in 2011:

(a) *Zone restrictions*. On any land within the Horicon intensive management subzone established in s. NR 10.31 (3) (b), no person may hunt geese except from a blind unless the person is a disabled person located no more than 20 feet from the blind and in possession of a class A permit issued by the department, except that no person is required to hunt geese from a blind during the early goose hunt established in s. NR 10.01 (1) (g) 1. L.

(b) *Hunter limits.* No more than 2 hunters may occupy any blind at one time nor may any person hunt waterfowl from a blind placed within 200 yards of any other blind occupied by one or more waterfowl hunters or within 100 yards of the property boundary on which the blind is located.

(c) *Game retrieval*. Downed game birds may be retrieved outside blinds with the aid of guns and dogs or by hand.

(5) TAKING METHODS. No person shall hunt any migratory bird:

(a) *Guns and devices*. With a trap, snare, cable restraint, net, rifle, pistol, crossbow other than as authorized in ss. 29.171 and 29.193 (2) (cr) 2. and 3., Stats., swivel gun, punt gun, battery gun, machine gun, fishhook, poison, drug, explosive, stupefying substance or shotgun of a larger bore than a no. 10 gauge.

Note: The ss. 29.171 and 29.193 (2) (cr) 2. and 3., Stats., references authorize disabled persons under department permit and resident senior citizens to hunt any migratory bird on which an open season is established in s. NR 10.01 (1) with crossbows meeting s. 29.171, Stats., standards.

(b) *Shotgun capabilities.* With any automatic-loading or hand-operated repeating shotgun capable of holding more than 3 shells the magazine of which has not been cut off or plugged with a one-piece filler incapable of removal without disassembling the gun so as to reduce the capacity of said gun to not more than 3 shells at one time in the magazine and chamber combined.

(c) *Legal means*. By any means other than a shotgun fired from the shoulder or a bow and arrow, or by falconry.

(d) *Non-toxic shot requirements*. While hunting waterfowl, snipe, rails, moorhens and coot within any areas of the state, or mourning doves on lands which are under the management, supervision and control of the department, no person may:

1. Take, catch, kill or pursue waterfowl, mourning doves, snipe, rails, moorhens and coot with any shot, either in shotshells or as loose shot for muzzle–loading, other than non–toxic shot.

2. Possess any shotshell or muzzle–loading firearm loaded with any material other than non–toxic shot.

(6) TAGGING. No person may give, put or leave migratory game birds at any place, other than at that person's permanent abode, or in the custody of another person unless the birds are tagged individually or collectively with tags bearing the following information:

(a) The hunter's signature,

(b) The hunter's address,

(c) The total number of birds tagged, by species, and

(d) The dates the birds were killed.

Note: Tagging is required if the birds are being transported by another person for the hunter, or if the birds have been left for cleaning, storage (including temporary storage), shipment, or taxidermy services.

(7) DRESSING. No person may completely dress any migratory game bird while in the field or during transportation from the field. The head or one fully feathered wing shall remain attached to all migratory game birds while in the field or during transportation from the field to the person's permanent abode or a preservation facility.

(8) SHIPMENT. No person may ship migratory game birds unless the package is marked on the outside with:

(a) The name and address of the person sending the birds,

(b) The name and address of the person to whom the birds are being sent, and

(c) The number of birds, by species, contained in the package.

(9) IMPORTATION. (a) One fully-feathered wing shall remain attached to all migratory game birds being transported between the port of entry and the possessor's permanent abode or to a preservation facility.

(b) No person may import migratory game birds belonging to another person.

(10) WATERFOWL STAMP. No person 16 years of age and older may hunt for waterfowl without a valid state waterfowl stamp approval unless the person is carrying a valid conservation patron license, senior citizen recreation card, free military small game license or first-year hunter education certificate.

Note: Violation of state migratory game bird regulations is also a violation of federal regulations. Importation restrictions do not prohibit the importation of legally taken, fully feathered migratory game birds for mounting purposes by a taxidermist holding a valid federal permit and licensed by the U.S. department of agriculture to decontaminate birds.

(11) HARVEST INFORMATION PROGRAM. Before hunting any migratory game birds each year, hunters shall register with the department by supplying their names, addresses, date of birth and other necessary information requested by the department in a

manner prescribed by the department. No individual may hunt any species of migratory game bird until registered with the department and all hunters must have in their possession proof of registration while hunting migratory game birds.

(12) WATERFOWL BLIND IDENTIFICATION. No person may maintain, occupy or use a blind situated on state–owned property for hunting waterfowl unless the owner's name, address and customer identification number, in the English language and in lettering one–inch square or larger, is affixed permanently to the blind. The name and address shall be readily visible on the blind and shall be kept legible at all times.

History: 1-2-56; am. (2) (c), (3) (a), (4), (5) (c), Register, August, 1956, No. 8, eff. 9-1-58; am. (1) (c); and (cc) (d) (d); cr. (1) (f) and (g); am. (5) (a), Register, September, 1960, No. 57, eff. 10-1-60; r. and recr. (1) (f), Register, August, 1958, No. 32, eff. 9-1-61; r. and recr. (1) (f), Register, September, 1965, No. 117, eff. 10-1-65; am. (1) (b); r. (1) (f) and (g); am. (5), a), Register, September, 1965, No. 117, eff. 10-1-65; am. (1) (f), Register, August, 1965, No. 116, eff. 9-1-65; am. (2) (a), Register, September, 1966, No. 129, eff. 10-1-66; am. (2) (b); cr. (2) (d), (e) and (f), Register, August, 1967, No. 140, eff. 9-1-67; emerg. am. (1) (f), eff. 9-1-67; amr. (2) (b) and (e), Register, August, 1968, No. 152, eff. 9-1-68; emerg. am. (1) (f), eff. 9-30-68; emerg. am. (2) (c), eff. 10-1-168, emerg. am. (1) (f) and (2) (c), eff. 8-30-68; emerg. am. (2) (c), eff. November, 1969, No. 167, eff. 12-1-69; renum. to be NR 10.12, Register, Janue, 1970, No. 174, eff. 7-1-70; am. (2) (d) and (e), and r. (f), Register September 1970, No. 174, eff. 10-1-72; amerg. am. (2), (a), eff. 9-24-75; am. (2) (a), Register, June, 1976, No. 246, eff. 1-1-78; r. (2) (a), r. (a) drecr. (2) (c), and cr. (5) (b). Register, February, 1978, No. 266, eff. 3-1-78; r. (a) (a), r. (3) (c) (a), cr. (5) (intro.), renum. (5) bo to b (5) (d). Register, May, 1978, No. 269, eff. 6-1-78; r. and recr. (3) (d) and (5) (d) 2., Register, June, 1978, No. 253, eff. 5-1-85; am. (3) (d) (intro), Register, August, 1979, No. 284, eff. 9-1-79; r. and recr. (3) (b), Register, February, 1978, No. 266, eff. 3-1-78; r. and recr. (1) (c), and cr. (5) (c), Register, August, 1979, No. 284, eff. 9-1-79; r. and recr. (3) (b), Register, August, 1979, No. 284, eff. 9-1-79; r. and recr. (3) (b), Register, August, 1979, No. 284, eff. 9-1-79; r. and recr. (3) (d) and (5) (d) 2., Register, June, 1984, No. 324, eff. 7-1-88; am. (3) (b), cff. 9-12-81; r. and recr. (5) (d), Register, August, 1985, N

NR 10.125 Canada goose hunting. (1) PERMIT REQUIREMENTS. (a) *Permit possession required.* No person may hunt Canada geese in any area of the state without having on his or her person a valid Canada goose hunting permit.

(b) Maximum allowable harvest. The total number of Canada goose permits and carcass tags issued by the department annually under this section and under s. NR 19.84 shall be based upon the maximum allowable harvest assigned by the U.S. fish and wildlife service. The assigned harvest shall be distributed within established zones and by time periods based upon historical data on the distribution of geese within the state and hunter success rates.

(c) *Validity*. All permits are valid only in the zones and for the time periods specified on the permit during the open season established for Canada geese. The department shall use the following procedure when specifying the permit zones:

1. If the maximum allowable harvest is 160,000 birds or less, all permits shall be restricted to one zone.

2. If the maximum allowable harvest is between 160,000 and 210,000 birds, the department may:

a. Issue Horicon and Collins zone permits that are also valid for the exterior zone during a time period specified by the department.

b. Issue exterior zone permits that are also valid for the Horicon zone during a time period specified by the department.

 c. Establish a permit processing deadline for exterior zone permits receiving the 2 zone authorization described under subd.
 2. b.

3. If the maximum allowable harvest exceeds 210,000 birds, all permits shall be valid in any zone.

(d) *Permit validation procedures.* When a Canada goose is killed and before it is carried by hand or transported in any manner, the hunter shall validate the permit by slitting, tearing or punching holes in the permit in the manner indicated by the department. Failure to follow the validation procedure invalidates the permit and renders any goose in the person's possession illegal.

(2) APPLICATION AND ISSUANCE REQUIREMENTS. (a) *Forms.* Applications shall be on forms supplied by the department.

(b) *Deadlines.* 1. All applications for the Horicon, Collins and Exterior zones shall be postmarked no later than the deadline dates indicated on the forms or received by a department service center location on that date to be considered for selection. The annual application deadlines may not be sooner than July 1.

Note: The department conducts extensive publicity on the application deadlines beginning several months prior to any deadline. Application deadline dates are published in news releases, the department Web site at www.dnr.wi.gov, license outlet handouts, and pertinent regulation pamphlets. Department service center hours may vary by location.

2. Exterior zone and early goose hunt subzone permits may be obtained at a license vendor or department service center location throughout the open season.

Note: Department service center office hours may vary by location.

(c) *Application limitations*. 1. No person may submit more than one application per year except that:

a. Persons who submitted an invalid permit application for the Collins or Horicon zones may reapply, provided the goose season is open, for an Exterior zone permit.

b. Persons applying for an early goose hunt subzone permit may also apply for a Collins, Horicon, or Exterior zone permit.

2. If 2 or more persons wish to hunt together in the Collins or Horicon zones, each applicant shall complete and submit an application form. A group application shall be considered one application.

(d) Selection preference. When applications exceed the number of permits available, successful applicants shall be randomly selected with first preference given to persons who unsuccessfully applied for a permit during the previous year.

(e) *Undersubscribed zones*. If the number of permit applications is less than the number of permits available for any time period, the department may issue the remaining permits to successful applicants by random selection.

(f) *Permit limits.* The department may not issue more than 425 permits for any time period for the Collins zone.

(3) SPECIAL REQUIREMENTS. Unless otherwise directed by the department, the following requirements apply to the Horicon and Collins zones:

(a) *Tagging*. When a Canada goose is killed within Horicon and Collins zones, the hunter shall:

1. Completely attach and seal the permit, utilizing its own adhesive, to the neck or leg of the goose before it is carried by hand or transported in any manner.

2. Keep the permit attached to the goose until the meat has been processed for cold storage or human consumption.

(b) *Possession*. No person may possess or transport a dead wild Canada goose unless it is tagged with a validated permit.

(c) *Transportation restrictions*. The hunter shall transport any tagged goose in a motor vehicle so that the permit attached to the

goose cannot be handled or manipulated by any occupant of the vehicle.

(4) REPORTS. (a) *Harvest reports*. The department may require each successful exterior zone and early goose hunt subzone applicant to submit a harvest report in a manner prescribed by the department within 48 hours of harvesting a goose.

Note: The Canada goose harvest reports are used to calculate total harvest estimates in those zones where hunter participation is unlimited.

(b) *Season reports*. The department may require any permit holder to provide the department a goose hunting report. The selected hunter shall be required to complete the report and mail it within 48 hours of receipt.

Note: The hunting report forms will be mailed to certain hunters only.

(5) BAG AND POSSESSION LIMITS. (a) *Bag limit*. The aggregate daily bag limit for persons hunting in both the exterior zone and a subzone within the exterior zone in the same day is equal to the larger of the respective daily bag limits established in s. NR 10.01 (1) (g).

(b) *Daily possession limit*. No person may possess or transport more than the daily bag limit or aggregate daily limit, whichever applies, of migratory game birds, tagged or not tagged, at or between the place where taken and either the person's permanent abode or temporary or transient place of lodging; or a commercial preservation facility.

(6) SEASON CLOSURE. The secretary of the department may close a portion or all of any Canada goose season established in s. NR 10.01 (1) (g) upon a finding by the department that the harvest for that season will exceed the level authorized by U.S. fish and wildlife service. Closure shall become effective upon issuance of an order and publication in the official state newspaper.

History: Cr. (1) to (5), (6) renum. from NR 10.01 (1) (h), Register, July, 1988, No. 391, eff. 8–1–88; emerg. am. (1) (c), eff. 9–21–88; am. (1) (c), Register, January, 1989, No. 397 eff. 2–1–89; am. (5) (a) 2., Register, July, 1989, No. 403, eff. 8–1–89; emerg. renum. (1) (c) to be (1) (c) 1., cr. (1) (c) 2. and 3., r. and recr. (1) (d) 5. intro., r. (1) (d) 5. a. and (5) (a) 1., am. (1) (e) and (5) (a) (intro.) and (b), eff. 9–15–89; renum. (1) (c) 1., cr. (1) (c) 2. and 3., r. and recr. (1) (d) 5. a. and (5) (a) (intro.) and (b), Register, March, 1990, No. 415, eff. 8–1–90; r. and recr. (1) (b), (d) to (e), am. (5) (a) (intro.), r. (5) (a) 2., renum. (5) (b) (c) (a) (intro.) and (b), Register, March, 1990, No. 415, eff. 8–1–90; emerg. am. (1) (e) 1., cr. (7), eff. 9–15–90; am. (1) (e) 1., cr. (7), Register, March, 1991, No. 423, eff. 4–1–91; r. (3) and (4), renum. (5) to (7) to be (3) to (5), Register, April, 1992, No. 436, eff. 5–1–92; r. and recr. Register, August, 1992, No. 440, eff. 9–1–92; am. (2) (b) 1., 2. and (4) (a) 1., r. (4) (a) 2., Register, December, 1997, No. 504, eff. 1–1–98; am. (2) (c) 2. Register September 2002 No. 561, eff. 10–1–02; CR 05–031: am. (2) (b) 1. and 2. Register October 2005 No. 598, eff. 11–1–05.

NR 10.13 Furbearing animals. (1) PROHIBITED METH-ODS. No person may:

(a) *Hunting*. Hunt any beaver, fisher, mink, muskrat, or otter with the aid of any spear, gun or dog except that:

1. The owner or occupant of any land and members of their families may shoot or trap beaver on their respective lands without license as established in s. 29.337, Stats.

2. Agents or employees possessing written authorization from the landowner, land lessee or responsible governmental body may use firearms to shoot beaver under s. NR 12.10.

(b) *Trapping.* 1. 'Traps.' Set out or place traps, snares or cable restraints, whether set or sprung, during the closed season.

2. 'Bait or scent.' Set out or place any bait or scent for attracting furbearing animals during the closed season. During the open season, no person may use sight exposed bait consisting of feathers, animal flesh, fur, hide or entrails within 25 feet of any trap, snare or cable restraint.

4. 'Watersets.' Take, capture or kill, or attempt to take, capture, or kill any furbearing animals at any time by means of watersets except during that period when and in those areas where there is an open season for trapping muskrat, beaver, or otter or when using a commercially manufactured, enclosed trigger trap. In addition, persons removing beaver under s. NR 12.10 may use watersets. 5. 'Trap, snare, and cable restraint placement.' Set any traps, snares and cable restraints at any time within 15 feet of any beaver dam, except when trapping under the landowner authority established by s. 29.337, Stats., or with a commercially manufactured, enclosed trigger trap.

Note: The rule exception allows trapping on beaver dams by landowners.

6. 'Trap, snare, and cable restraint use.' Set, place, operate or possess while on or adjacent to waters of this state, any trap other than a steel jawed trap, live trap, body gripping trap, snare other than that defined in s. NR 10.001 (25e) or cable restraint as defined in s. NR 10.001 (5g) for the purpose of taking, capturing, or killing furbearing animals. Live traps shall be constructed so that not more than one animal can be taken or captured in any single trap setting.

7. 'Artificial structures.' No person shall construct or place on the ice of any of the waters of this state any artificial house or den for the purpose of taking, catching, or killing any fur-bearing animals, or place or set therein any trap or traps of any kind which might take, catch, or kill fur-bearing animals.

8. 'Body–gripping type traps.' a. Set, place, or operate any body–gripping type trap greater than 75 square inches measured from the maximum outside points on the width and height of the jaws of a trap that has not been set, unless one–half of the set trap is located underwater at all times.

b. Set, place or operate any body-gripping type traps greater than 60 square inches or less than 75 square inches measured from the maximum outside points on the width and height of the jaws of a trap that has not been set: as a water set unless one-half of the trap is located underwater at all times; as an elevated set unless the trap is placed at least 5 feet above the surface; as a baited and/or scented set in or on the ground unless the trap trigger is within an enclosure that provides openings no greater than 50 square inches for a 7 inch minimum recess or an 8 inch height x 10 inch width opening with a 10 inch minimum recess from the enclosure openings; as an unbaited and/or unscented trail set in or on the ground unless the trap is within an enclosure that provides openings no greater than 10 inches in height and 10 inches in width and is recessed a minimum of 15 inches from the enclosure openings; or as a bottom entry enclosure set unless the entire opening of the enclosure is no more than 7 inches above the surface. The measurement to the surface is the distance to the first surface beneath the trap or opening, where the surface is ground, ice, crusted or packed snow or any other hard material. For the purposes of this paragraph, an enclosure means any device that creates a barrier to the trap allowing entry only through designated openings.

c. Set, place, or operate any body–gripping type trap less than or equal to 60 square inches with a vertical measurement of greater than 7 $1/_2$ inches when set. The vertical measurement is taken between the widest vertical points on the trap in the set position.

9. 'Steel jawed traps' No person may set, place or operate any steel jaw trap with a spread width of more than 8 inches.

10. 'Toothed traps.' No person may set, place or operate any steel jawed trap with teeth unless it is located completely underwater at all times.

11. 'Minimum waterset.' Except when the muskrat or mink season is open, set, place or operate any waterset smaller than $5 \frac{1}{2}''$ jaw spread for steel jaw traps or less than or equal to 60 square inches measured from the maximum outside points on the width and height of the jaws of a trap that has not been set, for body–gripping type traps.

12. 'Trap placement.' Set, place or operate any body–gripping type trap greater than 60 square inches or less than 75 square inches measured from the maximum outside points on the width and height of the jaws of a trap that has not been set, or any snare or cable restraint regardless of the size of the noose, in the following locations:

a. Within 3 feet of any federal, state or county road rights-ofway culvert unless completely submerged in water.

b. Within 3 feet of any woven or welded wire mesh type fence.

c. Within 100 yards of any building devoted to human occupancy without the owner's consent.

13. 'Snare and cable restraint specifications.' Set, place or operate any snare or cable restraint unless they conform to the following specifications:

a. All snares and cable restraints shall be non-spring activated, constructed of galvanized aircraft cable and include a relaxing mechanical lock and swivel.

b. All snares and cable restraints shall be tagged with a metal tag stamped with the name and address of the operator.

14. 'Snare specifications.' Set, place or operate any snare unless the noose cable and noose attachments conform to the following specifications and as authorized under subd. 13.:

a. Cable length shall be 5 feet or less with a diameter not exceeding 1/8''.

b. At least one-half of the set snare is located underwater at all times.

15. 'Cable restraints specifications.' Set, place or operate any cable restraint except for bobcat from December 1 to December 31 and fox and coyotes from December 1 to February 15, dates inclusive, provided the cable restraint conforms to the following specifications in addition to those under subd. 13. The use of cable restraints for bobcat sunsets following the 2009 season.

a. Cable length of 7 feet or less, with a diameter of 3/32 inch or larger, consisting of multiple strands of wire.

b. Cable stops shall be affixed to the cable to ensure that the portion of the cable which makes up the noose loop may not be longer than 38 inches when fully open, or less than 8 inches when fully closed.

c. The bottom of the set restraint cable loop may not be less than 6 inches nor greater than 12 inches above the surface. The measurement to the surface is the distance to the first surface beneath the bottom of the set cable restraint where the surface is ground, ice, crusted or packed snow or any other hard material.

d. A cable restraint shall include a breakaway device or stop rated at 285 pounds or less; a reverse–bend washer lock with a minimum outside diameter of 1 1/4 inches; and staked in a manner that does not allow the restraint device to reach any part of a fence, rooted woody vegetation greater than 1/2" in diameter or any other immovable object or stake that could cause entanglement.

16. 'Incidental take of raccoons with a cable restraint.' No person may retain any raccoon taken incidentally with a cable restraint during the period when the use of cable restraints is authorized under subd. 15. a., unless it is during the open season for raccoons listed in s. NR 10.01 (3) (b).

(2) MOLESTING. While hunting or trapping, no person shall:

(a) Raccoon. Molest any raccoon den or den trees.

(b) Mink. Molest any mink den.

(c) *Muskrat and beaver*. Molest any muskrat house, muskrat feeding house, or beaver dam. However, beaver dams may be altered by persons removing beaver causing damage under s. NR 12.10.

(3) TRAPPING HOURS. (a) *Legal time period*. The trapping hours shall be from 4:00 a.m. to 8:00 p.m.

(b) *Illegal time period*. No person may set or reset any trap or traps or attend any trapline from 8:00 p.m. to 4:00 a.m.

(c) Set tending interval. 1. Non-drowning sets shall be tended at least once each day and any animal captured shall be removed from the set.

2. Drowning sets shall be tended within a 4-day period following the last tending of the set. Any animal captured shall be removed from the set. Water levels shall be monitored to ensure effective drowning sets.

3. Under ice sets are exempt from the checking periods.

(4) TRAP PLACEMENT. "Lawfully placed" for the purposes of s. 29.331 (5) (a), Stats., refers to when the trap was initially placed by the owner or operator of the trap.

History: 1-2-56; am. (1), Register, August, 1962, No. 80, eff. 9-1-62; r. and recr. (1) and (3), Register, August, 1964, No. 104, eff. 9–1–64; r. and recr. (3), Register, August, 1966, No. 128, eff. 9–1–66; renum. to be NR 10.13; am. (3), Register, June, 1970, No. 174, eff. 7-1-70; am. (1), Register, July, 1971, No. 187, eff. 8-1-71; am. (3), Register, August, 1975, No. 236, eff. 9–1–75; emerg. am. (1), eff. 4–3–76; r. and recr. Register, September, 1979, No. 285, eff. 10–1–79; r. and recr. (1) (b) 5., Register, October, 1980, No. 298, eff. 11-1-80; am. (1) (b) 2., Register, May, 1983, No. 329, 6eff. 6–1–83; am. (1) (intro.) and (b) 2., Register, September, 1983, No. 333, eff. 10–1–83; (1) (b) 6. to 12. renum. from NR 10.14 (2) to (8), Register, September, 1984, 10–1–83; (1) (b) 6. to 12. renum. No. 345, eff. 12–1–84; am. (1) (a) and r. and recr. (1) (b) 5., Register, August, 1986, No. 368, eff. 9–1–86; r. and recr. (1) (a), am. (1) (b) 4., 5., 11. and (2) (c), Register, June, 1988, No. 390, eff. 7-1-88; am. (1) (b) 8. and 10., Register, July, 1989, No. 403 eff. 8–1–89; am. (1) (a) 2., (b) 1., 3. to 6., 8., 12. intro., (2) (c) and (3) (b), cr. (1) (b) 13., Register, May, 1990, No. 413, eff. 6–1–90; am. (1) (b) 8., 12. intro. and 13. b., Register, October, 1991, No. 430, eff. 11–1–91; r. and recr. (3) (c), Register, July, 100 m (1) (b) 8. a. Register, September, 1999, No. 525, eff. 10–1–99; am. (1) (b) 8. a. cr. (4), Register, September, 1999, No. 525, eff. 10–1–99; am. (1) (b) 8. a. cr. (4), Register, September, 1999, No. 525, eff. 10–1–99; emerg. r. and recr. eff. 8–4–00; am. (3) (a), Register, September, 2000, No. 537, eff. 5–1–01; CR 01–006: am. (1) (b) 11., Register August 2001 No. 548, eff. 9–1–01; CR 01–008: am. (1) (b) 4. and 5., Register October 2001 No. 550, eff. 4-1-02; CR 02-018: am. (3) (a) and (b) Register September 2002 No. 561, eff. 10-1-02; CR 03-018: am. (1) (b) 1., 5. 6., 8., 12. (intro.) and 13., cr. (1) (b) 14. to 16. Register November 2003 No. 575, eff. 5. 5. 12. (mod -045; am. (1) (b) f, r and recr. (3) (c) Register September 2004 No. 585, eff. 10–1–04; CR 05–031; am. (1) (b) 8. b., 15. a. and d. Register October 2005 No. 598, eff. 11-1-05; CR 06-012; am. (1) (b) 6.8, a. and b., 11., and 12. (intro.), cr. (1) (b) 8. c. Register December 2006 No. 612, eff. 4–1–07, except (1) (b) 6. eff. 2–1–07; CR 06–037; am. (1) (b) 2. Register June 2007 No. 618, eff. 7–1–07; CR 07-015: am. (1) (b) 15. (intro.) and a. Register September 2007 No. 621, eff. 2-1-08; CR 07-035: am. (1) (b) 15. Register April 2008 No. 628, eff. 5-1-08.

NR 10.145 Bobcat, fisher and otter. No person may hunt or trap, or attempt to hunt or trap, any bobcat, fisher or otter unless he or she possesses a current and valid permit from the department and any associated pelt tags for the area or unit in which he or she is hunting or trapping.

(1) HARVEST QUOTAS. The number of bobcat, fisher and otter permits issued annually shall be determined by the department. The department shall base its determination upon:

(a) Population estimates and trends.

(b) The population goals established in sub. (2).

(c) Trends in hunter or trapper success rates.

(2) POPULATION GOALS. (a) *Fisher*. The preharvest population goal for fisher management zones A, B, C, and D described under s. NR 10.01 (4) (dm) is one fisher per 2 square miles of fisher range.

(b) *Bobcat.* The preharvest population goal north of the state highway 64 is one bobcat per 10 square miles of bobcat range.

(c) *Otter*. The statewide preharvest population goal is 13,000 otter.

(3) APPLICATION AND ISSUANCE PROCEDURES. (a) *Forms*. Applications for permits shall be made on forms provided by the department.

(b) *Deadlines*. All permit applications shall be postmarked no later than the deadline dates indicated on the form or received by a department service center location on those dates to be considered for selection. The annual application deadlines may not be sooner than July 1.

Note: The department conducts extensive publicity on the application deadlines beginning several months prior to any deadline. Application deadline dates are published in news releases, the department Web site at www.dnr.wi.gov, license outlet handouts, and pertinent regulation pamphlets. Department service center hours may vary by location.

(c) *Application limit.* No person may apply for more than 1 permit for each species.

(d) *Random selection*. If the number of applications for permits exceeds the number of permits available, successful applicants shall be randomly selected.

(e) *Pelt tag issuance*. The department shall issue pelt tags to successful permit applicants as follows:

1. 'Oversubscribed zones.' If the number of applications for permits is equal to or more than the number of permits available, each successful applicant shall be issued a pelt tag.

2. 'Undersubscribed zones.' If the number of applications for permits is less than the number of permits available, the department may:

 Randomly issue successful applicants additional pelt tags; or

b. Make available to any person the remaining permits on a first-come, first-served basis; or

c. Use both procedures described in subd. 2. a. and b.

(4) TAGGING REQUIREMENTS. (a) *Field tagging*. When a bobcat, fisher or otter is killed and before it is carried by hand or transported in any manner, the person who trapped or killed the bobcat, fisher or otter shall immediately validate their pelt tag by slitting, tearing or punching the pelt tag in the manner indicated by the department and attach and seal the pelt tag to the animal in the manner indicated by the department. Failure to validate and attach and seal the pelt tag invalidates the permit. No person may tag a bobcat, fisher or otter that was trapped or killed by another.

(b) *Transportation and possession*. No person may transport or possess an unskinned bobcat, fisher, otter carcass, or a raw pelt of these species unless it has been tagged in accordance with par. (a).

(c) *Tag retention*. The pelt and registration tag shall remain attached to the pelt until removed by a fur dresser or taxidermist at time of preparation.

(5) RECORDING OF HARVEST. (a) 1. 'Bobcat, fisher and otter.' Unless authorized by the department, each person who has killed a bobcat, fisher or otter during the respective open season shall exhibit the pelt, separated from the rest of the carcass, to an authorized department representative no later than 5 days after the month of harvest.

(b) The department may require each person exhibiting a bobcat, fisher or otter pelt to exhibit and provide the skinned carcass to the department.

(c) *Department tagging*. The department shall inspect the pelt, and attach and lock a registration tag to the head portion of the pelt of all lawfully taken and possessed bobcat, fisher and otter.

(d) *Mounting*. Persons who intend to have a bobcat, fisher or otter mounted by a taxidermist may exhibit the bobcat, fisher or otter to the department for registration in whole carcass condition without separating the pelt and shall surrender the skinned carcass to the department within 30 days of registration.

(6) POSSESSION AND TRANSFER RESTRICTIONS. No person may:

(a) Possess raw bobcat, fisher or otter pelts after the 5th day following closure of the open season for each species and the respective opening date of the next trapping or hunting season without a registration tag attached and locked to the head of the animal.

(b) Transfer, give, trade, sell or purchase a raw pelt or unskinned carcass of any bobcat, fisher or otter pelt without a registration tag being attached and locked to the head portion of the pelt by the department in accordance with sub. (5) (c).

(7) SEASON CLOSURE. The secretary of the department may close a portion or all of any bobcat, otter or fisher season established in s. NR 10.01, upon a finding by the department that the harvest for that season will exceed the level authorized by the department under sub. (1). Closure shall become effective upon issuance of an order and publication in the official state newspaper.

History: Cr. Register, August, 1973, No. 212, eff. 9–1–73; am. Register, March, 1975, No. 231, eff. 3–1–75; am. Register, May, 1976, No. 245, eff. 8–15–76; r. and recr., Register, April, 1980, No. 292, eff. 5–1–80; renum. (1) to (3) to be (3) to (5) and (c). (1) and (2), Register, October, 1980, No. 298, eff. 11–1–83; renum. (1) to (3) to be (3) to (5) and (2), Register, September, 1983, No. 333, eff. 10–1–83; am. (1) (b), Register, October, 1980, No. 334, eff. 11–1–83; r. and recr. (3), Register, September, 1985, No. 357, eff. 10–1–85; r. and recr. (1) (b), Register, August, 1986, No. 368, eff. 9–1–86; r. and recr. (1) (c), Register, July, 1989, No. 403, eff. 8–1–89; r. and recr. Register, February, 1993, No. 446, eff. 3–1–93; r. and recr. (5) (a), Register, July, 1995, No. 475, eff. 8–1–95; am. (intro.), (3) (e) (intro.), 1., 2.a., (4) (a) and (c). Register, August, 1996, No. 488, eff. 9–1–96; am. (5) (a) 1., Register, October, 1997, No. 502 eff.

11–1–97; r. and recr. (2) (a), Register, October, 1997, No. 502, eff. 5–1–98; cr. (2) (c) and (7), Register, September, 1999, No. 525, eff. 10–1–99; except (7), eff. 3–1–00; am. (5) (a) 1., (d) and (6) (b), r. (5) (a) 2., Register, September, 2000, No. 537, eff. 5–1–01 except (6) (b), eff. 3–1–01; CR 03–015; am. (2) Register July 2003 No. 571, eff. 8–1–03; CR 04–046: am. (4) (c) Register September 2004 No. 585, eff. 10–1–04; CR 05–031: am. (intro.), (3) (b), (4) (b), (5) (a) 1. and (c) and (6) (b) Register October 2005 No. 598, eff. 11–1–05; CR 06–037; am. (4) (a) Register June 2007 No. 618, eff. 7–1–07.

NR 10.15 Horicon national wildlife refuge. (1) PRO-HIBITED METHODS. (a) *Firearm and bow possession*. Except as provided in this section, it shall be unlawful for any person to hunt or trap any wild animal or have in possession or under control any firearm unless the same is unloaded and enclosed within a carrying case or any bow and arrow unless the same is unstrung or enclosed in a carrying case, upon the area known as the Horicon national wildlife refuge.

(b) Unprotected animal control. Nothing in this section shall prohibit, prevent, or interfere with the U.S. fish and wildlife service, its deputies, agents, or employees in the destruction of unprotected wild animals as listed in s. NR 10.04.

(2) SHOTGUN SEASON. A shotgun season shall be established for hunting deer except for posted closed areas, pursuant to s. NR 10.01 (3).

(3) BOW AND ARROW SEASON. An open season for hunting deer with bow and arrow in areas designated by posted notice shall be established pursuant to s. NR 10.01 (3).

(4) SMALL GAME SEASON. (a) *Game birds and rabbits*. The open season for hunting upland game birds and rabbits shall begin as established by s. NR 10.01 (2) and (3), and continue through the end of the pheasant season each year pursuant to s. NR 10.01 (2) (c), and shall be subject to all other rules covering hunting set forth in this chapter.

(b) *Season closure*. With the written approval of the department, such season may be closed at any time upon request by the U.S. fish and wildlife service.

(5) TRAPPING. (a) *Furbearers*. With the written approval of the department, an open season may be declared for trapping fur bearing animals.

(b) *Permits*. If permits are required, they shall be issued by the U.S. fish and wildlife service.

(c) *Trap limits.* The legal number of traps allowed for each trapper shall be prescribed by the U.S. fish and wildlife service.

(d) *Other restrictions*. All other rules covering trapping are set forth in this chapter.

(6) WATERFOWL SEASON. No person may hunt waterfowl within 75 yards of the Horicon national wildlife refuge boundary during the open season for hunting waterfowl. For purposes of this section, the placement of decoys or shooting at waterfowl which are located within the 75–yard zone immediately outside of the refuge are allowed as long as the hunter does not discharge a firearm or bow and arrow from within that area when shooting at waterfowl.

History: 1–2–56; am. (2) (a) and r. (2) (b) to (e), Register, September, 1971, No. 189, eff. 10–1–71; am. (5), (6) and (7), Register, May, 1976, No. 245, eff. 8–15–76; am. (6), Register, January, 1977, No. 253, eff. 2–1–77; r. and recr. Register, August, 1979, No. 284, eff. 9–1–79; am. (5) (a), Register, September, 1983, No. 333, eff. 10–1–83; cr. (6), Register, July, 1988, No. 391, eff. 8–1–88; emerg. am. (6) eff. 8–31–06; CR 06–074; am. (6) Register December 2006 No. 612, eff. 1–1–07; emerg. am. (6), eff. 8–30–07; CR 07–055; am. (6) Register January 2008 No. 625, eff. 2–1–08.

Note: For a complete history of NR 10.15 see the history note for NR 10.15 as it appeared in Register, August, 1973.

NR 10.16 Necedah national wildlife refuge, Juneau county. Except as provided in subs. (1), (2), (3) and (4), it shall be unlawful for any person to take, catch, kill, hunt, trap or pursue any species of wild animal or bird at any time, or have in possession or under control any firearm unless the same is unloaded and enclosed within a carrying case, or any bow and arrow unless the same is unstrung or enclosed in a carrying case, upon that area known as the Necedah national wildlife refuge, Juneau county, Wisconsin. Nothing in this section shall prohibit, prevent or interfere with the U.S. fish and wildlife service, its deputies, agents or

employees in the destruction of unprotected wild animals as listed in s. NR 10.04.

(1) TRAPPING. Within the discretion of the U.S. fish and wildlife service, an open season for the taking of fur-bearing animals may be declared within the Necedah national wildlife refuge upon written approval of the department, which shall designate the species to be taken and establish opening and closing dates. Trapping on the Necedah national wildlife refuge shall be conducted under written permit from the U.S. fish and wildlife service. Such permit shall be subject to all the rules and regulations governing trapping set forth in this chapter.

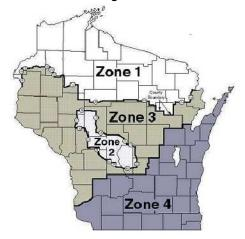
(2) BOW SEASON. An open season for hunting deer, and unprotected wild animals as listed in s. NR 10.04, with bow and arrow shall be established on the Necedah national wildlife refuge and said season shall be concurrent with the state–wide season for bow and arrow established in s. NR 10.01 (3) (e). Such open season shall be effective only in those areas on the Necedah national wildlife refuge designated by posted notices of the U.S. fish and wildlife service. No special permits shall be required, but hunting licenses and deer tag as required by statutes are necessary.

(3) FIREARM SEASON. An open season for hunting deer, and unprotected wild animals as listed in s. NR 10.04, with firearms shall be established on the Necedah national wildlife refuge and such season shall fall within the season established for the remainder of Juneau county in s. NR 10.01 (3) (e). Such open season shall be effective only on those areas on the Necedah national wildlife refuge designated by posted notice of the U.S. fish and wildlife service. No special permits shall be required, but hunting licenses and deer tag as required by statutes under s. NR 10.01 (3) (e) shall apply.

(4) TURKEY SEASON. An open season for hunting wild turkeys as listed in s. NR 10.01 (2) (f) is established on the Necedah national wildlife refuge, and such season shall be concurrent with the open season for hunting turkeys as described in s. NR 10.01 (2) (f). Such open season shall be effective only in those areas on the Necedah national wildlife refuge designated by posted notices of the U.S. fish and wildlife service. Hunting on the Necedah national wildlife refuge shall be restricted to only those persons holding a valid principal or guest turkey hunting permit issued by the department.

History: 1-2-56, am. (1) and (2), Register, August, 1956, No. 8, eff. 9-1-56; am. intro. par., (1) and (2), Register, August, 1957, No. 20, eff. 9-1-57; r. intro, par., (1) and (2), and recr. intro. par., (1) and (2), and recr. (3), Register, August, 1958, No. 32, eff. 9-1-58; am. (3), Register, September, 1959, No. 45, eff. 10-1-59; r. and recr., Register, August, 1962, No. 80, eff. 9-1-62; am. intro. par. and cr. (4), Register, March, 1967, No. 135, eff. 4-1-67; renum. to be NR 10.16, Register, June, 1970, No. 174, eff. 7-1-70; am. (4), Register, October, 1975, No. 238, eff. 11-1-75; am. Register, May, 1976, No. 245, eff. 8-15-76.

NR 10.20 Wolf management zones.



History: Cr. Register, September, 2000, No. 537, eff. 5–1–01.

NR 10.22 Sandhill wildlife demonstration area, Wood county. (1) PROHIBITED METHODS. It shall be unlawful for any person to take, catch, kill, hunt, trap or pursue any species of wild animal or bird at any time, or have in possession or under control any firearm unless the same is unloaded and enclosed within a carrying case or any bow and arrow unless the same is unstrung or enclosed in a carrying case upon that area known as the Sandhill wildlife demonstration area in Wood county, Wisconsin, except as provided in this section.

(2) SANDHILL OUTDOOR SKILLS CENTER. (a) *Purpose*. The primary purpose of the Sandhill outdoor skills center is to teach wildlife-related outdoor skills. Wildlife-related outdoor skills are those relating to fishing, hunting, viewing, tracking, trapping, photography, management, study and conservation of wildlife.

(b) *Demonstration area use*. The department may limit use of the Sandhill wildlife demonstration area to persons participating in outdoor skills training programs.

(c) *Training authorization*. Subject to state law and federal regulations, the department may modify or waive hunting, trapping and property use rules respecting participants in a Sandhill outdoor skills training program. The modification or waiver shall be writing delivered to each participant upon a finding that it is necessary to achieve the objectives of the training program and consistent with the purpose in par. (a).

(d) *Program participation limits*. The department may limit the number of participants and establish application deadlines and prerequisites for programs at the Sandhill outdoor skills center. The department shall publish any applicable participation limits and program prerequisites as a part of any training program application forms or program guides developed by the department.

(e) *Application procedures*. Applications to participate in any Sandhill outdoor skills center program shall be on forms supplied by the department. No person may submit more than one application per program. All applications shall be mailed or delivered to: Sandhill Outdoor Skills Center, Box 156, Babcock, WI 54413.

(f) *Participant selection*. If the number of qualified applicants exceeds the program participation limit, the department may select program participants using either a first–come, first–served or random selection process.

(g) *Fees.* The department may charge program participants fees equivalent to the costs of providing the program training. All fees shall be paid in advance of program participation.

(3) HUNTING. (a) *Permit restrictions*. No person may hunt on the demonstration area without first obtaining a permit issued by the department. Permits shall be issued without charge.

1. 'Effective dates.' Permits are valid only for the date of issue and shall be returned to the established check–out station immediately upon termination of hunting.

'Compartment limits.' All hunting is restricted to the type of game and compartment designated on the permit.

3. 'Quotas.' Daily hunting permits shall be limited by the department based upon environmental conditions and annual research objectives.

4. 'Exhibition required.' All harvested game shall be exhibited at the established check–out station as described on the permit.

5. 'Limitations.' Permits issued to an individual are not transferrable and may not be altered or defaced.

6. 'Reports.' Permit holders may be required to provide hunt information on department forms at the established check-out station.

(b) *Permit application procedures*. Any person possessing a valid Wisconsin hunting license may apply for a hunting permit.

1. 'Forms.' Application shall be made on department forms.

2. 'Issuance period.' Daily permits may be issued by the department at established check-in stations on a first-come, first-served basis or by random selection of mailed applications. Mailed applications are subject to the following restrictions:

a. No person may submit more than one application. Submission of more than one application shall disqualify the application permit eligibility.

b. Group applications up to and including 4 hunters will be honored provided each applicant completes the application form and all forms are submitted in one envelope marked "group application" on the outside.

3. 'Self-completed permits.' Applications for hunting any game species except deer shall be completed by the applicant in person the day of the hunt. The self-completed permit portion of the application shall be retained by the applicant until the hunt is completed.

4. 'University of Wisconsin research.' Permits may be issued to the university of Wisconsin for research purposes under a cooperative agreement with the department.

5. 'Waiting procedure.' Hunters waiting to apply for permits shall form a single line. Each vehicle in line may contain no more than 5 applicants and shall be occupied at all times by all persons applying for permits that day.

(c) *Season and bag limits.* The hunting season and bag limits for all game species are established in s. NR 10.01 and may continue no longer than the Sunday immediately prior to the deer season established in subd. 2. with the following exceptions:

1. 'Rabbits and hares.' Snowshoe hare and cottontail rabbit hunting shall open on the Saturday nearest September 15.

 'Deer.' Deer hunting shall be established at the discretion of the department and continue until the annual harvest objective is obtained. The sex and type of legal deer shall be established by permit.

3. 'Extended seasons.' The seasons for any game species may be resumed at the discretion of the department and continue through December 31.

(d) *Hunting hours*. The hunting hours for all species shall be the hours established in s. NR 10.06.

(e) *Information*. Information on the availability of hunting and trapping permits, permit application procedures, species which may be taken and other applicable conditions of taking on the demonstration area for each calendar year, except for extended seasons, shall be made available by the department at the demonstration area, district and Madison offices no later than August 1 of that year. Information relating to extended seasons shall be made available in the same manner prior to the extended season opening.

(f) *Deer hunting rule compliance*. Except as provided otherwise in this section or in a permit issued under this section, the permittee shall comply with all hunting, tagging, transportation and registration rules specified under ch. NR 10 and ch. 29, Stats. Permittees who fail to comply with these rules shall be subject to the penalty applicable to the appropriate ch. NR 10 or ch. 29, Stats., violation.

(g) Additional restrictions. The department may list additional restrictions on a permit and the permittee shall comply with all additional restrictions.

(h) *Exemptions*. The department may exempt a person by permit from any of the requirements of ch. NR 10 or ch. 29, Stats.

(4) TRAPPING. (a) *Permits*. Trapping will be allowed by permit only and may be issued on a seasonal basis dependent upon furbearer population levels.

(b) Annual assessment. Each year the department shall determine:

- 1. The number of permits to be issued.
- 2. The number of animals to be harvested.
- 3. The time when such trapping may take place.
- 4. The deadline date for receipt of applications.

5. Such additional restrictions as are necessary to preserve, protect and utilize the furbearing resources on this area.

Register April 2008 No. 628

(c) *Permit selection procedure.* If applications for permits exceed the number of permits available, random selection shall be used to determine successful applicants.

History: Cr. Register, September, 1962, No. 81, eff. 10-1-62; r. and recr. Register, August, 1963, No. 92, eff. 9-1-63; r. and recr. (2), Register, August, 1964, No. 104, eff. 9-1-64; am. (2) (a), Register, August, 1965, No. 116, eff. 9-1-65; am. (2) (a), Register, August, 1966, No. 128, eff. 9-1-66; am. (2) (a), Register, August, 1966, No. 128, eff. 9-1-65; r. and recr. (2), Register, August, 1966, No. 152, eff. 9-1-65; r. and recr. (2) (intro. par.) and (a), Register, August, 1968, No. 152, eff. 9-1-65; r. and recr. (2), Register, August, 1969, No. 164, eff. 9-1-69; renum. to be NR 10.22; r. and recr. (2) intro. par. and (a); cr. (2) (h), Register, June, 1970, No. 174, eff. 7-1-70; am. (1) and (2), Register, July, 1971, No. 187, eff. 8-1-71; r. and recr., Register, August, 1972, No. 200, eff. 9-1-72; am. Register, August, 1973, No. 212, eff. 9-1-73; am. (2) (b), Register, March, 1975, No. 231, eff. 3-1-75; am. (b) and (c), Register, May, 1977, No. 257, eff. 6-1-77; r. and recr. (2) (a), (b) and (c), Register, July, 1977, No. 259, eff. 8-1-77; cr. (3), Register, May, 1978, No. 269, eff. 6-1-78; am. (2) (b) 3.a., Register, October, 1978, No. 274, eff. 11-1-78; am. (2) (b) (intro.), 1. and 2. and (2) (c), r. and recr. (2) (b) 3.a. end (2) (c), Register, October, 1980, No. 298, eff. 11-1-80; r. and recr. (2) (b) 3.a., Register, Cotober, 1981, No. 310, eff. 11-1-81; am. (2) (a), (b) 3.a. and b., Register, September, 1982, No. 321, eff. 10-1-82; am. (2) (a) (a), (b) 3.a. and b., Register, September, 1982, No. 321, eff. 10-1-84; am. (2) (a), (b) 3.a., and recr. (2) (b) 3.a., cr. (2) (f), Register, Cotober, 1983, No. 334, eff. 11-1-83; r. and recr. (2) (c) 4. to be 3., Register, August, 1984, No. 345, eff. 10-1-84; am. (2) (a) 2., r. (2) (c) 3., renum. (2) (c) 4. to be 3., Register, August, 1986, No. 368, eff. 9-1-86; renum. (2) and (3) to be (3) and (4), cr. (2), Register, September, 1991, No. 429, eff. 10-1-91; CR 04-046: cr (3) (f), (g) and (h) Register Sept

NR 10.23 Grand River experimental hunting area. (1) DESCRIPTION. The area described in s. NR 11.02 (6) and (7), shall be called the Grand River experimental hunting area.

(2) RESTRICTIONS. (a) It shall be unlawful for any person to take, catch, kill, hunt, trap or pursue any species of wild animal or bird at any time, or have in possession or under control any firearm unless it is unloaded and enclosed within a carrying case or any bow unless it is unstrung or enclosed in a carrying case upon that area known as the Grand River experimental hunting area except as provided in this section.

(b) Hunting in the Grand River experimental hunting area shall be from blinds as may be located on the area by the department. The department may further limit the number of blinds to be occupied each day.

(3) PERMIT AND TAG REQUIREMENT. In order to hunt Canada geese pursuant to this section, the applicant must comply with s. NR 10.01 (1) (L) and possess a special goose blind permit issued by the department.

(a) A goose blind application shall be completed and submitted by the applicant on a $3'' \times 5''$ postcard bearing the name, address and current year hunting license number of each applicant.

(b) Applications must be received by the department no later than September 10 of each year.

(c) No more than 2 persons may apply on a single application card.

(d) It shall be unlawful for any person to submit more than one application per year or an application containing false information.

(4) REGISTRATION. (a) Each permit issued shall be validated by the department registration station located on the area prior to occupying any blind.

(b) Registration station hours shall begin one hour before the start of hunting hours. Hunters shall report to such station immediately after the close of hunting hours each day as established in sub. (6).

(c) All blinds will be assigned by one-half hour prior to shooting hours. Permittees numbered 1–20 who do not report prior to this time period shall be assigned blinds as they become available on a first-come, first-served basis.

(d) The department shall assign blinds by random selection at the registration station.

(e) Permits shall be returned to the registration station immediately upon completion of the permittee's hunt and all Canada geese bagged shall be presented for registration.

(5) GOOSE BLIND PERMIT RESTRICTIONS. (a) Goose blind permits shall be valid for a single, specified date and entitle each permittee to the daily bag limit of Canada geese.

(b) No more than 2 persons shall hunt from any blind.

(c) It shall be unlawful to hunt from any blind except those assigned to the hunter by the department.

(d) Goose blind permits are not transferable or replaceable and shall not be reused, altered or defaced.

(e) Permits and numbers assigned to such permits shall be issued on a random basis with priority of use as follows:

1. Thirty permits shall be issued for each day.

2. Permits numbered 1–20 shall be validated first each day pursuant to sub. (4).

3. Permits numbered 21–30 shall be validated as blinds become available.

(6) SEASON AND HUNTING HOURS. (a) The open season for hunting Canada geese shall begin October 2 and continue through November 16.

(b) The commencement of the daily hunting hours shall conform to those in s. NR 10.06 except that hunting hours shall terminate at noon each day unless otherwise indicated by signs posted at the registration station.

(7) Dogs are not permitted on the experimental hunting area described in sub. (1).

History: Cr. Register, December, 1978, No. 276, eff. 1–1–79; correction in (1) made under s. 13.93 (2m) (b) 7., Stats., Register, August, 1999, No. 524; correction in (1) was made under s. 13.93 (2m) (b) 7., Stats., Register August 2001 No. 548.

NR 10.24 Bong state recreation area hunting zone. (1) DESCRIPTION. The area described in s. NR 45.13 (17) (a) 1., shall be called the hunting zone.

(2) RESTRICTIONS. (a) *General prohibition*. No person may take, catch, kill, hunt, trap or pursue any species of wild animal at any time, or have in possession or under control any firearm unless it is unloaded and enclosed within a carrying case or any bow unless it is unstrung or enclosed within a carrying case in the hunting zone except as provided in this section.

(b) *Firearms.* All rifles and pistols, except starter pistols loaded with blanks, are prohibited except when they are transported unloaded and enclosed within a carrying case in a vehicle or automobile.

(c) *Other hunting methods*. Methods of hunting other than by use of rifles and pistols shall comply with those established in this chapter.

(3) PERMIT AND TAGS. (a) *General prohibition*. No person may hunt or trap within the hunting zone without first obtaining a permit issued by the department.

(b) *Limitations*. Permits and associated carcass tags are not transferable or replaceable and are valid only for the date and area specified on the permit.

(c) Daily hunting permits shall be issued as follows:

1. During the first 2 days of the pheasant season, the number of daily hunting permits issued to individuals may not exceed 300.

2. Beginning with the 3rd day of the pheasant season, the number of daily hunting permits issued to individuals may not exceed 300 until 11:30 a.m. After 11:30 a.m., additional hunting permits may be issued on a first-come, first-served basis.

3. During the pheasant season, a maximum of 250 permits may be reserved for pheasant hunting.

(d) *Waterfowl*. Until the pheasant season opens, no more than 16 waterfowl permits may be issued each day for the area north of state highway 142.

(e) *Trapping*. The number of seasonal trapping permits may not exceed 10.

(f) *Legal game*. Permits are only valid for hunting or trapping the species specified on the permit.

(g) *Disposal.* Permits and unused carcass tags shall be returned to a department check–out station immediately upon termination of hunting.

(4) RESERVATIONS. (a) *Application period*. Hunting and trapping permit reservations may be obtained by applying on department forms between August 1 and August 31 each year.

(b) *Application limit*. No one may submit more than one application for a single date.

(c) *Random selection*. If the number of applications exceeds the number of permits available, a random drawing shall select successful applicants.

(d) *Application after deadline*. Applications received after August 31 shall be approved on a first-come, first-served basis if permits are available. Applications may be made in person, by mail or by telephone a minimum of 2 days prior to the desired hunting date.

(e) *Reservation limit.* No person may receive more than 5 waterfowl and 5 pheasant hunting reservations per season.

(f) *Check-in deadline*. Any person who obtains a hunting permit reservation and arrives at the department's check-in station after the opening of hunting hours shall forfeit such reservation. Any person with a waterfowl hunting permit reservation shall report at the department's check-in station no later than one-half hour before the opening of hunting hours or forfeit the reservation. Any person may obtain a daily permit on a first-come, firstserved basis provided a permit is available.

(g) *Other standards*. All hunting permits are reservable and nontransferable.

(5) HUNTER IDENTIFICATION. Armbands or other means of identification issued with permits shall be worn on the outermost garment at all times and shall be returned to a department check–out station immediately upon termination of hunting.

(6) SEASON AND HOURS. (a) *General restrictions*. The open season and limits for hunting and trapping are established in s. NR 10.01, except the pheasant limits which shall be:

1. Daily bag—one, either sex for the first 2 days; 2, either sex, thereafter.

2. Possession—one the first day and double the daily bag limit thereafter.

(b) *Waterfowl and deer hours*. The daily opening of hunting hours for waterfowl and deer are established in s. NR 10.06.

(c) *Pheasant season exception.* The daily opening of hunting hours shall be in accordance with ss. NR 10.01 and 10.06 except during the pheasant season. During the pheasant season the daily opening of hunting hours shall be as follows:

1. Waterfowl and deer hunting shall be in accordance with ss. NR 10.01 and 10.06.

2. Pheasant hunting and all other species except waterfowl and deer hunting:

a. The Saturday nearest October 17—in accordance with ss. NR 10.01 and 10.06.

b. The Sunday nearest October 17 and continuing through the end of the pheasant season as established in s. NR 10.01 (2) (c)-9:00 a.m.

(d) *Special closure*. The daily closing of hunting hours for all species is established in s. NR 10.06 except during pheasant season when all hunting except waterfowl south of state highway 142 and archery deer shall end at 2:00 p.m. after the Saturday nearest October 17.

(e) *Trapping hours*. Trapping hours shall be the hours established in s. NR 10.13 (3).

(7) PHEASANT HUNTING. (a) *Tagging*. When a pheasant is killed and before it is carried by hand or transported in any manner, the hunter shall completely attach to the bird's leg a carcass tag issued by the department.

(b) *Tag retention*. The carcass tag shall remain attached to the pheasant until it is prepared for consumption.

(8) WATERFOWL HUNTING SOUTH OF STATE HIGHWAY 142. (a) *Blind requirement.* Hunting shall be restricted to blinds or locations assigned by the department except for the retrieval of crippled waterfowl. In assigned locations without a department blind, the hunter may assemble a blind using existing natural vegetation at the assigned site or use a portable blind. Individuals are required to hunt within 20 feet of the blind. All portable blinds shall be removed at the end of the day.

(b) *Blind limitation.* No more than 2 persons may hunt from any blind or location assigned by the department.

(9) TRAPPING. (a) *Permit duration*. Trapping permits are valid for the entire season.

(b) *Other limitations*. Areas shall be determined by the department and no more than one permittee or helper may trap in any one area.

History: Cr. Register, August, 1981, No. 308, eff. 9-1-81; r. and recr. (3) (c), (4) (g) and (6) (a) and (b), am. (3) (g), (4) (a), (d), (e) and (f), renum. (6) (c) to (6) (e), cr. (6) (c) and (d), Register, August, 1984, No. 344, eff. 9-1-84; am. (3) (c) 2. and (6) (c) 2. b. r. (6) (c) 3., Register, August, 1984, No. 378, eff. 7-1-87; am. (4) (f), Register, July, 1989, No. 403, eff. 8-1-89; am. (1), Register, September, 1991, No. 429, eff. 10-1-91; am. (6) (b) 2. b. and (d), r. (6) (b) 2. c. Register, August, 1994, No. 464, eff. 1-1-95; am. (8) (a) and (b), Register, September, 1999, No. 525, eff. 10-1-99; CR 02–018: am. (3) (c) 1., 2. and (6) (a) 1. Register September 2002 No. 561, eff. 10-1-02; CR 05–031: am. (8) (a) Register October 2005 No. 598, eff. 11-1-05.

NR 10.25 Wild turkey hunting. (1) LICENSES, STAMPS AND CARCASS TAGS. (a) *Authorization to hunt.* 1. Except as provided under subd. 2., no person may hunt wild turkey unless he or she possesses a wild turkey hunting license and stamp issued by the department and turkey carcass tag issued by the department or Ft. McCoy military reservation. All licenses, stamps and carcass tags shall be valid for the current hunting season.

2. Persons possessing a senior citizen recreation card issued prior to January 1, 1992 do not need to possess a turkey hunting license or stamp.

(b) Landowner preference. Qualified Wisconsin resident landowners or persons assigned eligibility under s. 29.164, Stats., may request first preference when applying for authorization to hunt wild turkeys provided the zone applied for:

1. Is open to wild turkey hunting.

2. Contains at least 50 acres in one parcel owned by the Wisconsin resident applicant.

(c) *License application procedures*. Persons applying to hunt wild turkeys on the Ft. McCoy military reservation shall apply to that facility. All other applicants shall apply for a turkey hunting license as follows:

1. Application for authorization to purchase a turkey hunting license shall be made on forms provided by the department.

2. All fall and spring hunting season applications shall be postmarked no later than the deadline dates indicated on the form or received by a department service center location on those dates to be considered for selection. The annual deadlines may not be sooner than July 1.

Note: The department conducts extensive publicity on the application deadlines beginning several months prior to any deadline. Application deadline dates are published in news releases, the department Web site at www.dnr.wi.gov, license outlet handouts, and pertinent regulation pamphlets. Department service center hours may vary by location.

3. If a maximum of 4 persons wish to hunt together, each shall complete an application form for individual licenses. The group application shall be treated as one application for purposes of random selection or consideration for a license. Landowner preference may be requested by group applicants provided all individuals are eligible under par. (b).

(d) *Licensee selection procedures*. If the number of applications for licenses for a wild turkey hunting zone and time period exceeds the available quota of licenses, successful applicants shall be randomly selected in accordance with any statutorily established landowner preference system.

(e) *License purchase requirement*. Except for persons who purchase a license in accordance with par. (f) 2., no person may purchase a turkey hunting license without presenting the license vendor with the department–issued purchase authorization.

(f) *Carcass tag issuance*. 1. 'Oversubscribed zones and time periods.' Each successful applicant for a turkey hunting license shall be issued a carcass tag by the department.

2. 'Undersubscribed zones and time periods.' If the number of applications for licenses for a wild turkey hunting zone is less than the available quota of licenses, the department may make available to any person the remaining carcass tags for the zone and time period for purchase on a first-come, first-served basis at a rate of one carcass tag per day per person.

(g) License and carcass tag restrictions. 1. Except for youths participating in the youth turkey hunt established in s. NR 10.01 (2) (f) 4., licenses and carcass tags issued under this section are only valid for the zone and time period indicated on the carcass

tag. Carcass tags used during the youth turkey hunt are valid only for the zone indicated on the carcass tag, but are not limited to the time period indicated on the carcass tag.

2. Licenses or carcass tags issued under this section may not be transferred to or used by any person other than licensee.

3. Persons successful in obtaining a turkey license and tag for any numbered zone and time period under par. (f) 1. are not eligible to receive a Ft. McCoy military reservation turkey hunting license.

Note: Any person may apply for a state and Ft. McCoy wild turkey hunting license simultaneously. The Ft. McCoy drawing of successful applicants will occur after successful state applicants are listed by the department. As a result, Ft. McCoy officials will be able to reject Ft. McCoy applicants appearing on the department list.

(2) TAGGING PROCEDURE. (a) *Carcass tag use*. In wild turkey hunting zones, when a wild turkey is killed and before it is carried by hand or transported in any manner, the hunter shall:

1. Validate the license and carcass tag by tearing or cutting the carcass tag in the manner indicated by the department. Failure to follow the validation procedure in this manner invalidates the license and carcass tag.

2. Attach the carcass tag to the leg of the turkey using a wire, string or similar fastener.

(b) *Transportation and possession*. 1. No person may possess or transport a wild turkey taken in any wild turkey hunting zone established in s. NR 10.29 unless the person has lawfully killed and tagged it as required.

2. No person may remove or allow the removal of the validated carcass tag from the turkey prior to registration.

3. No person may possess a validated turkey carcass tag while hunting that is not attached to a lawfully killed wild turkey.

(3) REGISTRATION. A person who possesses a wild turkey killed in a wild turkey hunting zone shall exhibit and register the bird at a department registration station as follows:

(a) Spring season. A wild turkey taken during the spring seasons established in s. NR 10.01 (2) (f) shall be registered no later than 5:00 p.m. on the day after it was killed.

(b) *Fall season*. A wild turkey taken during the fall season established in s. NR 10.01 (2) (f), shall be registered no later than 5:00 p.m. of the day after it was killed.

(4) RESTRICTIONS. No person may hunt wild turkeys:

(a) By any means other than a shotgun or muzzle–loading shotgun fired from the shoulder or a bow and arrow.

(b) By the use or aid of recorded or electrically amplified bird calls or sounds or imitations thereof, or while in possession of any type of device that produces recorded or electronic amplifications of bird calls or sounds.

(c) With the aid of dogs, except during the open season for hunting turkeys described in s. NR 10.01 (2) (f) 2. in Crawford, Jackson, Juneau, La Crosse, Monroe, Richland, Sauk, Vernon and Wood counties in 2007 and 2008.

(d) With live or electronic decoys for the purposes of enticing wild turkeys.

(f) From or across a highway or within 50 feet of the center of the roadway, pursuant to s. 167.31 (4) (e), Stats.

Note: For the purpose of s. 167.31 (4) (e), Stats., small game does include wild turkeys.

(5) HARVEST QUOTA. The number of wild turkey hunting licenses or carcass tags issued annually for the spring and fall seasons shall be determined by the department. The department shall base its determination for each wild turkey hunting zone upon;

(a) The abundance and distribution of wild turkeys;

(b) Trends in hunter success rates;

(c) Hunter distribution and density; and

(d) Zone size and forested acreage.

History: Cr. Register, March, 1966, No. 123, eff. 4–1–66; r. and recr. Register, March, 1967, No. 135, eff. 4–1–67; am. (3), (5) and (7) (a), Register, March, 1968, No. 147, eff. 4–1–68; renum. to be NR 10.25, Register, June, 1970, No. 174, eff. 7–1–70; r. and recr., Register, November, 1982, No. 323, eff. 12–1–82; am. (1) (c) 2. and (3), Register, March, 1985, No. 351, eff. 4–1–85; r. and recr. (1) (c), Register, August, 1986, No. 368, eff. 9–1–86; am. (1) (a), (2) (a) (intro.), (b) and (3), Register, July, 1988, No. 391, eff. 8–1–88; r. and recr. (1) (c) 2. and 3. and (3), cr. (1) (c) 4., Register, October, 1988, No. 394, eff. 1–1–89; am. (1) (a), r. and recr. (1) (c) (intro.), cr. (1) (e) 3., Register, March, 1989, No. 399, eff. 4–1–89; cr. (4) (e), Register, July 1990, No. 415, eff. 8–1–90; am. (1) (c) 2. and 3., Register, January, 1991, No. 421, eff. 2–1–91; cr. (5) Register, June, 1991, No. 426, eff. 7–1–91; am. (1) (c) (intro.), 90-1

Register, September, 1991, No. 429, eff. 10–1–91; r. and recr. Register, June, 1992, No. 438, eff. 7–1–92; am. (1) (c) 3. and (3) (a), Register, August, 1994, No. 464, eff. 9–1–94; am. (3) (a), r. and recr. (4) (e), Register, September, 1998, No. 513, eff. 10–1–98; CR 02–018; r. (1) (a) 3., am. (1) (c) 3. Register September 2002 No. 561, eff. 10–1–02; CR 04–046; am (2) (a) 1. and 2., cr. (4) (f) Register September 2004 No. 585, eff. 10–1–04; CR 05–017; am. (4) (d) Register October 2005 No. 598, eff. 11–1–05; CR 06–012; am. (1) (c) 2., r. and recr. (2) (b), and r. (4) (e) Register October 2005 No. 598, eff. 11–1–05; CR 06–012; am. (1) (d), (e), (f) 2. (intro.), (g) 1. and 3., r. (1) (f) 2. a. to c., r. and recr. (4) (b) Register December 2006 No. 612, eff. 2–1–07; CR 07–015; am. (4) (c) Register September 2007 No. 621, eff. 10–1–07.

NR 10.26 Sharp-tailed grouse hunting. (1) PERMITS AND CARCASS TAGS. (a) *Authorization to hunt*. No person may hunt sharp-tailed grouse unless he or she possesses a valid sharptailed grouse hunting permit and carcass tag issued by the department, in addition to an approval authorizing small game hunting.

(b) *Permit application procedures*. Persons applying to hunt sharp-tailed grouse shall apply for a sharp-tailed grouse hunting permit as follows:

1. Application for a sharp-tailed grouse hunting permit shall be made on an application form provided by the department.

2. All applications shall be postmarked no later than the deadline dates indicated on the application form or received by a department service center location on those dates to be considered for selection.

Note: The department conducts extensive publicity on the application deadlines beginning several months prior to any deadline. Application deadline dates are published in news releases, the department Web site at www.dnr.wi.gov, hunting license outlet handouts, and pertinent hunting regulation pamphlets. Department service center hours may vary by location.

3. If a maximum of 4 persons wish to hunt together, each shall complete an application form for individual permits and submit them together in a single envelope clearly marked "group application" on the outside. The group application shall be treated as one application for purpose of random selection or consideration for a permit. If a group contains persons who unsuccessfully applied for sharp-tailed grouse hunting permits in the previous year, and persons who successfully applied or did not apply for sharp-tailed grouse permits the previous year, the group will be placed in the preference category of those who successfully applied in the previous year.

(c) Permittee selection procedures for oversubscribed units.
If the number of applications for permits for a management unit exceeds the number of available permits in that unit, successful applicants shall be randomly selected according to the preference system established in s. 29.192 (2), Stats.
(d) Carcass tag issuance. 1. 'Oversubscribed units.' Each

(d) *Carcass tag issuance*. 1. 'Oversubscribed units.' Each successful applicant for a sharp-tailed grouse hunting permit shall be issued a carcass tag by the department.

2. 'Undersubscribed units.' If the number of applications is less than the available permits for a management unit, the department may:

a. Randomly issue successful applicants additional carcass tags; or

b. Make available to any person the remaining permits for the unit on a first-come, first-serve basis; or

c. Use both procedures described in subd. 2. a. and b.

(e) *Permit and carcass tag restrictions.* 1. Permits and carcass tags issued under this section are only valid for the unit indicated on the permit during the open season established for sharp-tailed grouse.

2. Permits or carcass tags issued under this section may not be transferred to or used by any person other than the permittee.

(2) TAGGING PROCEDURE. (a) *Carcass tag use*. When a sharp-tailed grouse is killed and before it is carried by hand or transported in any manner, the hunter shall:

1. Immediately validate the carcass tag in the manner indicated by the department on the carcass tag. Failure to follow the validation procedure in this manner invalidates the tag.

2. Completely attach and seal the carcass tag around the leg of the sharp-tailed grouse in the manner indicated by the department on the carcass tag.

(b) *Transportation and possession*. No person may possess or transport a sharp-tailed grouse unless the person has lawfully killed and tagged it.

(3) HARVEST QUOTA. The number of sharp-tailed grouse hunting permits or carcass tags issued annually for units described in s. NR 10.28 shall be based on the annual sharp-tailed grouse harvest quotas established for these units. The department shall base its determination of the annual harvest quota for each unit upon:

(a) The estimated size and distribution of sharp-tailed grouse populations.

(b) Trends in sharp-tailed grouse hunter numbers and hunter success rates.

(c) A maximum allowable harvest of no more than 25% of the projected fall population.

History: Cr. Register, June, 1997, No. 498, eff. 7–1–97; CR 05–031: am. (1) (b) 2. Register October 2005 No. 598, eff. 11–1–05.

NR 10.275 State park small game and migratory game bird hunting. No person may hunt game species listed in s. NR 10.01 (1), (2) (a), (c), (e), (g), (3) (a), (bt), (c), (f) or (h) on the state owned portions of state parks except as provided in this section. Portions of the properties listed may be posted closed to small game and migratory bird hunting.

(1) SMALL GAME AND MIGRATORY GAME BIRD HUNTING SEA-SONS. (a) *Small game*. Hunting is allowed for small game in Governor Dodge, Mill Bluff and Mirror Lake state parks during the seasons specified in s. NR 10.01 (2) (a), (c), (e), (g), (3) (a), (bt), (c), (f) and (h).

(b) *Migratory game birds.* 1. Migratory game bird hunting for the species specified in s. NR 10.01 (1) is allowed in Governor Dodge and Mill Bluff state parks from November 1 through December 15 or until the seasons established in s. NR 10.01 (1) conclude, whichever occurs first.

2. Migratory game bird hunting is allowed in Mirror Lake state park during the seasons specified in s. NR 10.01 (1).

(2) RESTRICTIONS. (a) *Firearms*. Rifles and pistols are prohibited for small game and migratory game bird hunting.

(b) *Hunting hours.* 1. The hunting hours for pursuing small game at Governor Dodge, Mill Bluff and Mirror Lake state parks shall be the same as the hours established in s. NR 10.06 (5) except that hunting hours will close at 12:00 noon daily.

2. The hunting hours for pursuing migratory game birds at Governor Dodge and Mill Bluff state parks shall be the same as the hours established in s. NR 10.06 (5) except that hunting hours shall close at 12:00 noon daily.

3. The hunting hours for pursuing migratory game birds at Mirror Lake state park shall be the same as the hours established in s. NR 10.06 (5).

(c) *Other hunting methods.* Dogs shall be kept on a leash not more than 8 feet long and under control at all times in all areas within the state parks listed in sub. (1) except when pursuing, hunting or retrieving game species authorized for hunting by the department, other than deer and turkey, in designated areas open to hunting in Governor Dodge, Mill Bluff and Mirror Lake state parks.

(3) PERMITS AND REGISTRATION GENERAL PROHIBITIONS. (a) No person may hunt small game or migratory game birds in Governor Dodge, Mill Bluff and Mirror Lake state parks without first obtaining a permit issued by the department.

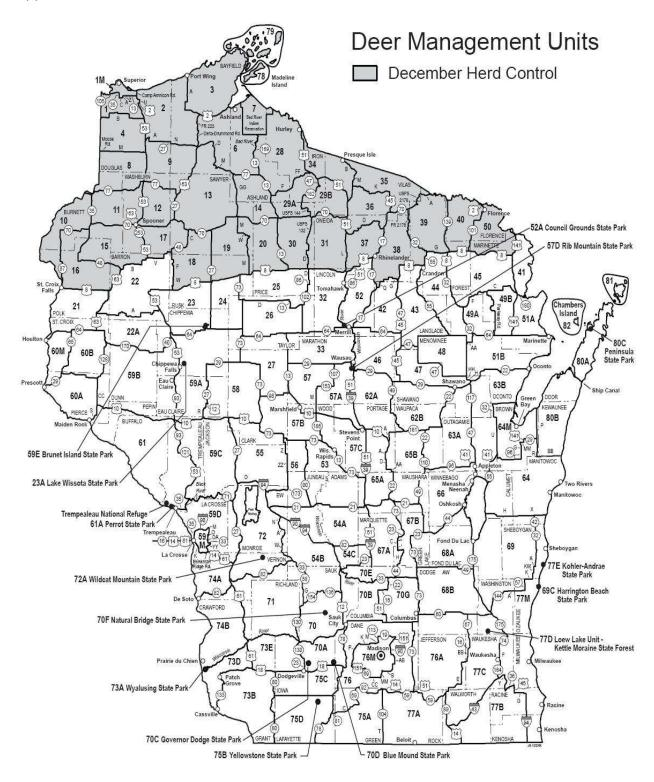
(b) No person may hunt without first providing information in writing required by the department at a designated location at the state park property.

History: CR 02–089: cr. Register February 2003 No. 566, eff. 3–1–03; CR 04–046: am (1) (b) 1. and (2) (b) Register September 2004 No. 585, eff. 10–1–04; CR 05–102: am. (1) (a), (b) 1., (2) (c) and (3) (a) Register June 2006 No. 606, eff. 7–1–06; CR 07–035: am. (1) (b) 1., (2) (b) 1. and 2. Register April 2008 No. 628, eff. 5–1–08.

90-2

NR 10.28 Deer population management units. Deer population management units are established as designated on the following maps:

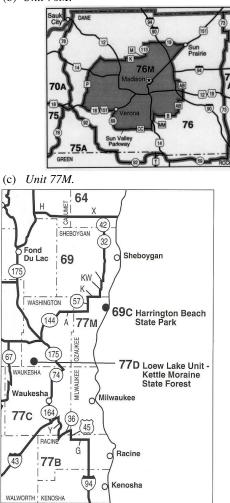
(1) STATEWIDE DEER MANAGEMENT UNITS.



DEPARTMENT OF NATURAL RESOURCES

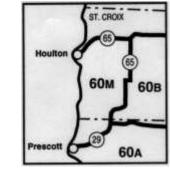
- (2) METROPOLITAN DEER MANAGEMENT UNITS. (a) Unit 59M.
 - 61 Black River Trempaleau (a) 59D (b) 59D (c) 59D (

(b) Unit 76M.

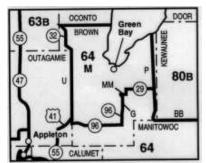


Note: The metropolitan deer management units are also indicated on the statewide deer management map in sub. (1). They are shown separately in this subsection for purposes of map clarity.

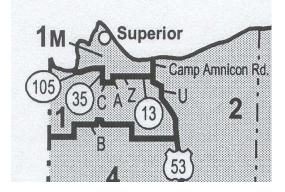
(d) Unit 60M.



(e) Unit 64M.

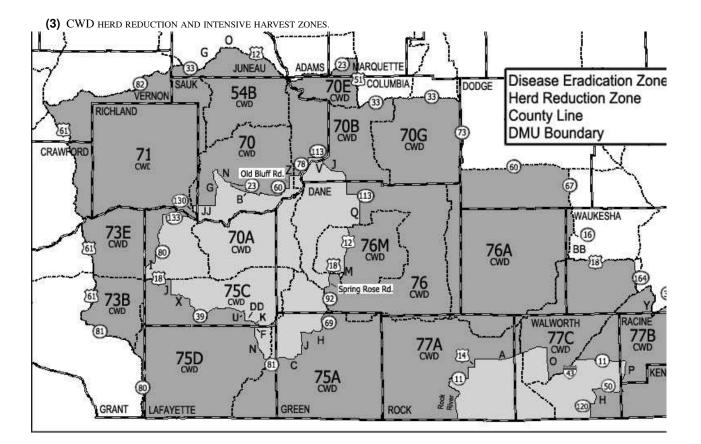


(f) Unit 1M.



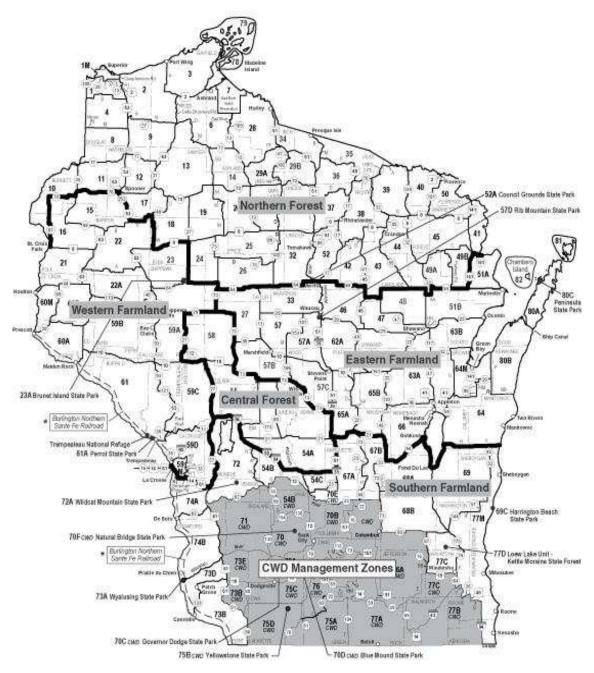
WISCONSIN ADMINISTRATIVE CODE

90-4



(4) Deer management regions

Deer Management Regions

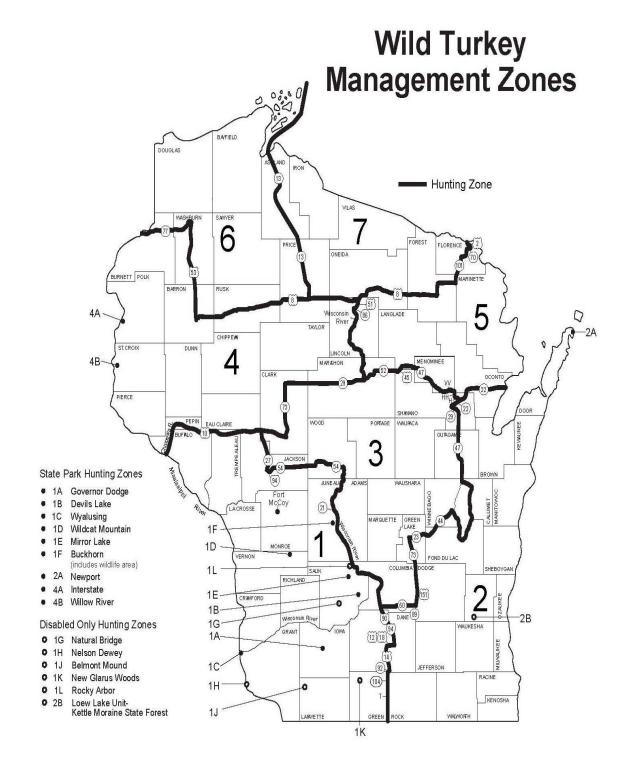


History: Cr. Register, August, 1964. No. 104, eff. 9-1-64; am. map. Register, August, 1968, No. 152, eff. 9-1-68; r. and recr. Register, August, 1969, No. 164, eff. 9-1-69; renum. to be NR 10.24; am. (1), Register, June, 1970. No. 174, eff. 7-1-70; am. (1), and map Register, August, 1971. No. 188, eff. 9-1-71; am. (1). Register, September, 1972. No. 201, eff. 10-1-72; am. (1), Register, Gotober, 1977, No. 262, eff. 11-1-77; renum. from NR 10.24 and am., Register, September, 1976, No. 251, eff. 12-1-76; am. Register, October, 1977, No. 262, eff. 11-1-77; renum. from NR 10.24 and am., Register, September, 1979, No. 285, eff. 10-1-79; r. and recr. Register, October, 1981, No. 310, eff. 11-1-81; emerg. am. eff. 9-9-82; r. and recr. Register, October, 1983, No. 334, eff. 11-1-83; r. and recr. Register, October, 1984, No. 346, eff. 11-1-84; r. and recr. Register, July, 1985, No. 355, eff. 8-1-85; r. and recr. October, 1985, No. 358, eff. 11-1-85; r. and recr. Register, October, 1986, No. 370, eff. 11-1-86; r. and recr. October, 1989, No. 406, eff. 11-1-89; am. map. Register, September, 1990, No. 471, eff. 10-1-90; r. and recr. (October, 1986, No. 370, eff. 11-1-89; and recr. (1), cr. (2) (d) and (e), Register, October, 1997, No. 520, eff. 11-1-97; r. and recr. (1) Register, July, 1998, No. 511, eff. 8-1-98; r. and recr. (1), cr. (2) (d) and (e), Register, October, 1977, No. 502, eff. 11-1-97; r. and recr. (1) Register, July, 1998, No. 511, eff. 8-1-98; r. and recr. (1), cr. (2) (d) and (e), Register, Jup 2002 No. 559, eff. 8-1-00; r. and recr. (1) Register September 2002 No. 552, eff. 10-1-02; CR 02-018; cr. (2) (f) Register September 2002 No. 556, eff. 10-1-02; CR 03-016; cr. (3) Register August 2003 No. 572, eff. 9-1-03; CR 04-020; r. and recr. (3) Register August 2004 No. 584, eff. 9-1-04; CR 04-091: r. and recr. (1) Register Jup 2005 No. 598, eff. 5-1-05; CR 05-016; r. and recr. (3) Register August 2004 No. 584, eff. 9-1-04; CR 04-091: r. and recr.

WISCONSIN ADMINISTRATIVE CODE

90-6






History: Cr. Register, November, 1982, No. 323, eff. 12–1–82; r. and recr. Register, March, 1984, No. 339, eff. 4–1–84; r. and recr. Register, March, 1985, No. 351, eff. 4–1–85; r. and recr. Register, October, 1985, No. 358, eff. 11–1–85; r. and recr. Register, October, 1987, No. 382, eff. 11–1–87; r. and recr. Register, January, 1988, No. 385, eff. 2–1–88; r. and recr. Register, January, 1990, No. 409, eff. 2–1–90; r. and recr. Register, January, 1991, No. 421, eff. 2–1–91; r. and recr. Register, June, 1991, No. 426, eff. 7–1–91; r. and recr. Register, June, 1992, No. 438, eff. 7–1–92; r. and recr. Register, July, 1995, No. 475, eff. 8–1–95; r. and recr. Register, August, 1996, No. 488, eff. 9–1–96; r. and recr. Register, October, 1997, No. 502, eff. 12–1–97; r. and recr. Register, October, 1997, No. 502, eff. 12–1–97; r. and recr. Register, October, 1997, No. 500, eff. 12–1–97; r. (1), r. and recr. (2), Register October 2001 No. 550 eff. 4–1–02; CR 04–011: r. and recr. (2) Register September 2004 No 585, eff. 4–1–05; CR 05–102: r. and recr. Register June 2006 No. 606, eff. 7–1–06; CR 06–037: r. and recr. Register June 2007 No. 618, eff. 7–1–07; CR 07–015: r. and recr. Register September 2007 No. 621, eff. 6–1–08.

DEPARTMENT OF NATURAL RESOURCES

NR 10.31

NR 10.30 Black bear hunting zones. Black bear hunt-

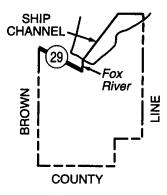


History: Cr. Register, July, 1987, No. 379, eff. 8–1–87; r. and recr. map, Register, December, 1993, No. 456, eff. 1–1–94; r. and recr. Register, August, 1996, No. 488, eff. 9–1–96; CR 06–037: r. and recr. Register June 2007 No. 618, eff. 7–1–07; CR 07–015: r. and recr. Register September 2007 No. 621, eff. 11–1–07.

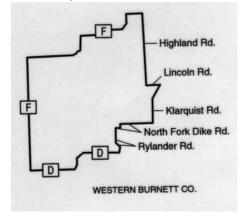
NR 10.31 Canada goose management zones. Canada goose management zones are established by the following maps:

(1) EXTERIOR ZONE. The exterior goose management zone is defined in s. NR 10.001 (9w) and includes the following sub-zones:

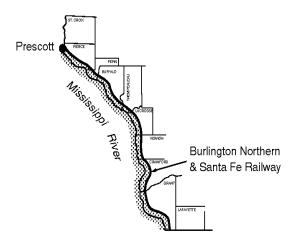
(a) Brown county subzone.



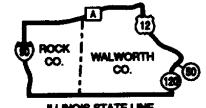
(b) Burnett county subzone.



(c) Mississippi river subzone.



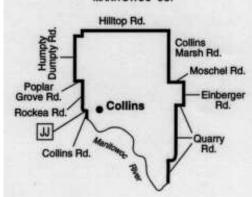
(e) Rock prairie zone.



ILLINOIS STATE LINE

(2) COLLINS ZONE.

MANITOWOC CO.

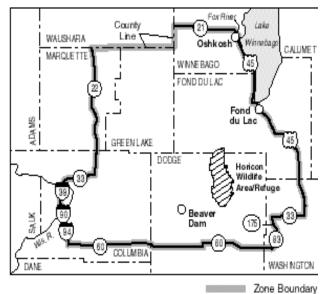


WISCONSIN ADMINISTRATIVE CODE

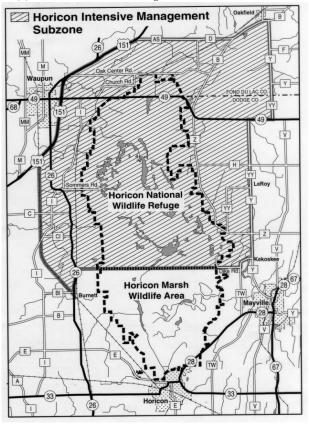
(3) HORICON ZONE. The Horicon goose management zone is defined in s. NR 10.001 (9w) and includes one subzone.

(a) Horicon zone boundaries.

HORICON ZONE



(b) Horicon Intensive Management subzone boundaries.



History: Cr. Register, July, 1988, No. 391, eff. 8–1–88; emerg. renum. (1) to (6) to be (1) (a), (b), (2), (3) (a), (3) (b) and (1) (c), cr. (1) (intro.), eff. 9–15–89; r. and recr. (7), Register, October, 1989, No. 406, eff. 11–1–89; renum. (1) to (10) to be (1) (a), (b), (2), (3) (a), (3) (b), (1) (c) and (d), (4), (1) (e) and (5), cr. (1) (intro.) and (3)

(intro.), Register, March, 1990, No. 411, eff. 4-1-90; r. and recr. (3) (a), Register, June, 1990, No. 414, eff. 7-1-90; cr. (11), Register, July, 1990, No. 415, eff. 8-1-90; am. (2) and (3) (a), Register, September, 1991, No. 429, eff. 10-1-91; r. and recr. (3), r. (4) and (5), Register, August, 1992, No. 440, eff. 9-1-92; r. and recr. (1)(b), (2) and (11), cr. (3) (b), Register, August, 1994, No. 464, eff. 9-1-94, except (11), eff. 1-1-95; r. and recr. (1), Register, August, 1996, No. 488, eff. 9-1-94, except (11), eff. 1-1-95; r. and recr. (1), Register, August, 1996, No. 488, eff. 9-1-94; except (11), eff. 3-1-00; r. (1), Register, September, 1999, No. 528, eff. 3-1-00; r. and recr. (3) (a), Register, September, 1990, No. 528, eff. 3-1-00; r. (1) (c), Register, December, 1990, No. 537, eff. 5-1-01; corrections in (1) (intro.) and (3) (intro.) made under s. 13.93 (2m) (b) 7., Stats., Register April 2005 No. 592; emerg. r. (11) eff. 8-31-06; CR 06-074; r. (11) Register December 2006 No. 612, eff. 1-1-07.

NR 10.32 Migratory game bird hunting zones.

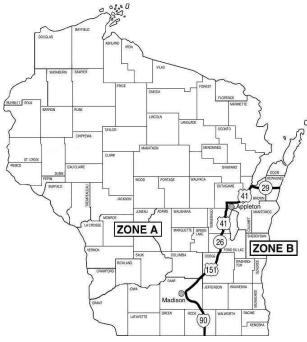


History: Emerg. cr. eff. 9–21–88; cr., Register, January, 1989, No. 397, eff. 2–1–89; r. and recr. May, 1996, No. 485, eff. 6–1–96; emerg. r. and recr. eff. 8–31–06; CR 06–074: r. and recr. Register December 2006 No. 612, eff. 1–1–07.

NR 10.33 Ruffed grouse management zones.

DEPARTMENT OF NATURAL RESOURCES

NR 10.37



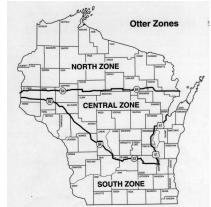
History: Cr. Register, October, 1990, No. 418, eff. 11–1–90; CR 06–012: r. and recr. Register December 2006 No. 612, eff. 2–1–07.

NR 10.34 Pheasant management zones. History: Cr. Register, October, 1990, No. 418, eff. 11–1–90; r. and recr. Register, February, 1993, No. 446, eff. 3–1–93; r. and recr. (1), Register, August, 1994, No. 464, eff. 1–1–95; r. and recr. (1), Register, October, 1997, No. 3–1–98; r. and recr. (1), Register, September, 2000, No. 537, eff. 5–1–01; CR 06–012: r. Register December 2006 No. 612, eff. 2–1–07.



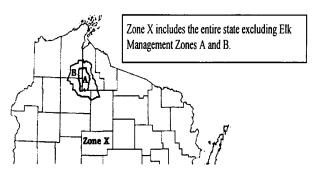
History: Cr. Register, May, 1991, No. 425, eff. 6–1–91; r. and recr. Register, October, 1997, No. 502, eff. 5–1–98.

NR 10.36 Otter zones.



History: Cr. Register, August, 1994, No. 464, eff. 1-1-95.

NR 10.37 Clam Lake elk management zone.



WISCONSIN ADMINISTRATIVE CODE

90-10

Clam Lake Elk Management Zone

History: CR 03-018: cr. Register November 2003 No. 575, eff. 1-1-04.

NR 10.40 Disabled hunters; special hunt authoriza-tions. (1) PURPOSE. Pursuant to s. 29.053 (3), Stats., the natural resources board establishes this section to provide additional recreational hunting opportunities to the citizens of Wisconsin and to establish procedures for conducting special hunts that will encourage greater hunting participation by persons with physical and visual disabilities.

(2) DEFINITION. "Special gun deer hunt" means a department authorized local firearm season for deer conducted outside the regular gun deer hunting seasons established under s. NR 10.01 (3) (e).

(3) SPECIAL GUN DEER HUNTS. (a) Application requirements. 1. All applications to conduct a special gun deer hunt shall be on department forms and be submitted to the designated department office for the county within which the hunt will be conducted by June 1.

2. All applications shall include:

a. The authorization of the host landowner to conduct a special gun deer hunt; and

b. A legal description of the lands on which the hunt is to be conducted.

3. The applicant shall provide a final list of the names, addresses and Class A or C permit numbers of all participating hunters and the names of their designated assistants to the department by September 1.

Note: Application forms may be obtained at department region and service center offices.

(b) *Participation limits*. No person may participate in more than one special gun deer hunt in the same calendar year and all participants must possess a valid gun deer license and either a valid Class A permit, valid Class B permit which authorizes hunting from a vehicle that is issued for more than one year, or valid Class C permit issued pursuant to s. 29.193 (2), Stats., that was issued on or after August 9, 1989.

(c) *Participant selection*. No person may be refused participation based on their age, race, religion, color, handicap, sex, physical condition, development disability, creed, sexual orientation or national origin.

(d) *Dates*. All special gun deer hunts shall be conducted during the 9 consecutive day period that begins on the first Saturday of October.

(e) *Hunter participation limits*. The department may not authorize a special gun deer hunt if the number of participating hunters is less than 3 or if the hunter density will exceed 2 per 40 acres of land described on the application.

(f) *Rule compliance.* Unless otherwise provided by the department, all disabled hunters and accompanying persons shall comply with all hunting rules and laws applicable to the regular gun deer season specified under s. NR 10.01 (3) (e). The bag limit is one deer per antlerless deer permit issued under s. NR 10.104, and per special permit issued under s. NR 10.01 (3) (ed) or (ez) or (et). Other hunters, hunting on the lands described on the application during the special gun deer hunt, shall comply with the blaze orange clothing requirements in s. 29.301 (2), Stats., except waterfowl hunters.

Note: Firearms are limited to those approved for use during the regular gun deer season in that county as specified under s. NR 10.01 (3) (e) and blaze orange clothing meeting the requirements of s. 29.301 (2), Stats., must be worn by all disabled hunters and accompanying persons. Participants must use their regular gun deer season license, backtag and carcass tag.

(g) Authorizations to assistant. The designated assistant of the special gun deer hunt participant may use a firearm while retrieving a deer shot by a participant.

(i) *Posting requirement.* The applicant shall post, at intervals not to exceed 100 yards, the boundary of all lands open to public hunting at least 7 days prior to the start of the hunt with a notice that indicates the dates on which the special gun deer hunt will be conducted on those lands and the dates and hours during which hunting by nonparticipants is prohibited. All such notices shall be removed by the applicant within 2 days of the close of the special gun deer hunt.

(j) *Reports*. If requested by the department, the applicant shall complete a special gun deer hunt report on forms supplied by the department.

(k) No fees. The landowner or applicant shall not charge any form of a fee to a person participating in a special gun deer hunt.

(4) SPECIAL TURKEY HUNTS FOR DISABLED HUNTERS. (a) Authorized state properties. Turkey hunts for disabled hunters possessing a Class A or Class C permit are permitted at the following state owned properties: Belmont Mound (Lafayette county), Natural Bridge (Sauk county), Nelson Dewey (Grant county), New Glarus Woods (Green county), Rocky Arbor (Juneau county) and Loew Lake unit – Kettle Moraine state forest (Washington county).

(b) Application requirements. 1. All applications shall be on department forms and shall be postmarked no later than December 10 or received by a department service center location on that day.

All applications shall include the applicant's Class A or C permit number.

Note: Department service center hours may vary by location.

(c) *Participant selection*. If the number of applications for permits exceeds the number of permits, successful applicants shall be determined by random selection.

(d) Assistant identification. All successful applicants shall provide the park supervisor or property manager the name and address of their designated assistants at least 1 week prior to hunting.

(e) *Dates.* All special turkey hunts shall be conducted during season dates established in s. NR 10.01 (2) (f) 3. Turkey hunting at Loew Lake unit (Kettle Moraine state forest) shall be conducted during dates established in s. NR 10.01 (2) (f) 1. and 2.

(f) *Regulation compliance*. All disabled hunters and their assistants shall comply with all hunting rules and laws applicable to the regular spring turkey season specified under s. NR 10.01 (2) (f) 1. unless otherwise exempted through written authorization by the department.

(g) Authorizations to assistants. The designated assistant of the special spring turkey hunt participant may use a firearm while retrieving a turkey shot by a participant.

(h) *Reports.* If requested by the department, the applicant shall complete a special spring turkey hunt report on forms supplied by the department.

(5) DISABLED TURKEY HUNTS ON PRIVATE LANDS. (a) Application requirements. 1. All applications to conduct a disabled turkey hunt on private land shall be on department forms and be submitted between September 10 to December 10 of the year prior to the hunt to the department office designated on the application form for the county within which the hunt shall be conducted. 90-11

DEPARTMENT OF NATURAL RESOURCES

2. An application shall include all of the following:

a. The written authorization of the host landowner to conduct a disabled turkey hunt; and

b. The turkey management zone and a legal description of the lands on which the hunt is to be conducted, including government lot or quarter-quarter section, section, township, range and county; and

c. A list of the names, addresses and Class A or C permit numbers of all participating hunters and the names of their designated assistants.

Note: Applications may be obtained from department regional offices and the department license section. The department license section address is 101 South Webster St., P.O. Box 7924, Madison, WI 53707.

(b) *Participation limits*. No person may hunt in more than one disabled turkey hunt in the same calendar year and all special hunt permit applicants shall possess a valid turkey hunting license and stamp and either a Class A or C permit as defined in s. 29.193, Stats., that was issued on or after August 9, 1989. Participants may hunt only on the land described in the application and only during the time period described in the application. A person who is on the list of participating hunters for a disabled turkey hunting drawing in that year.

(c) *Participation selection*. No person may be refused participation based on their age, race, religion, color, handicap, sex, physical condition, developmental disability, creed, sexual orientation or national origin.

(d) *Dates.* Each disabled turkey hunt shall be conducted during any one of the 5 day time periods listed in s. NR 10.01 (2) (f) 1. The dates of the disabled turkey hunt shall be listed on the application.

(e) *Hunter participation limits*. The department may not authorize disabled turkey hunts when the number of participating hunters will exceed 50 in any one wild turkey management zone or a total of 1,000 statewide in a calendar year. The department shall approve applications in the sequence in which they are received.

(f) *Rule compliance*. Unless otherwise provided by the department in a written condition of the application approval, all disabled hunters and designated assistants shall comply with all hunting rules and laws applicable to the regular spring turkey season specified under s. NR 10.01 (2) (f) 1.

(g) Authorizations to assistant. The designated assistants of a disabled turkey hunt participant shall possess a valid hunting license for hunting of any species and may use the participant's firearm in compliance with s. NR 10.09 (1) while retrieving a turkey shot by a participant hunter.

(h) *Other hunting prohibited.* No person other than the disabled turkey hunt participant may hunt on the lands described on the application during the disabled turkey hunt.

(i) *Reports.* If requested by the department, applicants shall complete a turkey hunt report on forms supplied by the department.

(k) *No fees.* The landowner or applicants shall not charge any form of a fee to a person participating in a disabled turkey hunt.

History: Cr. Register, July, 1990, No. 415, eff. 8–1–90; cr. (4), Register, June, 1991, No. 426, eff. 7–1–91; am. (3) (e), Register, May, 1993, No. 449, eff. 6–1–93; am. (3) (d), Register, August, 1996, No. 488, eff. 9–1–96; am. (4) (a) (d) and (e), Register, October, 1997, No. 502, eff. 1–1–98; cr. (5), Register, August, 1999, No. 524, eff. 9–1–99; am. (3) (f), Register, September, 2000, No. 536, eff. 10–1–00; correction in (3) (f) was made under s. 13.93 (2m) (b) 7., Stats., Register January 2002, No. 553, eff. 2–1–02; CR 05–017: am. (3) (b) and (f), r. (3) (h) Register October 2005 No. 598, eff. 11–1–05; CR 05–086: am. (3) (f) Register June 2006 No. 606, eff. 7–1–06.

NR 10.41 Wildlife disease management. (1) PUR-POSE. (a) Pursuant to s. 29.063 (1), Stats., the natural resources board establishes this section to provide guidelines for the department to manage chronic disease in wild cervids in this state.

(b) Provisions established for deer population management under s. NR 10.104 (4) to (10) do not apply to units incorporated in a CWD eradication zone or herd reduction zone under s. NR 10.28 (3). Units listed as herd reduction zones or CWD eradication zones shall be managed in accordance with the provisions outlined in this section on disease management.

(2) STATE PARKS AND OTHER CLOSED AREAS. State parks, refuges and closed areas identified in chs. NR 11, 15 and 45 may be opened to deer hunting to assist in the control of CWD.

(3) CWD ERADICATION ZONE. (a) *Establishment*. The department may establish CWD eradication zones around the location of known positive cases of CWD.

(b) *Overwinter goal.* Units or portions of units located within the boundaries of the CWD eradication zone established in s. NR 10.28 (3) will be managed at a goal of less than 5 deer per square mile of deer range which may be adjusted based on epidemiological research.

(c) *Zone boundaries*. CWD eradication zones shall be identified by readily identifiable features of the landscape such as roads and rivers. When road boundaries are used, the department shall give priority to use of numbered and lettered highways.

(d) *Population estimation*. The department shall annually calculate an estimate of the overwinter deer population for the CWD eradication zones with information obtained by surveys which may include registration data and aerial surveys.

(e) *Permits.* Pursuant to s. NR 12.06, Stats., the department may issue free deer hunting permits or tags to hunters or landowners, lessees, occupants or their duly authorized agents of a single parcel of land at least 5 acres in size, all within the CWD eradication zone, which authorizes the individual to hunt deer in the CWD eradication zone or a portion of the CWD eradication zone.

(4) HERD REDUCTION ZONE. (a) *Establishment*. The department may establish herd reduction zones around areas where CWD positive cervids have been identified.

(b) Overwinter goal. Units or portions of units located within the boundaries of the herd reduction zone established in s. NR 10.28 (3) will be managed at a goal of 10 deer per square mile of deer range.

(c) *Zone boundaries.* 1. Herd reduction zones shall be identified by readily identifiable features of the landscape such as roads and rivers. When road boundaries are used, the department shall give priority to use of numbered and lettered highways.

2. The department may combine units or portions of units within the herd reduction zone into broad areas that have the same season framework under s. NR 10.01 (3) (et) 1. to help simplify the deer hunts within the herd reduction zone.

(d) *Population estimation*. The department shall annually calculate an estimate of the overwinter deer population for each deer management unit or portions of unit located within a herd reduction zone with information obtained by surveys which may include registration data and aerial surveys.

History: CR 03–016: cr. Register August 2003 No. 572, eff. 9–1–03; CR 04–020: r. and recr. Register August 2004 No. 584, eff. 9–1–04; correction in (3) (e) made under s. 13.93 (2m) (b) 7., Stats., Register September 2004 No. 585.

NR 10.42 Official state duties. Nothing in this chapter shall prohibit or hinder the department and its employees, duly authorized agents, or contractors from performing their official duties relating to control of disease in deer and elk.

History: Emerg. cr. eff. 7–3–02; CR 03–016: cr. Register August 2003 No. 572, eff. 9–1–03.