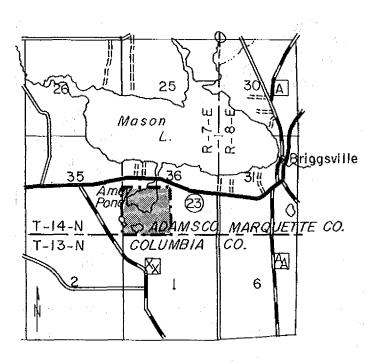
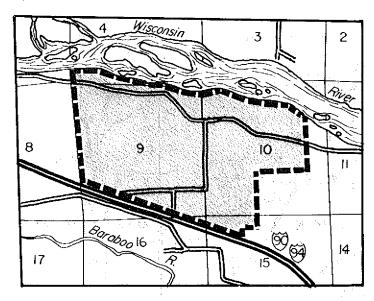
(1) Adams county, (a) $Amy\ pond$. Township 14 north, range 7 east, town of New Haven.



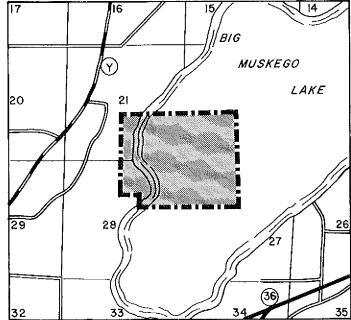
WISCONSIN ADMINISTRATIVE CODE

NR 15

(3) COLUMBIA COUNTY. (a) Pine Island. Township 12 north, range 8 east, town of Caledonia.



(4) WAUKESHA COUNTY. (a) Big Muskego Lake. Township 5 north, range 20 east, town of Muskego.



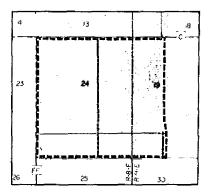
Register, August, 1986, No. 368

History: 1-2-56; (see note); r. and recr. Register, October 1982, No. 322, eff. 11-1-82; cr. (2), Register, September, 1985, No. 357, eff. 10-1-85; renum. (1) and (2) to be (3) and (4), cr. (1), Register, August, 1986, No. 368, eff. 9-1-86.

Note: For a complete history of NR 15.02 prior October, 1982 see the history to NR 15.02 as it appeared as released in the August, 1981 Register.

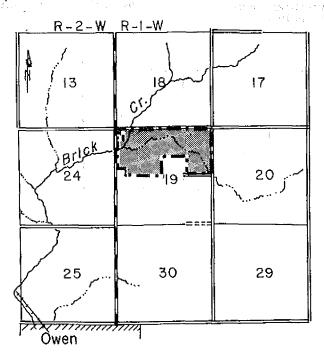
NR 15.021 No entry game refuge (Nov. 15 - Dec. 31). A game refuge is established in the following areas when posted with department signs and no person may hunt waterfowl at any time or enter such areas from November 15 through December 31.

(1) Waushara county. (a) Greenwood. Township 19 north, range 8 east, town of Hancock.

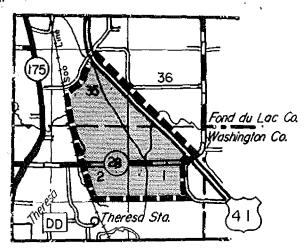


NR 15.022 No entry game refuge except gun deer. A game refuge is established in the following areas when posted with department signs and no person may hunt waterfowl at any time, or enter such areas for any reason from October 1 through November 30 except to hunt deer during the open season for hunting deer established in s. NR 10.01 (3) (e), trapping by permit in the area described in sub. (5), and except for the retrieval of legally killed or crippled game in posted retrieval zones.

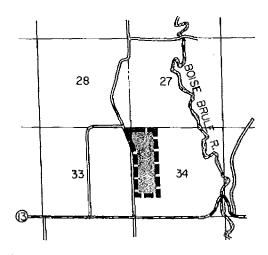
(1) CLARK COUNTY. (a) Sportsman's lake. Township 29 north, range 1 west, town of Hoard.



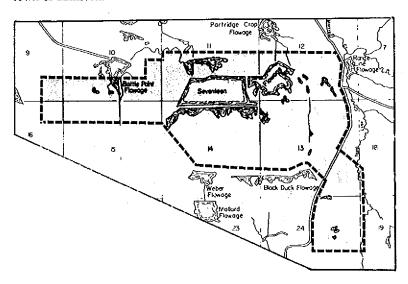
(2) Dodge county. (a) Theresa Marsh. Township 12 north, range 17 east, town of Theresa, and township 13 north, range 17 east, town of Lomira.



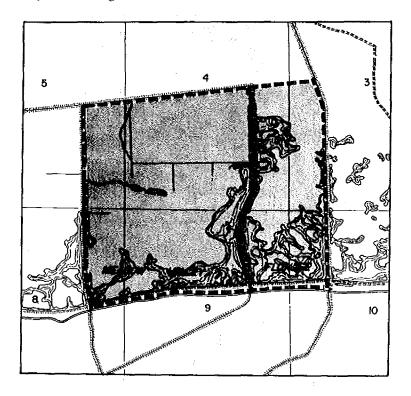
(3) Douglas county. (a) $Brule\ river.$ Township 49 north, range 10 west, town of Cloverland.



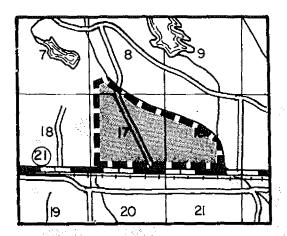
(4) Jackson county. (a) Dike 17. Township 21 north, range 2 west, town of Millston.



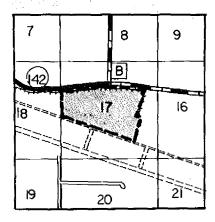
(5) Juneau county. (a) Meadow Valley. Township 20 north, range 2 east, town of Kingston.



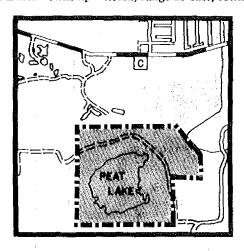
(b) Necedah. Township 18 north, range 3 east, town of Necedah.



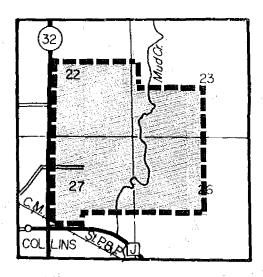
(6) Kenosha county, (a) Bong. Township 2 north, range 20 east, town of Brighton.



(b) Peat Lake. Township 1 north, range 20 east, town of Salem.

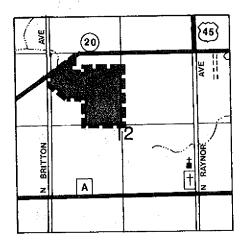


(7) Manitowoc county. (a) Collins Marsh. Township 19 north, range 21 east, town of Rockland.

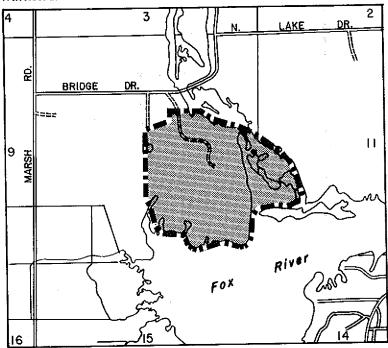


Register, August, 1986, No. 368

(8) RACINE COUNTY. (a) Dover. Township 3 north, range 20 east, town of Dover.

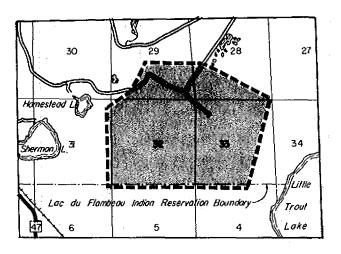


(b) Tichigan wildlife area. Township 4 north, range 19 east, town of Waterford.

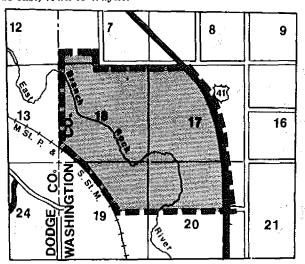


Register, August, 1986, No. 368

(9) VILAS COUNTY. (a) Powell Marsh. Township 42 north, range 5 east, town of Manitowish Waters.



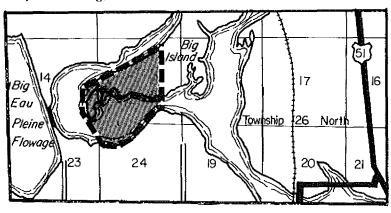
(10) WASHINGTON COUNTY. (a) Theresa Marsh. Township 12 north, range 18 east, town of Wayne.



History: Cr. (intro. par.), (1) renum. from NR 15.02 (49), Register, September, 1979, No. 285, eff. 10-1-79; r. and recr. Register, October, 1982, No. 322, eff. 11-1-82; am. (intro.), Register, August, 1984, No. 344, eff. 9-1-84; r. (8) and (11), Register, September, 1984, No. 345, eff. 10-1-84; cr. (7) (b), Register, September, 1985, No. 357, eff. 10-1-85; renum. (1) to (7) to be (2) to (8), cr. (1), Register, August, 1986, No. 368, eff. 9-1-86.

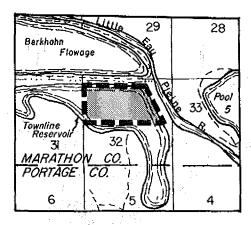
NR 15.023 No entry game refuge (Oct. 1 - Nov. 15). A game refuge is established in the following areas when posted with department signs. No person may hunt waterfowl at any time, or enter such areas for any reason from October 1 through November 15 except for the retrieval of legally killed or crippled game in posted retrieval zones.

(1) MARATHON COUNTY. (a) Beans Eddy. Township 26 north, range 6 east, town of Bergen.

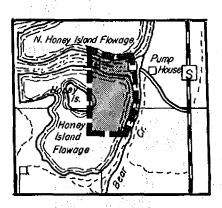


Register, August, 1986, No. 368

(b) Berkhahn Flowage. Township 26 north, range 6 east, town of Bergen.

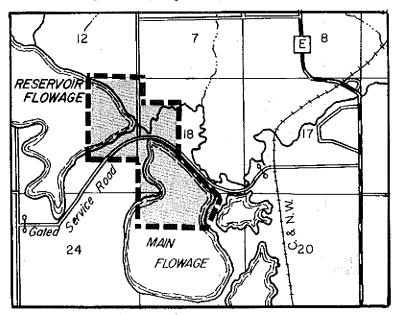


(c) Honey Island Flowage. Township 26 north, range 5 east, town of Green Valley.

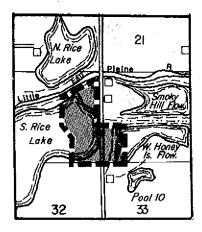


${180\text{-}2 \atop \text{NR 15}} \quad \text{WISCONSIN ADMINISTRATIVE CODE}$

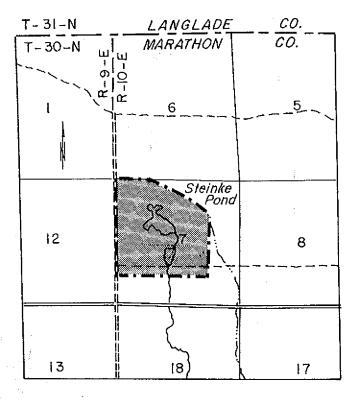
(d) $McMillan\ Marsh.$ Township 26 north, range 2 east, town of Spencer and township 26 north, range 3 east, town of McMillan.



(e) Mead. Township 26 north, range 5 east, town of Green Valley.



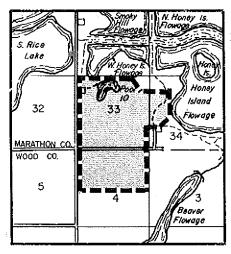
NR 15.023 (1) (f) $Steinke\ pond.$ Township 30 north, range 10 east, town of Harrison.



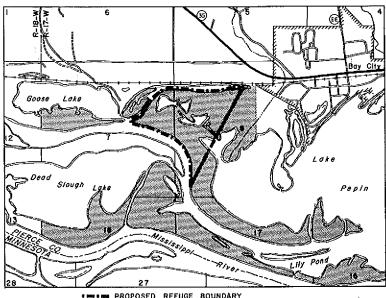
180-4 WISCONSIN ADMINISTRATIVE CODE

NR 15

(2) Marathon and Wood counties. (a) Mead. Township 25 north, range 5 east, town of Milladore and township 26 north, range 5 east, town of Green Valley.



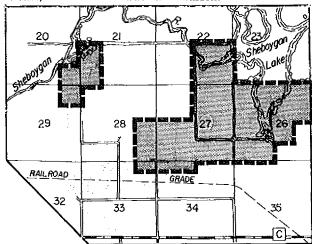
(3) PIERCE COUNTY. (a) $\it Mike\ Young.$ Township 24 north, range 17 west, town of Isabelle.



PROPOSED REFUGE BOUNDARY
STATE - OWNED

Register, August, 1986, No. 368

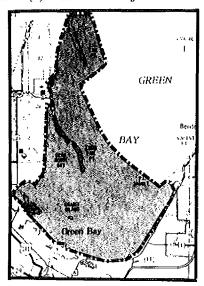
(4) Sheboygan county. (a) Sheboygan Marsh. Township 16 north, range 20 east, towns of Greenbush and Russell.



History: Cr. Register, September, 1984, No. 345, eff. 10-1-84; renum. (3) to be (4), cr. (3), Register, October, 1985, No. 358, eff. 3-1-86; cr. (1) (f), Register, August, 1986, No. 368, eff. 9-1-86.

NR 15.03 No entry wildlife refuge, rookeries and special areas. A wildlife refuge is established in the following areas when posted with department signs and no person may enter upon such area for any reason from April 1 through September 15.

(1) Brown county. (a) Lower Green Bay.



Register, August, 1986, No. 368

180-6 WISCONSIN ADMINISTRATIVE CODE

(2) Buffalo county. (a) Whitman Dam. Township 20 north, range 12 west, town of Milton.

