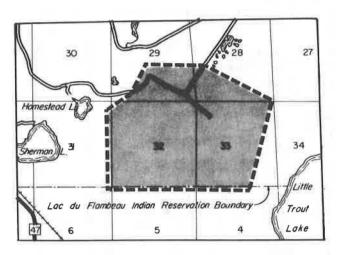
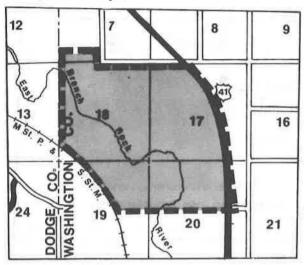
$(9)~{\tt Vilas}~{\tt county.}~(a)~{\it Powell~Marsh.}$ Township 42 north, range 5 east, town of Manitowish Waters.



NR 15

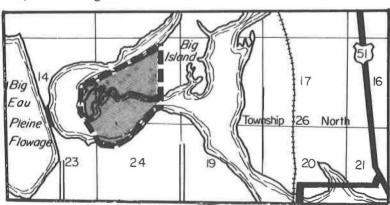
(10) WASHINGTON COUNTY. (a) Theresa Marsh. Township 12 north, range 18 east, town of Wayne.



History: Cr. (intro. par.), (1) renum. from NR 15.02 (49), Register, September, 1979, No. 285, eff. 10-1-79; r. and recr. Register, October, 1982, No. 322, eff. 11-1-82; am. (intro.), Register, August, 1984, No. 344, eff. 9-1-84; r. (8) and (11), Register, September, 1984, No. 345, eff. 10-1-84; cr. (7) (b), Register, September, 1985, No. 357, eff. 10-1-85; renum. (1) to (7) to be (2) to (8), cr. (1), Register, August, 1986, No. 368, eff. 9-1-86.

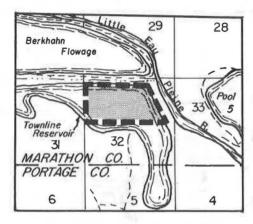
NR 15.023 No entry game refuge (Oct. 1 - Nov. 15). A game refuge is established in the following areas when posted with department signs. No person may hunt waterfowl at any time, or enter such areas for any reason from October 1 through November 15 except for the retrieval of legally killed or crippled game in posted retrieval zones.

(1) MARATHON COUNTY. (a) Beans Eddy. Township 26 north, range 6 east, town of Bergen.

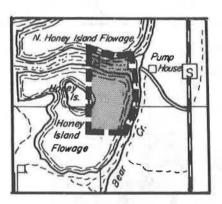


NR 15

(b) $Berkhahn\ Flowage$. Township 26 north, range 6 east, town of Bergen.

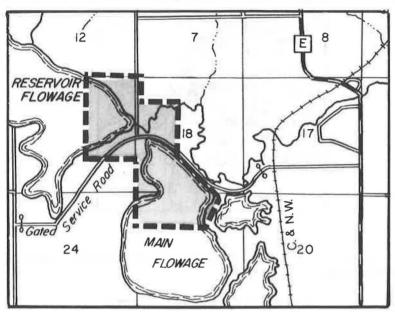


(c) Honey Island Flowage. Township 26 north, range 5 east, town of Green Valley.



180-2 WISCONSIN ADMINISTRATIVE CODE $_{\mathrm{NR}\ 15}$

(d) McMillan Marsh. Township 26 north, range 2 east, town of Spencer and township 26 north, range 3 east, town of McMillan.



(e) Mead. Township 26 north, range 5 east, town of Green Valley.

